#### **EXHIBIT A** (RESOLUTION APPROVING SERVICE PLAN)

DATE FILED: April 15, 2020 2:48 PM FILING ID: 48A90EA365A59 CASE NUMBER: 2020CV30270

#### TOWN OF JOHNSTOWN, COLORADO RESOLUTION NO. 2019-32

#### **RESOLUTION APPROVING THE CONSOLIDATED SERVICE PLAN FOR VISTA COMMONS METROPOLITAN DISTRICT NOS. 1-4**

WHEREAS, pursuant to Section 32-1-204.5, C.R.S., a Consolidated Service Plan for Vista Commons Metropolitan District Nos. 1-4, a copy of which is attached hereto and incorporated herein by reference as <u>Exhibit A</u>, was submitted to the Town Council of the Town of Johnstown (the "Town Council") for approval; and

WHEREAS, Vista Ag Properties, LLC, a Nebraska limited liability company, the owner of the property within the proposed boundaries of the Vista Commons Metropolitan District Nos. 1-4, has requested approval of the Consolidated Service Plan for Vista Commons Metropolitan District Nos. 1-4; and

WHEREAS, pursuant to the provisions of Title 32, Article 1, Part 2, C.R.S. as amended, the Town Council, following due notice, held a public hearing on the proposed Consolidated Service Plan for Vista Commons Metropolitan District Nos. 1-4, on December 16, 2019; and

WHEREAS, the Town Council considered the Service Plan and all other testimony and evidence presented at the hearing; and

WHEREAS, based upon the testimony and evidence presented at the hearing, Town Council finds that the Consolidated Service Plan for Vista Commons Metropolitan District Nos. 1-4 should be approved, subject to the conditions set forth below, in accordance with Section 32-1-204.5(1)(c), C.R.S.

# NOW, THEREFORE, BE IT RESOLVED BY THE TOWN COUNCIL OF THE TOWN OF JOHNSTOWN, COLORADO, THAT:

1. <u>Satisfaction of Statutory Requirements as to Filing and Notice</u>. The Town Council, as the governing body of the Town of Johnstown, Colorado, does hereby determine, based on representations by and on behalf of the proponents of the Vista Commons Metropolitan District Nos. 1-4 (collectively, the "Districts"), including Vista Ag Properties, LLC, a Nebraska limited liability company, the owner of the property (the "Owner"), and Pratt Development Co LLC, a Colorado limited liability company, the developer of the property (the "Developer"), that all of the requirements of Title 32, Article 1, Part 2, C.R.S., as amended, relating to the filing of the proposed Consolidated Service Plan for the Districts (the "Service Plan") have been fulfilled and that notice of the hearing was given.

2. <u>Jurisdiction</u>. Based on representations by and on behalf of the proponents of the Districts, including the Owner and the Developer, the Town Council has jurisdiction over the subject matter of the proposed Service Plan pursuant to Title 32, Article 1, Part 2, C.R.S., as amended.

1

3. <u>*Findings.*</u> Pursuant to Section 32-1-204.5, C.R.S., Section 32-1-202(2), C.R.S., and Section 32-1-203(2), C.R.S., the Town Council does hereby find and determine, based on the Service Plan, the representations by and on behalf of the proponents of the Districts, including the Owner and the Developer, and other evidence presented at the public hearing, that:

- (a) There is sufficient existing and projected need for organized service in the area to be serviced by the Districts;
- (b) The existing service in the area to be served by the Districts is inadequate for present and projected needs;
- (c) The Districts are capable of providing economical and sufficient service to the area within their proposed boundaries;
- (d) The area to be included in the Districts has, or will have, the financial ability to discharge the proposed indebtedness on a reasonable basis;
- (e) Adequate service is not, and will not be, available to the area through the Town or County or other existing municipal or quasi-municipal corporations, including existing special districts, within a reasonable time and on a comparable basis;
- (f) The facility and service standards of the Districts are compatible with the facility and service standards of the Town;
- (g) The proposal is in substantial compliance the Johnstown Area Comprehensive Plan;
- (h) The proposal is in compliance with any duly adopted Town, regional or state long-range water quality management plan for the area;
- (i) The creation of the Districts is in the best interests of the area proposed to be served;
- (j) The creation of the Districts is in the best interests of the residents and future residents of the area proposed to be served; and
- (k) The proposal will not foster urban development that is remote or incapable of being integrated with existing urban areas, and will not place a burden on the Town or adjacent jurisdictions to provide urban services to residents of the Districts.

4. <u>Service Plan Approved; Conditions and Limitations</u>. The Town Council hereby approves the Consolidated Service Plan for Vista Commons Metropolitan District Nos. 1-4, attached as <u>Exhibit A</u>, as may be amended, if at all, as set forth below. This approval is given specifically subject to the following conditions and limitations pursuant to Section 32-1-204.5(1)(c), C.R.S.:

2

- (a) The Town's approval of the Service Plan shall not relieve the Owner, the Developer or any other owner of property in the Districts of: (i) any requirement under the annexation agreement pertaining to the property within the Districts' boundaries or any other such binding agreement(s); and (ii) the requirement to provide financial guarantees for construction of, and dedicate to the Town, all required public improvements.
- (b) Once the Districts have been duly organized, any material modification of the Service Plan shall require an amendment to the Service Plan, which must be approved by Town Council.
- (c) At its first meeting after the effective date of this Resolution and in no event later than sixty (60) days after the formation election of the Districts, the Board of Directors of each of the Districts shall execute the Intergovernmental Agreement with the Town ("IGA") and the Districts' Indemnity Letter in the forms set forth as exhibits to the Service Plan presented to the Town Council at its December 16, 2019 hearing, or in forms otherwise acceptable to the Town Attorney, and shall deliver the fully executed originals of the IGA and Indemnity Letter to the Town.
- (d) The conditions set forth in this Resolution are not intended and shall not be construed to enlarge, diminish or otherwise affect any of the requirements, limitations or other provisions of the Service Plan or the IGA.
- (e) The Service Plan, attached as <u>Exhibit A</u>, shall be amended, if at all, pursuant to direction of Town Council at the December 16, 2019 hearing. If so directed, the Town Attorney shall modify the Service Plan and provide the finalized version of the Service Plan to the Town Clerk for filing with the records of the Town and to the owners of the property within the proposed boundaries of the Districts for, among other purposes, filing with the Weld County District Court.

5. <u>Execution of Town IGA</u>. The IGA referred to in Section 4(c) above is hereby approved in essentially the same form as the copy of such IGA set forth as <u>Exhibit D</u> to the Service Plan, which was presented to the Town Council at its December 16, 2019 hearing. The Mayor and Town Clerk are hereby authorized to execute the IGA on behalf of the Town provided the same has first been executed by the Districts.

6. <u>Filing of Resolution</u>. A certified copy of this Resolution, with the attached Service Plan, as may be amended, shall be filed in the records of the Town and submitted to the owners of the property within the proposed boundaries of the Vista Commons Metropolitan District Nos. 1-4 for the purpose of filing in the Weld County District Gourt.

PASSED, SIGNED, APPROVED, AND ADOPTED this 2 day of 2019.

ATTEST:

TOWN OF JOHNSTOWN, COLORADO

By: Gary Lebsack, Mayor

#### EXHIBIT A TO RESOLUTION APPROVING THE CONSOLIDATED SERVICE PLAN FOR VISTA COMMONS METROPOLITAN DISTRICT NOS. 1-4

Consolidated Service Plan for Vista Commons Metropolitan District Nos. 1-4

#### CONSOLIDATED SERVICE PLAN FOR

#### VISTA COMMONS METROPOLITAN DISTRICT NOS. 1-4

#### TOWN OF JOHNSTOWN, COLORADO

Prepared

by

SPENCER FANE, LLP 1700 Lincoln Street, Suite 2000 Denver, Colorado 80203

Revised and resubmitted: August 23, 2019

Revised and Resubmitted: October 4, 2019

Approved: \_\_\_\_\_, 20\_\_\_

## TABLE OF CONTENTS

I.	INT	RODUC	TION	.1
	A.	Intent	and Purpose	1
	B.	Need	for the Districts	1
	C.	Town	's Objective	1
II.	DEF	INITIO	NS	.2
III.	BOU	J <b>NDAR</b> I	ES	.5
IV.			D LAND USE/POPULATION PROJECTIONS/ASSESSED	.6
V.			ION OF PROPOSED POWERS, IMPROVEMENTS AND	.6
	A.	Powe	rs of the Districts and Service Plan Amendment	.6
		1.	Operations and Maintenance Limitation	.6
		2.	Trails and Amenities	.6
		3.	Fire Protection, Ambulance and Emergency Services Limitation	7
		4.	Television Relay and Translation Limitation	7
		5.	Telecommunication Facilities	7
		6.	Construction Standards Limitation	7
		7.	Zoning and Land Use Requirements; Sales and Use Tax	7
		8.	Growth Limitations	7
		9.	Conveyance	7
		10.	Privately Placed Debt Limitation	8
		11.	Inclusion Limitation	8
		12.	Overlap Limitation	8
		13.	Debt Limitation	8
		14.	Maximum Debt Authorization	9

	15.	Recurring Fee Limitation	9
	16.	Monies from Other Governmental Sources	9
	17.	Consolidation Limitation	9
	18.	Public Improvement Fee Limitation	9
	19.	Bankruptcy Limitation	9
	20.	Water Rights/Resources Limitation	.10
	21.	Eminent Domain Limitation	.10
	22.	Covenant Enforcement and Design Review Services	.10
	23.	Special Improvement Districts	.10
	24.	Reimbursement Agreement with Adjacent Landowners	.10
	25.	Land Purchase Limitation	.11
	26.	Developer Reimbursement of Public Improvement Related Costs	.11
	27.	Developer Reimbursement of Administration, Operations and Maintenance Related Costs	.11
	28.	Board Meetings and Website Limitations	.12
	29.	Financial Review	.12
B.	Servic	e Plan Amendment Requirement	.12
C.	Capita	l Plan	.12
D.	Multip	ble District Structure	.13
FINA	NCIAL	PLAN	.13
A.	Gener	al	.13
B.		num Voted Interest Rate, Maximum Underwriting Discount, Maximum st Rate on Developer Debt	14
C.	Mill L	evies	.14
D.	Mill L	evy Imposition Term	.15
E.	Debt I	nstrument Disclosure Requirement	.15

VI.

	F.	Publicly-Marketed Debt	16
	G.	Security for Debt	16
	H.	District Operating Costs	16
VII.	ANNU	JAL REPORT	16
	A.	General	16
	B.	Reporting of Significant Events	17
	C.	Summary of Financial Information	18
VIII.	DISS	OLUTION	18
IX.	INTE	RGOVERNMENTAL AGREEMENTS	18
X.	NON-	COMPLIANCE WITH SERVICE PLAN	19
X. XI.		COMPLIANCE WITH SERVICE PLAN	
			19
	MISC	ELLANEOUS	<b>19</b> 19
	MISC A.	ELLANEOUS	<b>19</b> 19 19
	MISC A. B.	ELLANEOUS Headings Town Consent	<b>19</b> 19 19 19

## LIST OF EXHIBITS

EXHIBIT A	Legal Descriptions
EXHIBIT B	Johnstown Vicinity Map
EXHIBIT C-1	District Boundary Map
EXHIBIT C-2	Proofs of Ownership and Consents of Owners
EXHIBIT D	Intergovernmental Agreement between the Districts and Johnstown
EXHIBIT E	Capital Plan
EXHIBIT F	Financial Plan
EXHIBIT G	Form of District Disclosure Notice
EXHIBIT H	Indemnification Letters

#### I. <u>INTRODUCTION</u>

#### A. <u>Intent and Purpose.</u>

The Town intends that this Service Plan grant authority to the Districts to provide for the planning, design, acquisition, construction, installation and financing of Public Improvements for the use and benefit of all anticipated inhabitants and taxpayers of the Districts. The Town and the Districts acknowledge that the Districts are independent units of local government, separate and distinct from the Town, and, except as may otherwise be provided for by State or local law, this Service Plan or an intergovernmental agreement with the Town, the Districts' activities are subject to review by the Town only insofar as the activities may deviate in a material manner from the requirements of the Service Plan.

#### B. <u>Need for the Districts.</u>

There are currently no other governmental entities, including the Town, located in the immediate vicinity of the Districts that consider it desirable, feasible or practical to undertake the planning, design, acquisition, construction, installation and financing of the Public Improvements or the ownership, operation and maintenance of the Public Improvements that are not accepted for ownership, operation and maintenance by the Town or another entity. Formation of the Districts is therefore necessary in order for the Public Improvements to be provided in the most economic manner possible.

#### C. <u>Town's Objective.</u>

The Town's objective in approving the Service Plan is to authorize the Districts to provide for the planning, design, acquisition, construction, installation and financing of the Public Improvements from the proceeds of Debt that may be issued by the Districts and to provide for the ownership, operation and maintenance of any Public Improvement not otherwise accepted for ownership, operation or maintenance by the Town or another entity. Debt is expected to be repaid by an ad valorem property tax no higher than the Maximum Debt Mill Levy and other legally available revenues of the Districts. Debt issued within these parameters and, as further described in the Financial Plan, is intended to insulate property owners from excessive tax and financial burdens and result in a timely and reasonable repayment. Public Improvements costs that cannot be funded within these parameters are not costs to be paid by the Districts.

The Town intends to authorize the Districts to have the ability to plan, design, acquire, construct, install and finance the initial Public Improvements necessary to develop the Project and seeks the timely payment of Debt related to those initial Public Improvements so that the financial burden on End Users is minimized. The Districts shall be required to obtain authorization of the Town, in the form of an intergovernmental agreement, prior to issuing Debt for redevelopment of an existing Public Improvement.

Unless otherwise agreed in an intergovernmental agreement, the Town requires that all property classified as "residential" shall be located solely within the boundaries of a Residential District and that all property classified as "commercial" shall be located solely within the boundaries of a Commercial District. For purposes of this distinction, "commercial property" shall mean all property other than "residential real property" as that term is defined in Article X, Section 3(1)(b) of the Colorado Constitution. The distinction facilitates two goals: (1) to have similarly situated properties governed by common interests, and (2) to apply a lower maximum tax burden on residential owners. The foregoing shall not prohibit the Residential and Commercial Districts from sharing the costs of Public Improvements in compliance with the provisions of this Service Plan and applicable law.

The Town intends that the Districts dissolve upon payment or defeasance of all Debt incurred or upon a court determination that adequate provision has been made for the payment of all Debt and for continuation of any operations.

#### II. <u>DEFINITIONS</u>

In this Service Plan, the following terms shall have the meanings indicated below, unless the context hereof clearly requires otherwise:

<u>Approved Development Plan</u>: means a subdivision improvement development agreement, preliminary or final plat or other process established by the Town for identifying, among other matters, the Public Improvements necessary for facilitating development of property within a part or all of the Service Area as approved by the Town pursuant to the Town Code, as amended from time to time.

Board: means the board of directors of each District.

<u>Bond, Bonds or Debt</u>: means bonds, notes, contracts, reimbursement agreements or other multiple fiscal year financial obligations issued by the Districts or other obligations for the payment of which a District has promised to impose an ad valorem property tax mill levy and/or impose and collect Development Fees.

<u>Bond Counsel Opinion</u>: means the opinion, to be provided by an attorney licensed in Colorado and published in the then current publication of the Bond Buyer Directory of Municipal Bond Attorneys, providing that the Debt that is the subject of the opinion was issued in accordance with the provisions of the Service Plan.

<u>Capital Plan</u>: means the Capital Plan described in Section V.C. which includes: (a) a list of the Public Improvements that may be developed by the District; (b) an engineer's estimate of the cost of the Public Improvements; and (c) a pro forma capital expenditure plan correlating expenditures with development.

<u>Commercial District</u>: means any one or all of Vista Commons Metropolitan District Nos. 3 and 4, which shall contain solely commercial property within their boundaries.

Coordinating District: means Vista Commons Metropolitan District No. 1.

<u>Cost Verification Report</u>: means a report provided by an engineer or accountant as required pursuant to Section V.A.26.

<u>Covenant Enforcement and Design Review Services</u>: means those covenant enforcement and design review services authorized in the Special District Act.

Debt: See Bond, Bonds or Debt.

<u>Developer</u>: means the owner or owners of the property within the Service Area, any affiliates of such owner or owners and their successors and assigns other than End Users.

<u>Developer Debt</u>: means bonds, notes, contracts, reimbursement agreements or other multiple fiscal year financial obligations issued by the Districts to the Developer within the Districts for reimbursement of sums advanced or paid for funding of Public Improvements and/or operation and maintenances expenses. Developer Debt shall be subordinate to other Debt of the Districts.

<u>Developer Debt Mill Levy Limitation Term</u>: means the Developer Debt Mill Levy Imposition Term set forth in Section VI.D.1.

<u>Development Fee</u>: means a one-time development or system development fee that may be imposed by the Districts on a per-unit (*residential*) or per square-foot (*non-residential*) basis at or prior to the issuance of a building permit for the unit or structure to assist with the planning and development of the Public Improvements.

District: means any one of the Districts.

<u>Districts</u>: means Vista Commons Metropolitan District No. 1, Vista Commons Metropolitan District No. 2, Vista Commons Metropolitan District No. 3, and Vista Commons Metropolitan District No. 4, collectively.

<u>End User</u>: means any owner or occupant of any taxable residential real property or commercial property within the Districts after such property has been vertically developed. By way of illustration, a resident homeowner, renter, commercial property owner or commercial tenant is an End User. The Developer and any business entity that constructs homes or commercial structures is not an End User.

<u>External Financial Advisor</u>: means a consultant approved by the Town that: (i) advises Colorado governmental entities on matters relating to the issuance of securities by Colorado governmental entities, including matters such as the pricing, sales and marketing of such securities and the procuring of bond ratings, credit enhancement and insurance in respect of such securities; (ii) shall be an underwriter, investment banker or individual listed as a public finance advisor in the Bond Buyer's Municipal Market Place; and (iii) is not an officer or employee of the Developer or the Districts.

External Financial Advisor Certification: means the certification required to be provided pursuant to Section V.A.10. below.

<u>Financial Plan</u>: means the Financial Plan described in Section VI, which describes (i) how the Public Improvements are to be financed; (ii) how Debt may be incurred; and (iii) the estimated operating revenue derived from property taxes.

<u>Gallagher Adjustment</u>: means, if, on or after January 1, 2019, there are changes in the method of calculating assessed valuation or any constitutionally mandated tax credit, cut

or abatement, the Maximum Debt Mill Levy and Operations and Maintenance Mill Levy may be increased or decreased to reflect such changes, such increases and decreases to be determined by the Board in good faith (such determination to be binding and final) so that to the extent possible, the actual tax revenues generated by the applicable mill levy, as adjusted for changes occurring after January 1, 2019, are neither diminished nor enhanced as a result of such changes. For purposes of the foregoing, a change in the ratio of actual valuation shall be deemed to be a change in the method of calculating assessed valuation.

<u>District Boundaries</u>: means the boundaries of the area described in the District Boundary Map.

<u>District Boundary Map</u>: means the map attached hereto as **Exhibit C-1**, describing the District's boundaries.

<u>Maximum Debt Authorization</u>: means the total Debt the Districts are permitted to incur as set forth in Section V.A.14. below.

<u>Maximum Commercial Debt Mill Levy</u>: means the maximum mill levy a District is permitted to impose upon taxable property other than "residential real property" as that term is defined in Article X, Section 3(1)(b) of the Colorado Constitution for payment of Debt as set forth in Section VI.C. below.

<u>Maximum Debt Mill Levy</u>: means the maximum mill levy the Districts are permitted to impose for payment of Debt as set forth in Section VI.C below, and includes, as appropriate, the Maximum Commercial Debt Mill Levy and the Maximum Residential Debt Mill Levy.

<u>Maximum Debt Mill Levy Imposition Term</u>: means the maximum term for imposition of a mill levy as set forth in Section VI.D. below.

<u>Maximum Residential Debt Mill Levy</u>: means the maximum mill levy a District is permitted to impose upon taxable "residential real property" as that term is defined in Article X, Section 3(1)(b) of the Colorado Constitution for payment of Debt as set forth in Section VI.C. below.

<u>Operations and Maintenance Mill Levy</u>: means the mill levy the Districts are permitted to impose for payment of administrative, operations and maintenance expenses as set forth in Section VI.C. below.

<u>Privately Placed Debt</u>: means Debt that is issued by the placement of the Debt directly with the Debt purchaser and without the use of an underwriter as a purchaser and reseller of the Debt, and includes, but is not limited to, Developer Debt and bank loans.

<u>Project</u>: means the development or property commonly referred to as Vista Commons.

<u>Public Improvements</u>: means a part or all of the improvements authorized to be planned, designed, acquired, constructed, installed and financed as listed on the Capital Plan, attached as **Exhibit E**, and generally described in the Special District Act, or as set forth

in an Approved Development Plan or intergovernmental agreement with the Town, to serve the anticipated inhabitants and taxpayers of the Service Area, except as specifically limited in Section V below and as approved by the Board from time to time.

<u>Publicly Marketed Debt</u>: means Debt that is offered for sale to the public by the Districts with the use of an underwriter as a purchaser and reseller of the Debt.

<u>Recurring Fee(s)</u>: means any recurring fee, rate, toll, penalty or charge imposed by the Districts for administrative, operations and maintenance costs and for services, programs or facilities provided by the Districts as limited by the provisions of Section V.A.15. below, but in no event to be used for payment of Debt.

<u>Refunding Bonds or Refunding Debt</u>: means Debt issued for purposes of refunding any Bond or Debt.

Residential District: means Vista Commons Metropolitan District No. 2.

<u>Service Area</u>: means the property within the District Boundaries and any property that may be subsequently included in accordance with the Special District Act and this Service Plan.

Service Plan: means this service plan for the Districts approved by Town Council.

<u>Service Plan Amendment</u>: means an amendment to the Service Plan approved by Town Council in accordance with the Town's ordinance and the applicable state law.

<u>Special District Act</u>: means Section 32-1-101, <u>et seq</u>., of the Colorado Revised Statutes, as amended from time to time.

State: means the State of Colorado.

<u>Taxable Property</u>: means real or personal property within the Service Area subject to ad valorem property taxes imposed by the Districts.

Town: means the Town of Johnstown, Colorado.

Town Code: means the Town Code of the Town of Johnstown, Colorado.

Town Council: means the Town Council of the Town of Johnstown, Colorado.

#### III. <u>BOUNDARIES</u>

The area of the District Boundaries includes approximately One Hundred Forty Five and 30/100 (145.30) acres more or less. Legal descriptions of the District Boundaries are attached hereto as **Exhibit A**. A vicinity map is attached hereto as **Exhibit B**. A map of the District Boundaries is attached hereto as **Exhibit C-1**. Proofs of Ownership and consents of the owners to organization of the Districts for all properties within the District Boundaries are attached hereto as **Exhibit C-2**. The Districts' boundaries may change from time to time as the Districts undergo

inclusions and exclusions pursuant to the Special District Act, subject to the limitations set forth in Section V below and as authorized by the Town.

#### IV. <u>PROPOSED LAND USE/POPULATION PROJECTIONS/ASSESSED</u> <u>VALUATION</u>

The Service Area consists of approximately One Hundred Forty Five and 30/100 (145.30) acres of residential and commercial land. The current assessed valuation of the Service Area is \$0.00 for purposes of this Service Plan and, at build out, is expected to be sufficient to reasonably discharge the Debt under the Financial Plan. The population of the Districts at build-out is estimated to be approximately one thousand seventy-five (1,075) people (based upon approximately 2.5 persons per residential unit (for 430 units).

The Town's approval of this Service Plan does not imply approval of the development of a specific area within the Districts, nor does it imply approval of the number of residential units or the commercial area that may be identified in this Service Plan.

#### V. <u>DESCRIPTION OF PROPOSED POWERS, IMPROVEMENTS AND SERVICES</u>

#### A. <u>Powers of the Districts and Service Plan Amendment.</u>

The Districts shall have the power and authority to provide the Public Improvements and operation and maintenance services within and without the boundaries of the Districts as such power and authority is described in the Special District Act and in other applicable statutes, common law and the Constitution, subject to the limitations set forth herein.

1. <u>Operations and Maintenance Limitation</u>. The purpose of the Districts is to provide for the planning, design, acquisition, construction, installation and financing of the Public Improvements for the use and benefit of all anticipated inhabitants and taxpayers of the Districts. The Districts shall only operate and maintain those Public Improvements that are not accepted for ownership, operation and maintenance by the Town or other appropriate entity in a manner consistent with the Approved Development Plan and other rules and regulations of the Town and the Town Code.

2. <u>Trails and Amenities</u>. The Districts may own, operate and maintain trails and related amenities within the Districts. All parks and trails shall be open to the general public, including Town residents who do not reside in the Districts, free of charge. Any fee imposed by the Districts for access to recreation improvements owned by the Districts, other than parks and trails, shall not result in Town residents who reside outside the Districts paying a user fee that is greater than, or otherwise disproportionate to, amounts paid by residents of the Districts' residents. The Districts shall be entitled to impose a reasonable administrative fee to cover additional expenses associated with use of District recreational improvements, other than parks and trails, by Town residents who do not reside in the Districts to ensure that such use is not subsidized by the Districts' residents. 3. <u>Fire Protection, Ambulance and Emergency Services Limitation</u>. The Districts shall not be authorized to plan for, design, acquire, construct, install, relocate, redevelop, finance, operate or maintain fire protection facilities or services, unless such facilities and services are provided pursuant to an intergovernmental agreement with the Town. The authority to plan for, design, acquire, construct, install, relocate, redevelop or finance fire hydrants and related improvements installed as part of the water system shall not be limited by this provision. The Districts shall not be authorized to provide for ambulance or emergency medical services unless the provision of such service is approved by the Town in an intergovernmental agreement.

4. <u>Television Relay and Translation Limitation</u>. The Districts shall not be authorized to plan for, design, acquire, construct, install, relocate, redevelop, finance, operate or maintain television relay and translation facilities and services, other than for the installation of conduit as a part of a street construction project, unless such facilities and services are provided pursuant to an intergovernmental agreement with the Town.

5. <u>Telecommunication Facilities</u>. The Districts agree that no telecommunication facilities owned, operated or otherwise allowed by the Districts shall affect the ability of the Town to expand its public safety telecommunication facilities or impair the Town's existing telecommunication facilities.

6. <u>Construction Standards Limitation</u>. The Districts shall ensure that the Public Improvements are designed and constructed in accordance with the standards and specifications of the Town and of other governmental entities having proper jurisdiction. The Districts shall obtain the Town's approval of civil engineering plans and applicable permits for construction and installation of Public Improvements prior to performing such work.

7. <u>Zoning and Land Use Requirements; Sales and Use Tax</u>. The Districts shall be subject to all of the Town's zoning, subdivision, building code and other land use requirements. The Districts shall not exercise any exemption from Town sales or use tax, whether directly or indirectly.

8. <u>Growth Limitations</u>. The Districts acknowledge that the Town shall not be limited in implementing Town Council or voter approved growth limitations, even though such actions may reduce or delay development within the Districts and the realization of revenue to the Districts.

9. <u>Conveyance</u>. The Districts agree to convey to the Town, at no expense to the Town and upon written notification from the Town, any real property owned by the Districts that is necessary, in the Town's sole discretion, for any Town capital improvement projects for transportation, utilities or drainage. The Districts shall, at no expense to the Town and upon written notification from the Town, transfer to the Town all rights-of-way, fee interests and easements owned

by the Districts that the Town determines are necessary for access to and operation and maintenance of the Public Improvements to be owned, operated and maintained by the Town, consistent with an Approved Development Plan.

10. <u>Privately Placed Debt Limitation</u>. Prior to the issuance of any Privately Placed Debt, including but not limited to any Developer Debt, the Districts shall obtain the certification of an External Financial Advisor approved by the Town, in form substantially as follows:

We are [I am] an External Financial Advisor within the meaning of the Districts' Service Plan.

We [I] certify that (1) the net effective interest rate (calculated as defined in Section 32-1-103(12), C.R.S.) to be borne by [insert the designation of the Debt] does not exceed a reasonable current [tax-exempt] [taxable] interest rate, using criteria deemed appropriate by us [me] and based upon our [my] analysis of comparable high yield securities; and (2) the structure of [insert designation of the Debt], including maturities and early redemption provisions, is reasonable considering the financial circumstances of the Districts.

The Districts shall submit written notice to the Town Manager of the name of the proposed External Financial Advisor which shall either be approved or objected to by the Town within twenty (20) days of the submittal of such written notice to the Town Manager. If the Town Manager does not object to such selection within the twenty (20) day period, the Town Manager's approval shall be deemed to have been given to the District retaining the External Financial Advisor named in the written notice.

Within ten (10) days subsequent to the issuance of Privately Placed Debt, the Districts shall provide the Town with copies of the relevant Debt documents, the External Financial Advisor Certification and the Bond Counsel Opinion addressed to the Districts and the Town regarding the issuance of the Debt.

11. <u>Inclusion Limitation</u>. The Districts shall not include within their boundaries any property outside the District Boundaries without the prior written consent of the Town. The Districts shall only include within its boundaries property that has been annexed to the Town and no portion of any of the Districts shall ever consist of property not within the Town's corporate boundaries.

12. <u>Overlap Limitation</u>. The boundaries of the Districts shall not overlap unless the aggregate Debt mill levies within the overlapping Districts will not at any time exceed the lesser of the Maximum Debt Mill Levy that applies to either of the overlapping Districts.

13. <u>Debt Limitation</u>. Unless otherwise approved in an intergovernmental agreement with the Town, on or before the effective date of approval by the Town Council of a final subdivision plat for the first phase of the Residential District, the Districts shall not: (a) issue any Debt; (b) impose a mill levy for the payment of Debt by direct imposition or by transfer of funds from the operating fund to the Debt service funds; or (c) impose and collect any Development Fees.

14. <u>Maximum Debt Authorization</u>. The Districts shall not issue Debt in excess of Thirty-Nine Million Dollars (\$39,000,000) without the Town's written consent. Refunded Debt, wherein the initial debt issuance counted toward the Maximum Debt Authorization, and Debt in the form of an intergovernmental agreement between one or more of the Districts shall not count against the Maximum Debt Authorization set forth herein.

15. Recurring Fee Limitation. The Districts may impose and collect Recurring Fees for administrative, operations and maintenance expenses and for services, programs or facilities furnished by the Districts. Any Recurring Fees for administrative, operations and maintenance expenses not specifically set forth in the Financial Plan, including a subsequent increase in such Recurring Fees, shall be subject to review and approval by the Town, either administratively or by formal action of Town Council, at the discretion of the Town Manager. If the Town does not respond to a written request for the imposition of the Recurring Fee or an increase in such Recurring Fee within forty-five (45) days of receipt of a written request from the Districts, the Town shall be deemed to have approved the ability of the Districts to impose or increase the Recurring Fee as described in the request. Any Recurring Fees imposed or increased for operation and maintenance expenses without approval as set forth herein shall constitute a material departure from the Service Plan. The revenue from a Recurring Fee shall not be used to pay for Debt.

16. <u>Monies from Other Governmental Sources</u>. The Districts shall not apply for or accept Conservation Trust Funds, Great Outdoors Colorado Funds or other funds available from or through governmental or non-profit entities for which the Town is eligible to apply, except pursuant to an intergovernmental agreement with the Town. This Section shall not apply to specific ownership taxes which shall be distributed to and are a revenue source for the Districts without any limitation.

17. <u>Consolidation Limitation</u>. The Districts shall not file a request with any Court to consolidate with another Title 32 district without the prior written consent of the Town, unless such consolidation is with another Vista Commons Metropolitan District.

18. <u>Public Improvement Fee Limitation</u>. The Districts shall not collect, receive, spend or pledge to any Debt or use to pay for operations and maintenance services, any fee, assessment, tax or charge which is collected by a retailer in the Districts on the sale of goods or services by such retailer and which is measured by the sales price of such goods or services, except pursuant to an intergovernmental agreement with the Town.

19. <u>Bankruptcy Limitation</u>. It is expressly intended that all of the limitations contained in this Service Plan, including, but not limited to, those pertaining to the Maximum Debt Mill Levy and the Recurring Fees, that have been established under the authority of the Town to approve a Service Plan with conditions pursuant to Section 32-1-204.5, C.R.S.:

(a) Shall not be subject to set-aside for any reason or by any court of competent jurisdiction, absent an amendment to the Service Plan; and

(b) Are, together with all other requirements of Colorado law, included in the "political or governmental powers" reserved to the State under the U.S. Bankruptcy Code (11 U.S.C.) Section 903, and are also included in the "regulatory or electoral approval necessary under applicable nonbankruptcy law" as required for confirmation of a Chapter 9 Bankruptcy Plan under Bankruptcy Code Section 943(b)(6).

The filing of any bankruptcy petition by the Districts shall constitute, simultaneously with such filing, a material departure of the express terms of this Service Plan, and thus an express violation of the approval of this Service Plan.

20. <u>Water Rights/Resources Limitation</u>. Water to satisfy the needs of the Project shall be dedicated by the Developer to the Town. The Districts shall not acquire, manage, adjudicate or develop water rights or resources except pursuant to an intergovernmental agreement with the Town. As the Districts intend to provide for a non-potable irrigation system, which will be owned, operated and maintained by the Districts, the Districts shall be permitted to manage the raw water for the District irrigation water system in the manner set forth in a subsequently executed intergovernmental agreement with the Town.

21. <u>Eminent Domain Limitation</u>. Absent the prior written approval of the Town, the Districts shall not exercise their statutory power of eminent domain or dominant eminent domain for the purpose of condemning property outside of the Service Area. Additional approval from the Town shall not be required prior to the Districts' exercise of their statutory power of eminent domain or dominant eminent domain with respect to property within the Service Area. In no event shall the Districts exercise their statutory power of dominant eminent domain to condemn property owned by the Town.

22. <u>Covenant Enforcement and Design Review Services</u>. The Districts shall have the power, but not the obligation, to provide Covenant Enforcement and Design Review Services within the Districts in accordance with the Colorado Statutes as they are amended from time to time. The Town shall not bear any responsibility for Covenant Enforcement and Design Review Services within the boundaries of the Districts. The Town's architectural control, design review and other zoning, land use, development, design and other controls are separate requirements that must be met in addition to any similar controls or services undertaken by the Districts.

23. <u>Special Improvement Districts</u>. The District shall not be entitled to create a special improvement district pursuant to Section 32-1-1101.7, C.R.S., unless otherwise provided pursuant to an intergovernmental agreement with the Town.

24. <u>Reimbursement Agreement with Adjacent Landowners</u>. If the Districts utilize reimbursement agreements to obtain reimbursements from adjacent

landowners for costs of improvements that benefit the third-party landowners, such agreements shall be done in accordance with the Town Code. Any and all resulting reimbursements received for such improvement shall be used to re-pay the cost of the Public Improvement that is the subject of the reimbursement agreement or shall be deposited in the District's debt service fund and used for the purpose of retiring Debt. The District shall maintain an accurate accounting of the funds received and disbursed pursuant to reimbursement agreements.

25. <u>Land Purchase Limitation</u>. Proceeds from the sale of Debt and other revenue of the Districts may not be used to pay the Developer for the acquisition from the Developer of any real property, easements or other interests required to be dedicated for public use by annexation agreements, Approved Development Plans, the Town Code or other development requirements, unless otherwise provided pursuant to an intergovernmental agreement with the Town. Examples of ineligible reimbursements include, but are not limited to: the acquisition of rights of way, easements, water rights, land for public drainage, parkland, or open space, unless separate consent is given by resolution of the Town Council.

26. Developer Reimbursement of Public Improvement Related Costs. Prior to the reimbursement to the Developer for costs incurred in the organization of the Districts, or for funds expended on the Districts behalf related to the Public Improvements, or for the acquisition of any part of the Public Improvements, the Districts shall receive: a) the report of an engineer retained by the Districts, independent of the Developer and licensed in Colorado verifying that, in such engineer's professional opinion, the reimbursement for the costs of the Public Improvements that are the subject of the reimbursement or acquisition, including the construction costs and the soft costs, but excluding the accounting and legal fees, are, in such engineer's opinion, reasonable and are related to the provision of the Public Improvements or are related to the Districts' organization; and b) the report of an accountant retained by the Districts, independent of the Developer and licensed in Colorado verifying that, in such accountant's professional opinion, the reimbursement for the accounting and legal fees that are the subject of the reimbursement or acquisition, are, in such accountants opinion, reasonable and related to the Public Improvements or the Districts' organization. Upon request, the Districts shall provide the reports to the Town.

27. <u>Developer Reimbursement of Administration, Operations and Maintenance</u> <u>Related Costs</u>. Prior to the reimbursement to the Developer for costs incurred or for funds expended on behalf of the District related to the administration of the Districts or the operation and maintenance of the Public Improvements, the Districts shall receive the report of an accountant retained by the Districts, who is independent of the Developer and licensed in Colorado, verifying that, in such accountant's professional opinion, the reimbursement of the funds advanced for such administration, operations or maintenance costs, are, in such accountant's opinion, receivable and related to the administration, operations or maintenance of the Districts or the Public Improvements. Upon request, the Districts shall provide the report to the Town. 28. <u>Board Meetings and Website Limitations</u>. Once an End User owns property in the Service Area, the Districts' Board meeting(s) shall be conducted within the boundaries of the Town. The Districts' website(s) shall include the name of the Project or a name that allows residents of the development community to readily locate the Districts online and shall also include an updated street map for those properties within the Service Area that have constructed streets that are open for public use.

29. Financial Review. The Town shall be permitted to conduct periodic reviews of the financial powers of the Districts in the Service Plan in the manner and form provided in Section 32-1-1101.5, C.R.S., as amended from time to time. As provided in the statute, the Town may conduct the first financial review in fifth calendar year after the calendar year in which a special district's ballot issue to incur general obligation indebtedness was approved by its electors. After such fifth calendar year and notwithstanding the provisions of the statute, the Town may conduct the financial review at any time, by providing sixty (60) days written notice to the Districts, except that the Town may not conduct a financial review within sixty (60) months of the completion of its most recent financial review. The Town's procedures for conducting a financial review under this Paragraph, and the remedies available to the Town as a result of such financial review, shall be identical to those provided for in Section 32-1-1101.5(2), C.R.S., as amended from time to time. The Districts shall be responsible for payment of the Town consultant and legal and administrative costs associated with such review, and the Town may require a deposit of the estimated costs thereof.

#### B. <u>Service Plan Amendment Requirement.</u>

This Service Plan has been designed with sufficient flexibility to enable the Districts to provide required services and facilities under evolving circumstances without the need for numerous amendments. Actions of the Districts which violate the limitations set forth in this Service Plan shall be deemed to be material modifications to this Service Plan and the Town shall be entitled to all remedies available under State and local law to enjoin such actions of the Districts, including the remedy of enjoining the issuance of additional authorized but unissued Debt, until such material modification is remedied.

#### C. <u>Capital Plan.</u>

The Districts shall have authority to provide for the planning, design, acquisition, construction, installation and financing of the Public Improvements within and without the boundaries of the Districts. A Capital Plan, attached hereto as **Exhibit E**, includes: (1) a list of the Public Improvements to be developed by the District, supported by an engineering or architectural survey; (2) a good faith estimate of the cost of the Public Improvements; and (3) a pro forma capital expenditure plan correlating expenditures with development. The Public Improvements described in the Capital Plan may be modified in an Approved Development Plan or an intergovernmental agreement with the Town, and may differ from the Capital Plan without constituting a material modification of this Service Plan. To the extent that the Capital Plan sets forth the timing of the construction of the Public Improvements, such timing may also deviate from the Capital Plan

within reason without constituting a material modification of this Service Plan. As shown in the Capital Plan, the estimated cost of the Public Improvements for the initial Districts boundaries (of approximately 145.3 acres) is approximately Sixty-Six Million, Six Hundred Ninety Five Thousand, Four Hundred Eighty Seven and 59/100 Dollars (\$66,695,487.59). Costs of required Public Improvements that cannot be financed by the Districts within the parameters of this Service Plan and the financial capability of the Districts are expected to be financed by the Developer of the Project.

#### D. <u>Multiple District Structure.</u>

The Town anticipates that the Districts, collectively, will undertake the planning, design, acquisition, construction, installation and financing of the Public Improvements contemplated herein. District No. 1 is proposed to be the Coordinating District and may coordinate the financing, construction and maintenance of the Public Improvements. District Nos. 2, 3 and 4 are proposed to be the financing districts and contain the residential and/or commercial development within their respective boundaries in accordance with Approved Development Plans. Specifically, the Districts shall enter into one or more intergovernmental agreements governing the relationship between and among the Districts with respect to the planning, design, acquisition, construction, installation and financing of the Public Improvements contemplated herein and with respect to the administration, operations and maintenance of the Districts. Such intergovernmental agreements between and among the Districts, and all amendments thereto, shall be designed to help assure the orderly development of the Public Improvements and essential services in accordance with the requirements of this Service Plan. Implementation of such intergovernmental agreement is essential to the orderly implementation of this Service Plan. Accordingly, any determination of any Board to set aside said intergovernmental agreement, or any provision thereof or amendment thereto, without the consent of all of the Districts shall be a material modification of the Service Plan. All intergovernmental agreements and amendments thereto proposed between or among the Districts regarding the subject matter of this Service Plan shall be submitted to the Town at least forty-five (45) days prior to their execution by the Districts, for Town review. Such Town review and approval shall be with reference to whether the intergovernmental agreement(s) are in compliance with this Service Plan, the Intergovernmental Agreement, and the terms of any Approved Development Plan or other instrument related to the Public Improvements. If the Town within such forty-five (45) days submits qualified objections to the proposed agreement or amendment, then the Districts shall work with the Town to resolve such objections and obtain Town Council approval, by resolution, of the form of such agreement or amendment prior to the Districts' execution thereof. The Town by a writing signed by the Town Manager may elect to waive such forty-five (45) day period.

#### VI. FINANCIAL PLAN

#### A. <u>General.</u>

The Districts shall be authorized to provide for the planning, design, acquisition, construction, installation and financing of the Public Improvements from its revenues and by and through the proceeds of Debt to be issued by the Districts. The Financial Plan for the Districts shall be to issue such Debt as the Districts are reasonably able to pay from revenues derived from the Maximum Debt Mill Levy and other legally available revenues. The total Debt that the

Districts shall be permitted to issue shall not exceed the Maximum Debt Authorization, Thirty-Nine Million and 00/100 Dollars (\$39,000,000.00), and shall be permitted to be issued on a schedule and in such year or years as the Districts determine shall meet the needs of the Financial Plan referenced above and phased to serve development as it occurs. This Maximum Debt Authorization of \$39,000,000 allows for 125% coverage of the estimated financial plan and proforma projections to provide an additional contingency for changes in actual construction, increases in assessed valuation and unforeseen changes and contingencies. All Debt issued by the Districts may be payable from any and all legally available revenues of the Districts, as set forth in this Service Plan, including ad valorem property taxes or Development Fees.

The Financial Plan, prepared by Stan Bernstein and Associates, and attached hereto as **Exhibit F**, sets forth (i) how the Public Improvements are to be financed; (ii) the proposed indebtedness with a schedule indicating the years in which the Debt is scheduled to be issued; and (iii) the estimated operating revenue derived from property taxes for the Districts. The Maximum Debt Authorization is supported by the Financial Plan.

In addition to the other requirements of this Service Plan, at least forty-five (45) days prior to the issuance of any Debt, the Districts shall submit to the Town the then-current financial forecasts and feasibility reports for such proposed issuance, together with a current certification, of the Board(s) issuing such Debt, dated within sixty (60) days of such submittal, that such proposed Debt is in compliance with the Service Plan.

In its discretion, the Town may require additional financial forecasts and feasibility reports to evaluate the Financial Plan for commercial projects, wherein the Town is sharing revenue with, or providing additional economic incentives to, the Developer. Such a requirement shall be set forth in an intergovernmental agreement with the Town.

#### B. <u>Maximum Voted Interest Rate</u>, <u>Maximum Underwriting Discount</u>, <u>Maximum</u> <u>Interest Rate on Developer Debt</u>.

The interest rate on any Debt is expected to be the market rate at the time the Debt is issued. In the event of a default, the proposed maximum interest rate on any Debt is not to exceed twelve percent (12%). The proposed maximum underwriting discount shall be four percent (4%). Debt, when issued, shall comply with all relevant requirements of this Service Plan, State law and Federal law as then applicable to the issuance of public securities. Failure to observe the requirements established in this paragraph shall constitute a material modification under the Service Plan.

The interest rate on Developer Debt shall not exceed the lesser of the current Bond Buyer 20-Bond GO index plus four percent (4%) or twelve percent (12%). Developer Debt shall be subordinate to other Debt of the Districts and shall be subject to the debt limitation term provided in Section VI.D below.

#### C. <u>Mill Levies.</u>

1. <u>Maximum Commercial Debt Mill Levy</u>. The Maximum Commercial Debt Mill Levy shall be fifty (50) mills subject to a Gallagher Adjustment. For the portion of any aggregate Debt which is equal to or less than fifty percent (50%) of the Commercial District's assessed valuation, either on the date of issuance or at any time thereafter, the mill levy to be imposed to repay such portion of Debt shall not be subject to the Commercial Maximum Debt Mill Levy and, as a result, the mill levy may be such amount as is necessary to pay the Debt service on such Debt, without limitation of rate.

2. <u>Maximum Residential Debt Mill Levy</u>. The Maximum Residential Debt Mill Levy shall be forty (40) mills subject to a Gallagher Adjustment.

3. <u>Maximum Mixed-Use Debt Mill Levy</u>. If residential real property and commercial property are included within the boundaries of the same District, whether a Residential District or a Commercial District, the Maximum Residential Debt Mill Levy shall apply, provided however, if the inclusion of the residential real property and the commercial property within the same District is approved by the Town in an intergovernmental agreement along with approval of imposition of the Maximum Commercial Debt Mill Levy, the Maximum Commercial Debt Mill Levy shall apply.

4. <u>Operations and Maintenance Mill Levy</u>. The Operations and Maintenance Mill Levy shall be a mill levy the Districts are permitted to impose for payment of the Districts' administrative, operations and maintenance costs, which shall include, but not be limited to, the funding of operating reserves and sufficient ending fund balances to assure sufficient cash flow to fund expenses as they come due. The maximum Operations and Maintenance Mill Levy shall be ten (10) mills, subject to a Gallagher Adjustment, and shall at all times not exceed the maximum mill levy necessary to pay those expenses.

5. <u>Subdistricts</u>. To the extent that a District is composed of or subsequently organized into one or more subdistricts as permitted under Section 32-1-1101, C.R.S., the term "District" as used herein shall be deemed to refer to each District and to each subdistrict separately, so that each of the subdistricts shall be treated as a separate, independent district for purposes of the application of this definition.

### D. <u>Mill Levy Imposition Term.</u>

1. <u>Developer Debt Mill Levy Imposition Term</u>. Developer Debt shall expire and be forgiven twenty (20) years after the date of the initial imposition by the Districts of an ad valorem property tax to pay any Debt, unless otherwise provided pursuant to an intergovernmental agreement with the Town. Refunding Bonds shall not be subject to this Developer Debt Mill Levy Imposition Term so long as such Refunding Bonds are not owned by the Developer or by a party related to the Developer. Developer Debt shall not have any call protection.

2. <u>Maximum Debt Mill Levy Imposition Term</u>: In addition to the Developer Debt Mill Levy Imposition Term, a District shall not impose a levy for repayment of any and all Debt (or use the proceeds of any mill levy for repayment of Debt) on any single property developed for residential uses which exceeds forty (40) years after the year of the initial imposition of such mill levy unless a majority of the Board of the District imposing the mill levy are End Users residing in such District and have voted in favor of a refunding of a part or all of the Debt and such refunding will result in a net present value savings as set forth in Section 11-56-101, C.R.S. et seq.

E. <u>Debt Instrument Disclosure Requirement.</u>

In the text of each Bond and any other instrument representing and constituting Debt, the Districts shall set forth a statement in substantially the following form:

By acceptance of this instrument, the owner of this Bond agrees and consents to all of the limitations in respect of the payment of the principal of and interest on this Bond contained herein, in the Resolution of the District authorizing the issuance of this Bond and in the Service Plan for creation of the District.

Similar language describing the limitations in respect of the payment of the principal of and interest on Debt set forth in this Service Plan shall be included in any document used for the offering of the Debt for sale to persons, including, but not limited to, the Developer of property within the boundaries of the Districts.

#### F. <u>Publicly-Marketed Debt.</u>

At least ten (10) business days prior to the issuance of Publicly-Marketed Debt, the Districts shall provide the Town with the marketing documents that have been or shall be published. Within ten (10) days subsequent to the issuance of Publicly-Marketed Debt, the Districts shall provide the Town with the Bond Counsel Opinion addressed to the Districts and the Town regarding the issuance of the Debt and copies of the relevant Debt documents.

#### G. <u>Security for Debt.</u>

The Districts shall not pledge any revenue or property of the Town as security for the indebtedness set forth in this Service Plan. The Town's approval of this Service Plan shall not be construed as a guarantee by the Town of payment of any of the Districts' obligations; nor shall anything in the Service Plan be construed so as to create any responsibility or liability on the part of the Town in the event of default by the Districts in the payment of any such obligation.

#### H. <u>District Operating Costs.</u>

The estimated cost of acquiring land, engineering services, legal services and administrative services, together with the estimated cost of the Districts' organization and initial operations, are anticipated to be Seventy-Five Thousand Dollars (\$75,000), which will be eligible for reimbursement from Debt proceeds.

In addition to the capital costs of the Public Improvements, the Districts will require operating funds for administration and to plan and cause the Public Improvements to be constructed and maintained. The first year's operating budget is estimated to be Fifty Thousand Dollars (\$50,000) which is anticipated to be derived from property taxes and other revenues.

#### VII. ANNUAL REPORT

#### A. <u>General.</u>

The Districts shall be responsible for submitting an annual report in an electronic format to the Town no later than August 1<sup>st</sup> of each year following the year in which the Order and Decree creating the Districts has been issued (the "report year"). The Town retains the right,

pursuant to Section 32-1-207(3)(c) and (3)(d), C.R.S., to obtain, and the District shall be obligated to provide, annual reports from the District beyond five years after the District's organization.

#### B. <u>Reporting of Significant Events.</u>

The annual report required by this Section VII shall include information as to any of the following events that occurred during the report year:

1. Narrative of the Districts progress in implementing the Service Plan and a summary of the development in the Project.

- 2. Boundary changes made or proposed.
- 3. Intergovernmental agreements executed.
- 4. A summary of any litigation involving the Districts.
- 5. Proposed plans for the year immediately following the report year.

6. Construction contracts executed and the name of the contractors as well as the principal of each contractor.

7. Status of the Districts' Public Improvement construction schedule and the Public Improvement schedule for the following five years.

8. Notice of any uncured defaults.

9. A list of all Public Improvements constructed by the Districts that have been dedicated to and accepted by the Town.

10. If requested by the Town, copies of minutes of all meetings of the Districts' boards of directors.

11. The name, business address and telephone number of each member of the Board and its chief administrative officer and general counsel and the date, place and time of the regular meetings of the Board.

12. Certification from the Boards that the Districts are in compliance with all provisions of the Service Plan.

13. Copies of any Agreements with the Developer entered into in the report year.

14. Copies of any Cost Verification Reports provided to the Districts in the report year.

C. <u>Summary of Financial Information.</u>

The annual report shall include a summary of the following information for the report year:

1. Assessed value of Taxable Property within the Districts' boundaries.

2. Total acreage of property within the Districts' boundaries.

3. Most recently filed audited financial statements of the Districts, to the extent audit financial statements are required by state law or most recently filed audit exemption.

4. Annual budget of the Districts.

5. Resolutions regarding issuance of Debt or other financial obligations, including relevant financing documents, credit agreements, and official statements.

- 6. Outstanding Debt (stated separately for each class of Debt).
- 7. Outstanding Debt service (stated separately for each class of Debt).
- 8. The Districts' tax revenue.
- 9. Other revenues of the Districts.
- 10. The Districts' Public Improvements expenditures.
- 11. The Districts' other expenditures.
- 12. The Districts' inability to pay any financial obligations as they come due.
- 13. The amount and terms of any new Debt issued.
- 14. Any Developer Debt.

#### VIII. **DISSOLUTION**

Upon a determination of the Town Council that the purposes for which the Districts were created have been accomplished, the Districts agree to file petitions in the District Court for dissolution, pursuant to the applicable State statutes. Dissolution shall not occur until the Districts have provided for the payment or discharge of all of their outstanding indebtedness and other financial obligations as required pursuant to State statutes.

#### IX. INTERGOVERNMENTAL AGREEMENTS

The Intergovernmental Agreement to be entered into between the Town and the Districts at the Districts' organizational meeting is attached as **Exhibit D**. The Districts shall submit the executed Intergovernmental Agreement to the Town within ten (10) days of the Districts' organizational meeting.

The Districts shall enter into one or more intergovernmental agreements from time to time to allocate their respective responsibilities for the provision of the Public Improvements. In addition to the requirements of V.D. above, the Districts shall submit a copy of any such intergovernmental agreement to the Town Manager within ten (10) business days of execution.

The Districts and the Developer shall also execute indemnification letters in the form attached hereto as **Exhibit H**. The Developer's indemnification letter shall be submitted to the Town as part of this Service Plan. The Districts shall approve and execute the indemnification letter at their first Board meeting after their organizational election, in the same form as the indemnification letter set forth as **Exhibit H**, and shall deliver an executed original to the Town within ten (10) days of the Districts' organizational meeting.

#### X. <u>NON-COMPLIANCE WITH SERVICE PLAN</u>

In the event it is determined that the Districts have undertaken any act or omission which violates the Service Plan or constitutes a material departure from the Service Plan, the Town may impose any of the sanctions set forth in the Town Code and pursue any sanctions or remedies available under law, including but not limited to affirmative injunctive relief to require the Districts to act in accordance with the provisions of this Service Plan. To the extent permitted by law, the Districts hereby waive the provisions of C.R.S. § 32-1-207(3)(b) with respect to the Town and agree not to rely on such provisions as a bar to the enforcement by the Town of any provisions of this Service Plan.

#### XI. <u>MISCELLANEOUS</u>

A. <u>Headings</u>. Paragraph headings and titles contained herein are intended for convenience and reference only and are not intended to define, limit or describe the scope or intent of any provision of this Service Plan.

B. <u>Town Consent</u>. Unless otherwise provided herein or provided in an intergovernmental agreement with the Town, references in this Service Plan to Town consent or Town approval shall require the consent of Town Council.

C. <u>Town Expenses</u>. The Districts shall pay any and all expenses, including but not limited to professional service fees and attorneys' fees, incurred by the Town in enforcing any provision of the Service Plan.

D. <u>Disclosure Notice</u>. The Districts' disclosure document required pursuant to Section 32-1-104.8, C.R.S. shall be in substantial conformance with form of such notice set forth in **Exhibit G**.

#### XII. <u>CONCLUSION</u>

It is submitted that this Service Plan for the Districts, as required by Section 32-1-203(2), C.R.S., establishes that:

1. There is sufficient existing and projected need for organized service in the area to be serviced by the Districts;

2. The existing service in the area to be served by the Districts is inadequate for present and projected needs;

3. The Districts are capable of providing economical and sufficient service to the area within its proposed boundaries;

4. The area to be included in the Districts does have, and will have, the financial ability to discharge the proposed indebtedness on a reasonable basis;

5. Adequate service is not, and will not be, available to the area through the Town or county or other existing municipal or quasi-municipal corporations, including existing special districts, within a reasonable time and on a comparable basis;

6. The facility and service standards of the Districts are compatible with the facility and service standards of the Town within which the special district is to be located and each municipality which is an interested party under Section 32-1-204(1), C.R.S.;

7. The proposal is in substantial compliance with a comprehensive plan adopted pursuant to the Town Code;

8. The proposal is in compliance with any duly adopted Town, regional or state long-range water quality management plan for the area; and

9. The creation of the Districts is in the best interests of the area proposed to be served.

# EXHIBIT A

# SERVICE PLAN FOR VISTA COMMONS METROPOLITAN DISTRICT NOS. 1-4

Legal Descriptions –District Boundaries

#### VISTA COMMONS METROPOLITAN DISTRICT NO. 1

A parcel of land, located in the Southwest Quarter (SW1/4) of Section Two (2), Township 4 North (T.4N.), Range Sixty-Eight West (R.68W.) of the Sixth Principal Meridian (6th P.M.), Town of Johnstown, County of Weld, State of Colorado and being more particularly described as follows:

**BEGINNING** at the Center Quarter corner of said Section 2 and assuming the East line of the Southwest Quarter of Section 29 as bearing North 00°23'01" West being a Grid Bearing of the Colorado State Plane Coordinate System, North Zone, North American Datum 1983/2011, a distance of 2651.92 feet and with all other bearings contained herein relative thereto;

THENCE South 00°23'01" East along the East line of said Southwest Quarter a distance of 496.66 feet;

THENCE South 89°36'44" West a distance of 187.16 feet;

THENCE along the arc of a curve concave to the Northeast a distance of 166.61 feet, having a Radius of 810.00 feet, a Delta of 11°47'07" and is subtended by a Chord that bears North 84°29'43" West a distance of 166.32 feet;

THENCE North 01°04'52" West to the North line of said Southwest Quarter a distance of 475.69 feet;

THENCE North 88°59'05" East a distance of 193.03 feet;

THENCE South 00°20'59" East a distance of 104.00 feet;

THENCE South 88°59'05" West a distance of 104.72 feet;

THENCE South 00°20'59" East a distance of 104.00 feet;

THENCE North 88°59'05" East a distance of 209.44 feet;

THENCE North 00°20'59" West to the North line of said Southwest Quarter a distance of 208.00 feet;

THENCE North 88°59'05" East along said North line a distance of 60.66 feet to the **POINT OF BEGINNING**;

Said described parcel of land contains 142,210 Square Feet or 3.265 Acres, more or less (±).

#### SURVEYORS STATEMENT

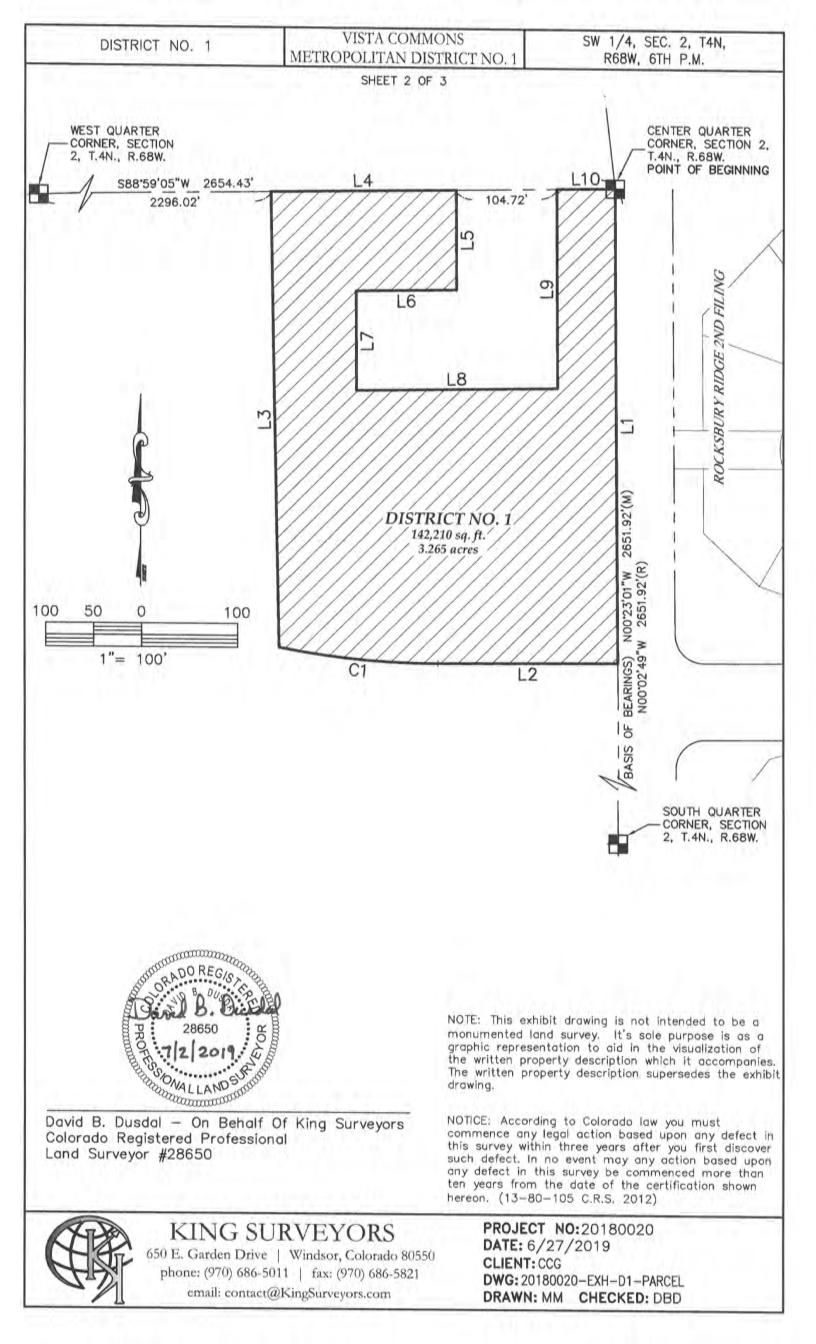
I, David B. Dusdal, a Colorado Registered Professional Land Surveyor do hereby state that this Parcel Description was prepared under my personal supervision and checking and that it is true and correct to the best of my knowledge and belief.



David B. Dusdal - On Behalf of King Surveyors Colorado Registered Professional Land Surveyor #28650

KING SURVEYORS 650 East Garden Drive Windsor, Colorado 80550 (970) 686-5011

V:\20180020\DESCRIPTION\6-27-2019\20180020-D1-PARCEL.doc



	METROPO	STA COMMO DLITAN DIST		SW 1/4, SEC. 2, T4N, R68W, 6TH P.M.
		SHEET 3 OF	3	
	1.1.1.1	LINE TAB	LE	
	LINE	BEARING	LENGTH	
	L1	S00*23'01"E	496.66'	
	L2	S89'36'44"W	187.16'	
	L3	N01'04'52"W	475.69'	
	L4	N88'59'05"E	193.03'	
	L5	S00*20'59"E	104.00'	
	L6	S88'59'05"W	104.72'	
	L7	S00'20'59"E	104.00'	
	L8	N88'59'05"E	209.44*	
	L9	N00*20'59"W	208.00'	
	L10	N88'59'05"E	60.66'	
	C	URVE TA	BLE	
CURVE L	ENGTH RAD	US DELT	CHORD	CH BEARING
C1	166.61' 810	.00' 11'47'0	7* 166.32'	N84'29'43"W
	L .		monumented graphic repre	xhibit drawing is not intended to be a land survey. It's sole purpose is as a sentation to aid in the visualization of
28650 David B. Dusdal – On Behalf	Of King Sur		monumented graphic repre the written p The written p drawing. NOTICE: Acco commence a	land survey. It's sole purpose is as a sentation to aid in the visualization of roperty description which it accompanies property description supersedes the exhit ording to Colorado law you must ny legal action based upon any defect
David B. Dusdal – On Behalf Colorado Registered Profession Land Surveyor #28650	Of King Sur	rveyors	monumented graphic repre the written p The written p drawing. NOTICE: Acco commence a in this surve discover such based upon commenced the certificat 2012)	land survey. It's sole purpose is as a sentation to aid in the visualization of roperty description which it accompanies property description supersedes the exhit prding to Colorado law you must

#### EXHIBIT A

#### VISTA COMMONS METROPOLITAN DISTRICT NO. 2

Two parcels of land, located in the Southwest Quarter (SW1/4) of Section Two (2), Township 4 North (T.4N.), Range Sixty-Eight West (R.68W.) of the Sixth Principal Meridian (6th P.M.), Town of Johnstown, County of Weld, State of Colorado and being more particularly described as follows:

#### TRACT A

**COMMENCING** at the South Quarter corner of said Section 2 and assuming the East line of the Southwest Quarter of Section 2 as bearing North 00°23'01" West being a Grid Bearing of the Colorado State Plane Coordinate System, North Zone, North American Datum 1983/2011, a distance of 2651.92 feet and with all other bearings contained herein relative thereto;

THENCE North 00°23'01" West along the East line of said Southwest Quarter a distance of 121.18 feet to the North Right-of-Way line of State Highway 60;

THENCE South 89°00'12" West along said North Right-of-Way a distance of 749.01 feet to the **POINT OF BEGINNING**;

THENCE continuing along said Right-of-way line South 89°00'12" West a distance of 80.00 feet; THENCE North 00°46'10" West a distance of 191.46 feet;

THENCE along the arc of a curve concave to the Southwest a distance of 321.35 feet, having a Radius of 470.00 feet, a Delta of 39°10'28" and is subtended by a Chord that bears North 20°21'25" West a distance of 315.13 feet;

THENCE North 50°03'21" East a distance of 80.00 feet;

THENCE along the arc of a non-tangent curve concave to the Southwest a distance of 194.12 feet, having a Radius of 550.00 feet, a Delta of 20°13'21" and is subtended by a Chord that bears North 50°03'19" West a distance of 193.12 feet;

THENCE North 60°09'59" West a distance of 82.39 feet;

THENCE North 02°34'28" West a distance of 606.66 feet;

THENCE South 89°43'32" West a distance of 327.72 feet;

THENCE North 86°23'57" West a distance of 118.31 feet;

THENCE along the arc of a non-tangent curve concave to the Southeast a distance of 1364.30 feet, having a Radius of 705.00 feet, a Delta of 110°52'38" and is subtended by a Chord that bears North 49°45'39" East a distance of 1161.16 feet;

THENCE South 74°48'02" East a distance of 255.26 feet;

THENCE along the arc of a curve concave to the Northeast a distance of 96.45 feet, having a Radius of 890.00 feet, a Delta of 06°12'32" and is subtended by a Chord that bears South 77°54'18" East a distance of 96.40 feet;

THENCE North 08°59'26" East a distance of 80.00 feet;

THENCE along the arc of a non-tangent curve concave to the Northeast a distance of 132.58 feet, having a Radius of 810.00 feet, a Delta of 09°22'42" and is subtended by a Chord that bears South 85°41'55" East a distance of 132.44 feet;

THENCE North 89°36'44" East to the East line of said Southeast Quarter a distance of 187.16 feet; THENCE South 00°23'01" East along said East line a distance of 1302.09 feet;

THENCE South 89°36'44" West a distance of 211.63 feet;

THENCE along the arc of a curve concave to the Southeast a distance of 559,52 feet, having a Radius of 880.00 feet, a Delta of 36°25'46" and is subtended by a Chord that bears South 71°23'51" West a distance of 550,14 feet;

THENCE South 53°10'58" West a distance of 132.25 feet;

THENCE along the arc of a non-tangent curve concave to the Southwest a distance of 316.02 feet, having a Radius of 550.00 feet, a Delta of 32°55'15" and is subtended by a Chord that bears South 17°13'48" East a distance of 311.69 feet;

THENCE South 00°46'10" East a distance of 191.14 feet to the POINT OF BEGINNING;

Said described Tract A contains 1,828,121 Square Feet or 41.968 Acres, more or less (±).

Together with:

#### TRACT B

**COMMENCING** at the Center Quarter corner of said Section 2 and assuming the East line of the Southwest Quarter of Section 29 as bearing North 00°23'01" West being a Grid Bearing of the Colorado State Plane Coordinate System, North Zone, North American Datum 1983/2011, a distance of 2651.92 feet and with all other bearings contained herein relative thereto;

THENCE South 88°59'05" West along the North line of said Southwest Quarter a distance of 60.66 feet to the **POINT OF BEGINNING**;

THENCE South 00°20'59" East a distance of 104.00 feet; THENCE South 88°59'05" West a distance of 104.72 feet; THENCE North 00°20'59" West to the North line of said Southwest Quarter a distance of 104.00 feet; THENCE North 88°59'05" East along said North line a distance of 104.72 feet to the **POINT OF BEGINNING**;

Said described Tract B contains 10,890 Square Feet or 0.250 Acres, more or less (±).

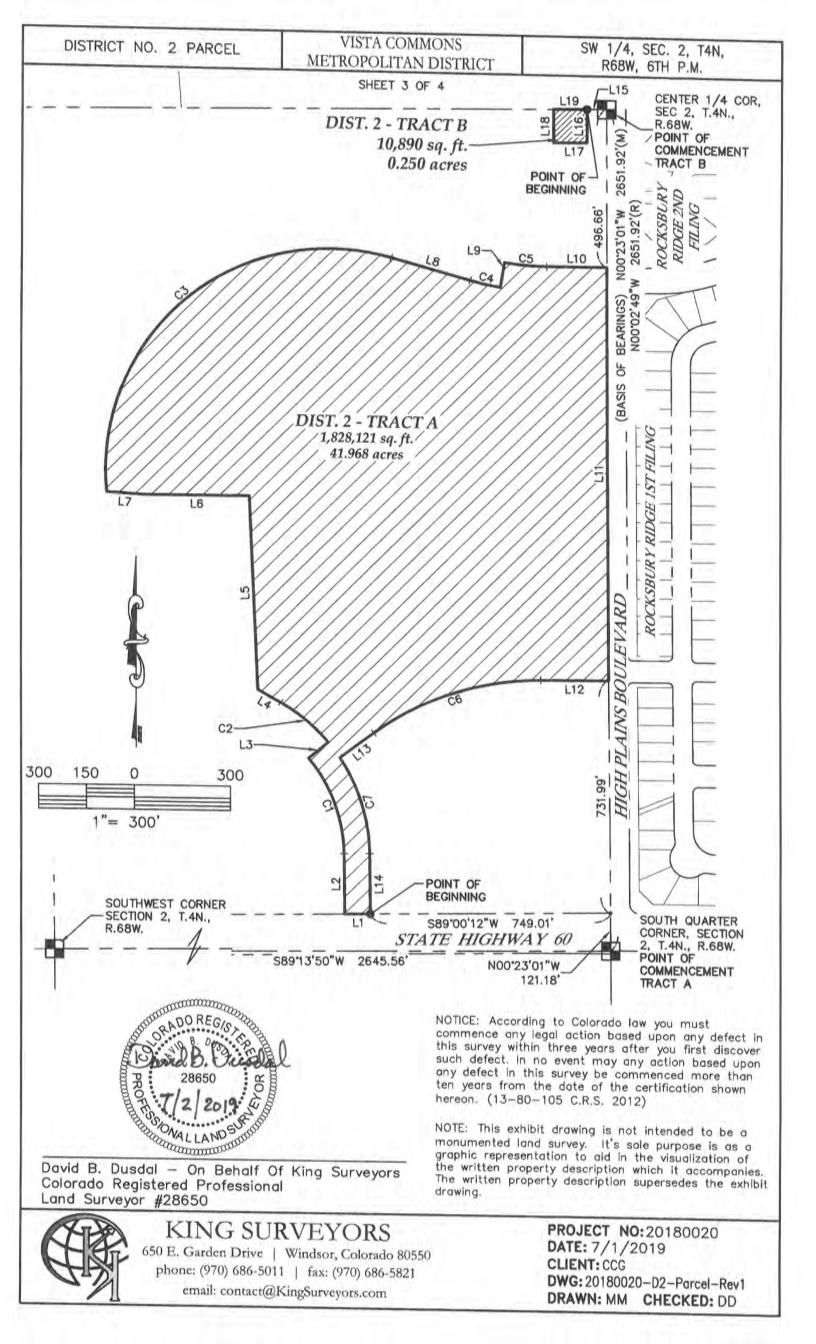
#### SURVEYORS STATEMENT

I, David B. Dusdal, a Colorado Registered Professional Land Surveyor do hereby state that this Parcel Description was prepared under my personal supervision and checking and that it is true and correct to the best of my knowledge and belief.



David B. Dusdal - On Behalf of King Surveyors Colorado Registered Professional Land Surveyor #28650

KING SURVEYORS 650 East Garden Drive Windsor, Colorado 80550 (970) 686-5011



DISTRICT NO. 2 PARCEL				l'A COMMO OLITAN E			SW 1/4, SEC. 2, T4N, R68W, 6TH P.M.			
			SI	HEET 4 OF	4					
LINE	LINE TAB BEARING	LE			-	VE TABL	E			
A state of the	DEANING	LENGIN	CURVE	LENGTH	DADILLO			and the second se		
L1	S89'00'12"W	80.00'			RADIUS		CHORD	CH BEARING		
L1 L2	S89'00'12"W	80.00'	C1	321.35'	470.00'	DELTA 39"10'28"	CHORD 315.13'	CH BEARING		
L2	N00*46'10"W	191.46'	C1 C2	321.35' 194.12'	470.00' 550.00'					
L2 L3	N00°46'10"W N50°03'21"E	191.46' 80.00'	C1 C2 C3	321.35' 194.12' 1364.30'	470.00' 550.00' 705.00'	39'10'28" 20'13'21" 110'52'38"	315.13'	N20*21'25*W		
L2 L3 L4	N00*46'10"W N50*03'21"E N60*09'59"W	191.46' 80.00' 82.39'	C1 C2 C3 C4	321.35' 194.12' 1364.30' 96.45'	470.00' 550.00' 705.00' 890.00'	39'10'28" 20'13'21"	315.13' 193.12'	N20"21'25"W N50"03'19"W		
L2 L3 L4 L5	N00°46'10"W N50°03'21"E N60°09'59"W N02°34'28"W	191.46° 80.00° 82.39° 606.66°	C1 C2 C3 C4 C5	321.35' 194.12' 1364.30' 96.45' 132.58'	470.00' 550.00' 705.00' 890.00' 810.00'	39'10'28" 20'13'21" 110'52'38"	315.13' 193.12' 1161.16'	N20°21'25"W N50°03'19"W N49°45'39"E		
L2 L3 L4 L5 L6	N00°46'10"W N50°03'21"E N60°09'59"W N02°34'28"W S89°43'32"W	191.46' 80.00' 82.39' 606.66' 327.72'	C1 C2 C3 C4 C5 C6	321.35' 194.12' 1364.30' 96.45' 132.58' 559.52'	470.00' 550.00' 705.00' 890.00' 810.00' 880.00'	39'10'28" 20'13'21" 110'52'38" 6'12'32" 9'22'42" 36'25'46"	315.13' 193.12' 1161.16' 96.40'	N20*21'25"W N50*03'19"W N49*45'39"E S77*54'18"E		
L2 L3 L4 L5 L6 L7	N00°46'10"W N50°03'21"E N60°09'59"W N02°34'28"W S89°43'32"W N86°23'57"W	191.46' 80.00' 82.39' 606.66' 327.72' 118.31'	C1 C2 C3 C4 C5	321.35' 194.12' 1364.30' 96.45' 132.58'	470.00' 550.00' 705.00' 890.00' 810.00'	39'10'28" 20'13'21" 110'52'38" 6'12'32" 9'22'42"	315.13' 193.12' 1161.16' 96.40' 132.44'	N20*21'25"W N50*03'19"W N49*45'39"E S77*54'18"E S85*41'55"E		
L2 L3 L4 L5 L6	N00°46'10"W N50°03'21"E N60°09'59"W N02°34'28"W S89°43'32"W N86°23'57"W S74°48'02"E	191.46' 80.00' 82.39' 606.66' 327.72' 118.31' 255.26'	C1 C2 C3 C4 C5 C6	321.35' 194.12' 1364.30' 96.45' 132.58' 559.52'	470.00' 550.00' 705.00' 890.00' 810.00' 880.00'	39'10'28" 20'13'21" 110'52'38" 6'12'32" 9'22'42" 36'25'46"	315.13' 193.12' 1161.16' 96.40' 132.44' 550.14'	N20*21'25"W N50*03'19"W N49*45'39"E S77*54'18"E S85*41'55"E S71*23'51"W		
L2 L3 L4 L5 L6 L7 L8	N00°46'10"W N50°03'21"E N60°09'59"W N02'34'28"W S89°43'32"W N86°23'57"W S74°48'02"E N08°59'26"E	191.46' 80.00' 82.39' 606.66' 327.72' 118.31' 255.26' 80.00'	C1 C2 C3 C4 C5 C6	321.35' 194.12' 1364.30' 96.45' 132.58' 559.52'	470.00' 550.00' 705.00' 890.00' 810.00' 880.00'	39'10'28" 20'13'21" 110'52'38" 6'12'32" 9'22'42" 36'25'46"	315.13' 193.12' 1161.16' 96.40' 132.44' 550.14'	N20*21'25"W N50*03'19"W N49*45'39"E S77*54'18"E S85*41'55"E S71*23'51"W		
L2 L3 L4 L5 L6 L7 L8 L9	N00°46'10"W N50°03'21"E N60°09'59"W N02°34'28"W S89°43'32"W N86°23'57"W S74°48'02"E	191.46' 80.00' 82.39' 606.66' 327.72' 118.31' 255.26'	C1 C2 C3 C4 C5 C6	321.35' 194.12' 1364.30' 96.45' 132.58' 559.52'	470.00' 550.00' 705.00' 890.00' 810.00' 880.00'	39'10'28" 20'13'21" 110'52'38" 6'12'32" 9'22'42" 36'25'46"	315.13' 193.12' 1161.16' 96.40' 132.44' 550.14'	N20'21'25"W N50'03'19"W N49'45'39"E S77'54'18"E S85'41'55"E S71'23'51"W		



David B. Dusdal — On Behalf Of King Surveyors Colorado Registered Professional Land Surveyor #28650

KING SURVEYORS 650 E. Garden Drive | Windsor, Colorado 80550 phone: (970) 686-5011 | fax: (970) 686-5821 email: contact@KingSurveyors.com

L13

L14

L15

L16

L17

L18

L19

S5310'58"W

S00'46'10"E

S88\*59'05"W

S00'20'59"E

S88'59'05"W

N00'20'59"W

N88\*59'05"E

132.25'

191.14'

60.66'

104.00'

104.72

104.00'

104.72'

NOTICE: According to Colorado law you must commence any legal action based upon any defect in this survey within three years after you first discover such defect. In no event may any action based upon any defect in this survey be commenced more than ten years from the date of the certification shown hereon. (13-80-105 C.R.S. 2012)

NOTE: This exhibit drawing is not intended to be a monumented land survey. It's sole purpose is as a graphic representation to aid in the visualization of the written property description which it accompanies. The written property description supersedes the exhibit drawing.

> PROJECT NO:20180020 DATE: 7/1/2019 CLIENT: CCG DWG: 20180020-EXH-D2-PARCEL-R DRAWN: MM CHECKED: DD

#### EXHIBIT A

### VISTA COMMONS METROPOLITAN DISTRICT NO. 3

Three parcels of land, located in the Southwest Quarter (SW1/4) of Section Two (2), Township 4 North (T.4N.), Range Sixty-Eight West (R.68W.) of the Sixth Principal Meridian (6th P.M.), Town of Johnstown, County of Weld, State of Colorado and being more particularly described as follows:

**COMMENCING** at the South Quarter corner of said Section 2 and assuming the East line of the Southwest Quarter of Section 2 as bearing North 00°23'01" West being a Grid Bearing of the Colorado State Plane Coordinate System, North Zone, North American Datum 1983/2011, a distance of 2651.92 feet and with all other bearings contained herein relative thereto;

THENCE North 00°23'01" West along the East line of said Southwest Quarter a distance of 121.18 feet to the North Right-of-Way line of State Highway 60 and the Southeast corner of that parcel of land referred to as **District No. 3**, **Tract A** and the **POINT OF BEGINNING**;

THENCE along the boundary of said Tract A the following seven (7) courses:

THENCE South 89°00'12" West along said North Right-of-Way line a distance of 749.01 feet; THENCE North 00°46'10" West a distance of 191.14 feet;

THENCE along the arc of a curve concave to the Southwest a distance of 316.02 feet, having a Radius of 550.00 feet, a Delta of 32°55'15" and is subtended by a Chord that bears North 17°13'48" West a distance of 311.69 feet;

THENCE North 53°10'58" East 132.25 feet;

THENCE along the arc of a curve concave to the Southeast a distance of 559.52 feet, having a Radius of 880.00 feet, a Delta of 36°25'46" and is subtended by a Chord that bears North 71°23'51" East a distance of 550.14 feet;

THENCE North 89°36'44" East to the East line of the Southeast Quarter a distance of 211.63 feet; THENCE South 00°23'01" East along said East line a distance of 731.99 feet to the **POINT OF BEGINNING**;

Said described Tract A contains 532,298 Square Feet or 12.220 Acres, more or less (±).

**TOGETHER WITH** that parcel of land referred to as **District No. 3**, **Tract B** and being more particularly described as follows:

**COMMENCING** at the South Quarter corner of said Section 2 and assuming the East line of the Southwest Quarter of Section 2 as bearing North 00°23'01" West being a Grid Bearing of the Colorado State Plane Coordinate System, North Zone, North American Datum 1983/2011, a distance of 2651.92 feet and with all other bearings contained herein relative thereto;

THENCE North 00°23'01" West along the East line of said Southwest Quarter a distance of 121.18 feet to the North Right-of-Way line of State Highway 60;

THENCE South 89°00'12" West along said North Right-of-Way line a distance of 829.02 feet to the Southeast corner of that parcel of land referred to as **District No. 3**, **Tract B** and the **POINT OF BEGINNING (said point referred to as POINT A)**;

THENCE along the boundary of said Tract B the following fifteen (15) courses:

THENCE South 89°00'12" West along said North Right-of-Way line a distance of 479.97 feet; THENCE North 00°34'30" West a distance of 283.86 feet;

THENCE South 89°25'56" West a distance of 252.70 feet;

THENCE along the arc of a non-tangent curve concave to the Southwest a distance of 542.58 feet, having a Radius of 1,090.00 feet, a Delta of 28°31'14" and is subtended by a Chord that bears North 24°13'34" West a distance of 536.99 feet;

THENCE North 55°45'04" East a distance of 320.60 feet;

THENCE North 55°45'14" East a distance of 80.00 feet;

THENCE along the arc of a non-tangent curve concave to the Northeast a distance of 351.52 feet, having a Radius of 705.00 feet, a Delta of 28°34'06" and is subtended by a Chord that bears North 19°57'43" West a distance of 347.89 feet;

THENCE South 86°23'57" East a distance of 118.31 feet;

THENCE North 89°43'32" East a distance of 327.72 feet;

THENCE South 02°34'28" East a distance of 606.66 feet;

THENCE South 60°09'59" East a distance of 82.39 feet;

THENCE along the arc of a curve concave to the Southwest a distance of 194.12 feet, having a Radius of 550.00 feet, a Delta of 20°13'21" and is subtended by a Chord that bears South 50°03'19" East a distance of 193.12 feet;

THENCE South 50°03'21" West a distance of 80.00 feet;

THENCE along the arc of a non-tangent curve concave to the Southwest a distance of 321.35 feet, having a Radius of 470.00 feet, a Delta of 39°10'28" and is subtended by a Chord that bears South 20°21'25" East a distance of 315.13 feet;

THENCE S 00°46'10" East a distance of 191.46 feet to the North Right-of-Way line of State Highway 60 and the **POINT OF BEGINNING (said point referred to as POINT A)**;

Said described Tract B contains 725,903 Square Feet or 16.664 Acres, more or less (±).

**TOGETHER WITH** that parcel of land referred to as **District No. 3**, **Tract C** and being more particularly described as follows:

**COMMENCING** at the Center Quarter corner of said Section 2 and assuming the East line of the Southwest Quarter of Section 29 as bearing North 00°23'01" West being a Grid Bearing of the Colorado State Plane Coordinate System, North Zone, North American Datum 1983/2011, a distance of 2651.92 feet and with all other bearings contained herein relative thereto;

THENCE South 88°59'05" West along the North line of said Southwest Quarter a distance of 60.66 feet:

THENCE South 00°20'59" East a distance of 104.00 feet to the POINT OF BEGINNING;

THENCE South 00°20'59" East a distance of 104.00 feet; THENCE South 88°59'05" West a distance of 104.72 feet; THENCE North 00°20'59" West a distance of 104.00 feet; THENCE North 88°59'05" East a distance of 104.72 feet to the **POINT OF BEGINNING**;

Said described Tract C contains 10,890 Square Feet or 0.250 Acres, more or less (±).

Total Square feet of Tracts A, B and C is 1,269,091 Square Feet Total Acreage of Tracts A, B and C is 29.134 Acres.

#### SURVEYORS STATEMENT

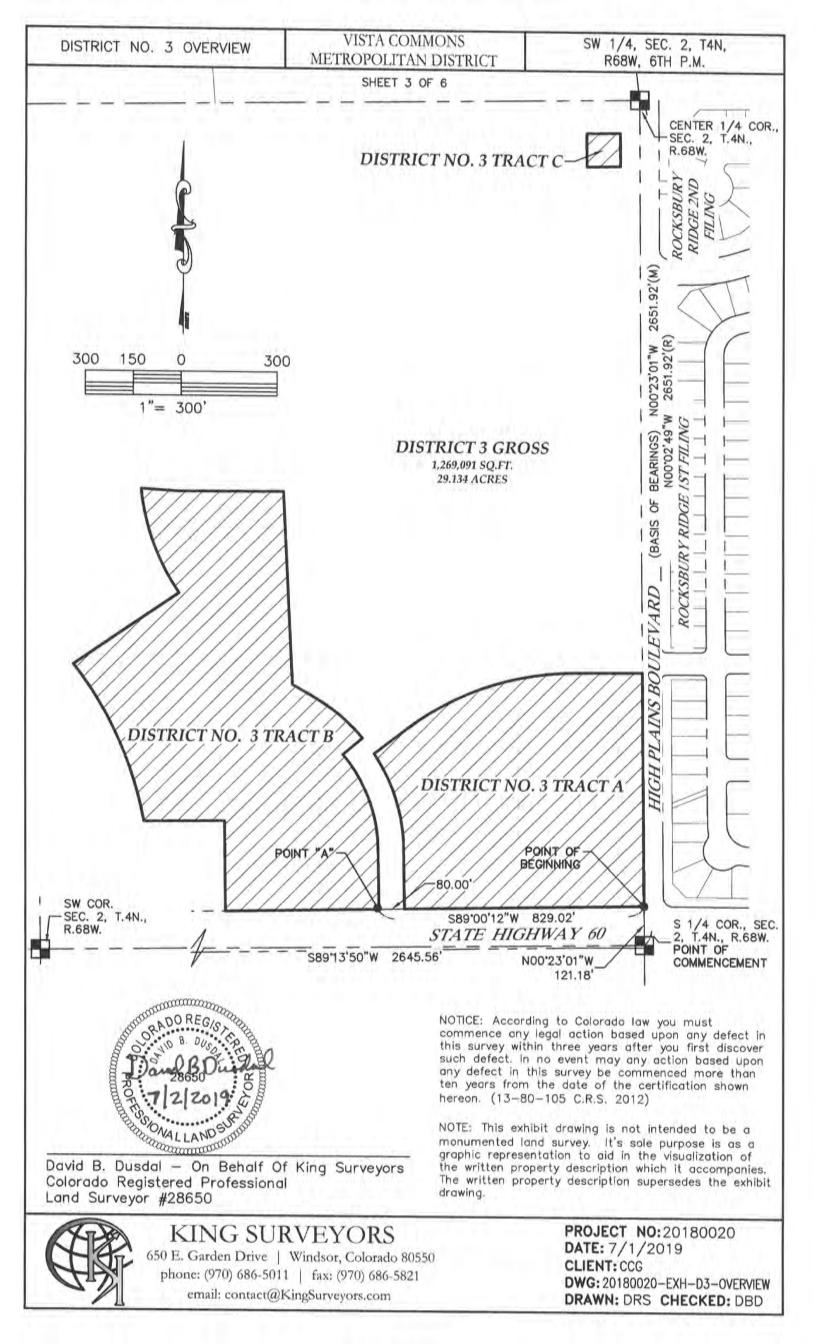
I, David B. Dusdal, a Colorado Registered Professional Land Surveyor do hereby state that this Parcel Description was prepared under my personal supervision and checking and that it is true and correct to the best of my knowledge and belief.

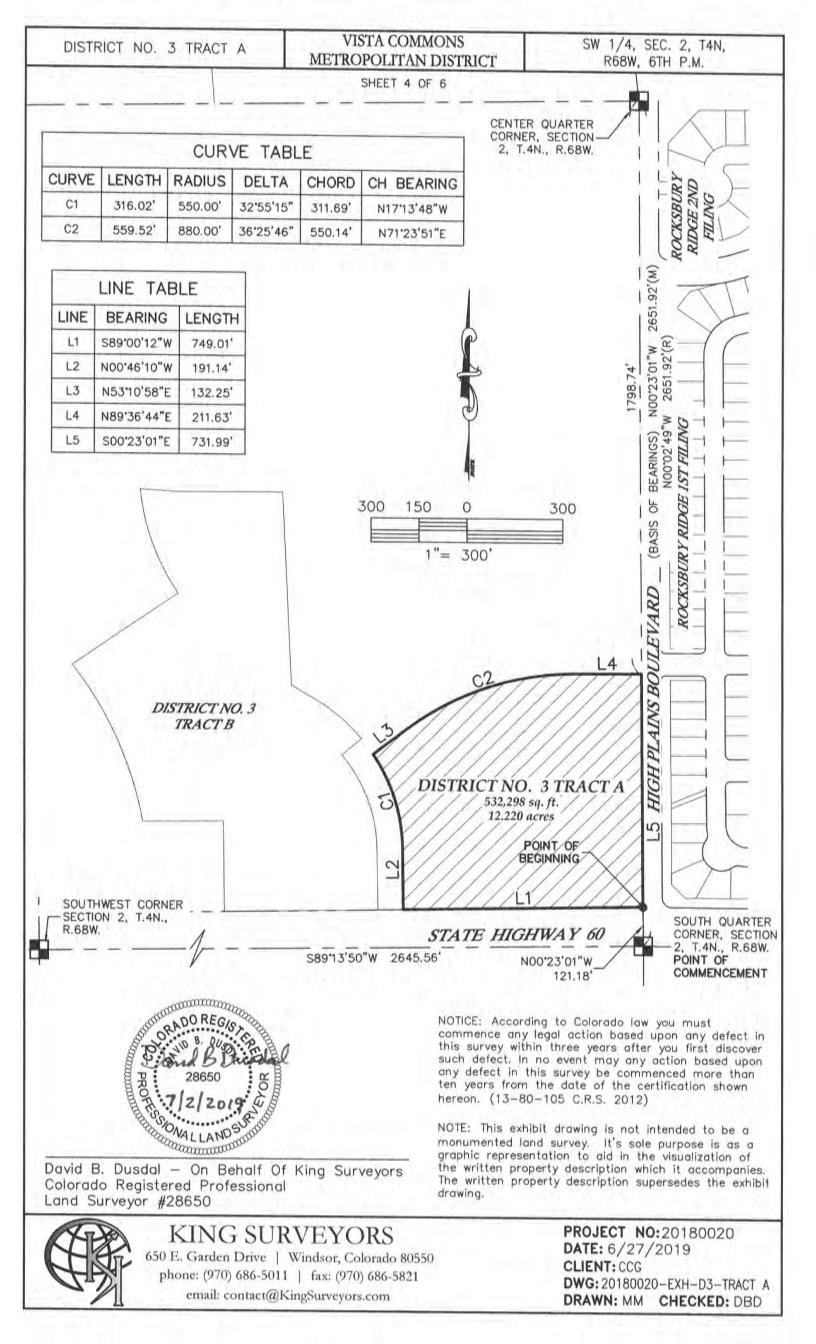


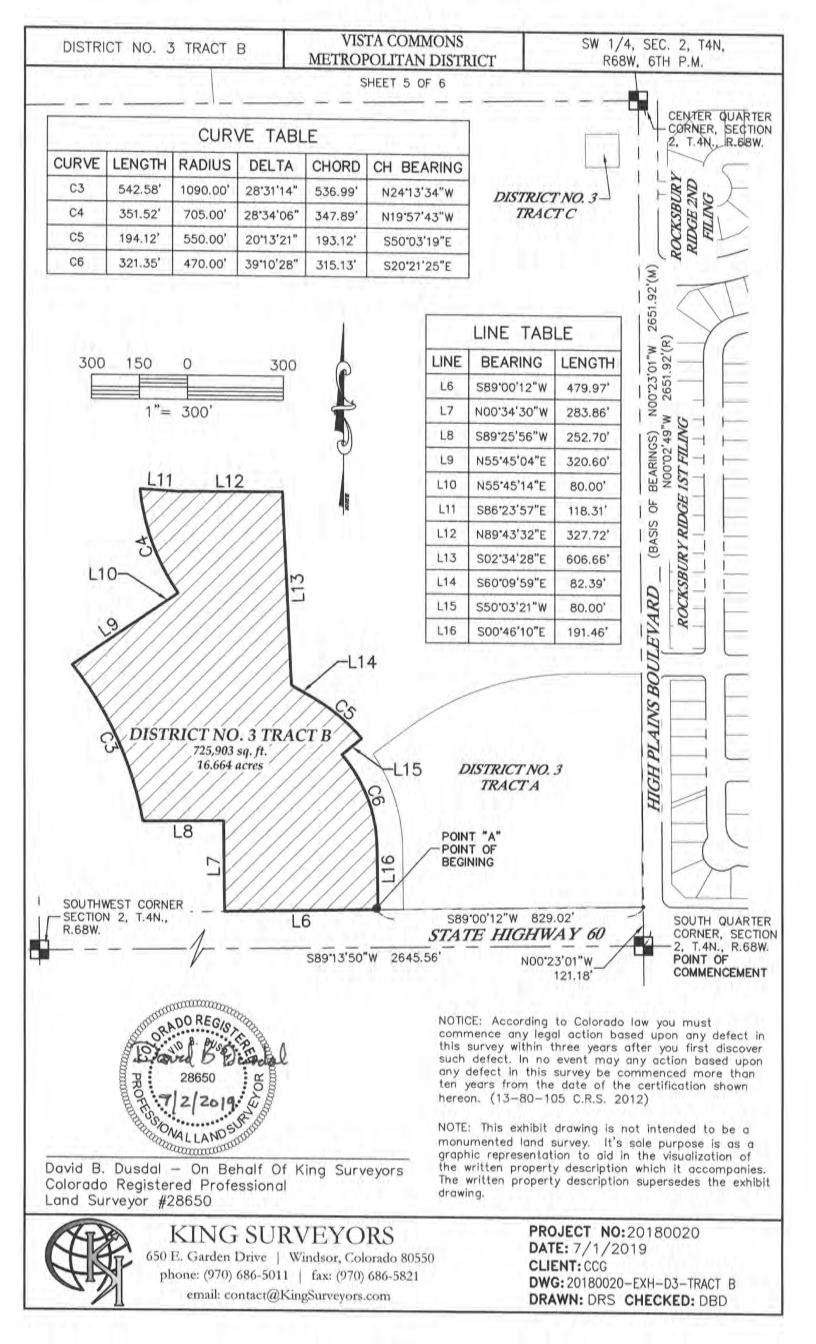
David B. Dusdal - On Behalf of King Surveyors Colorado Registered Professional Land Surveyor #28650

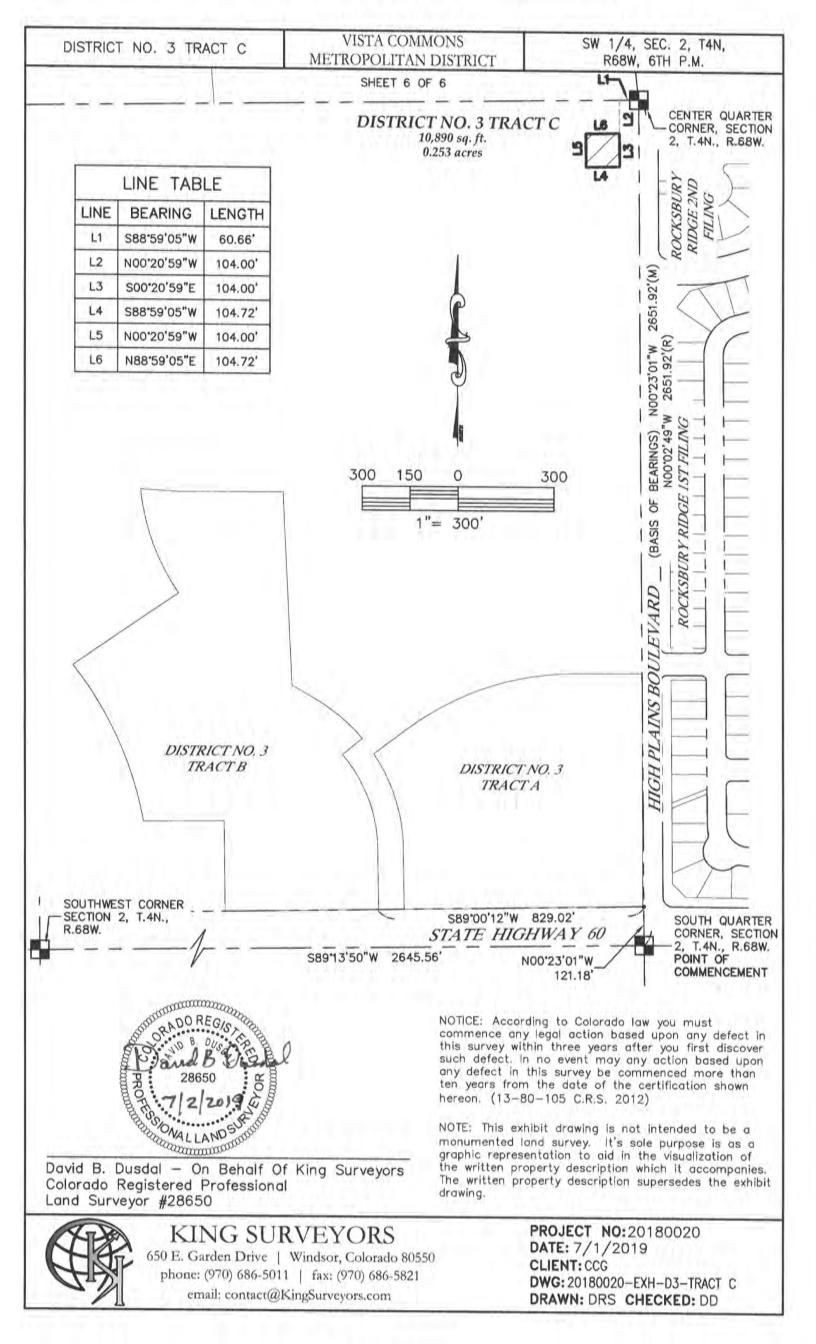
KING SURVEYORS 650 East Garden Drive Windsor, Colorado 80550 (970) 686-5011

V:\20180020\DESCRIPTION\6-27-2019\20180020-D3-PARCEL.doc









### VISTA COMMONS METROPOLITAN DISTRICT NO. 4

Two parcels of land, located in the Southwest Quarter (SW1/4) of Section Two (2), Township 4 North (T.4N.), Range Sixty-Eight West (R.68W.) of the Sixth Principal Meridian (6th P.M.), Town of Johnstown, County of Weld, State of Colorado and being more particularly described as follows:

**COMMENCING** at the South Quarter corner of said Section 2 and assuming the East line of the Southwest Quarter of Section 29 as bearing North 00°23'01" West being a Grid Bearing of the Colorado State Plane Coordinate System, North Zone, North American Datum 1983/2011, a distance of 2651.92 feet and with all other bearings contained herein relative thereto;

### TRACT A

THENCE North 00°23'01" West along the East line of said Southwest Quarter a distance of 121.18 feet to the North Right-of-Way line of State Highway 60;

THENCE South 89°00'12" West along said North Right-of-Way a distance of 1308.98 feet to the **POINT OF BEGINNING**;

THENCE along the North Right-of-Way line of State Highway 60 the following Four (4) courses:

THENCE South 89°00'12" West a distance of 367.94 feet; THENCE South 01°00'08" East 23.80 feet; THENCE South 88°59'57" West a distance of 545.65 feet; THENCE North 82°39'47" West a distance of 146.88 feet;

THENCE along the East Right-of-Way line of Interstate Highway 25 the following Three (3) courses:

THENCE North 14°27'14" West a distance of 955.31 feet;

THENCE North 00°31'59" West a distance of 1322.17 feet;

THENCE along the arc of a curve concave to the Southwest a distance of 281.14 feet, having a Radius of 5,780.00 feet, a Delta of 02°47'13" and is subtended by a Chord that bears North 01°56'53" West a distance of 281.12 feet to the North Line of said Southwest Quarter;

THENCE North 88°59'05" East along said North Line a distance of 2,252.86 feet;

THENCE South 01°04'52" East a distance of 475.69;

THENCE along the arc of a non-tangent curve concave to the Northeast a distance of 34.03 feet, having a Radius of 810.00 feet, a Delta of 02°24'25" and is subtended by a Chord that bears South 79°48'21" East a distance of 34.02 feet;

THENCE South 08°59'26" West a distance of 80.00 feet;

THENCE along the arc of a non-tangent curve concave to the Northeast a distance of 96.45 feet, having a Radius of 890.00 feet, a Delta of 06°12'32" and is subtended by a Chord that bears North 77°54'18" West a distance of 96.40 feet;

THENCE North 74°48'02" West a distance of 255.26 feet;

THENCE along the arc of a curve concave to the Southeast a distance of 1,715.82 feet, having a Radius of 705.00 feet, a Delta of 139°26'44" and is subtended by a Chord that bears South 35°28'36" West a distance of 1,322.62 feet;

THENCE South 55°45'14" West a distance of 80.00 feet;

THENCE South 55°45'04" West a distance of 320.60 feet;

THENCE along the arc of a non-tangent curve concave to the Southwest a distance of 542.58 feet, having a Radius of 1,090.00 feet, a Delta of 28°31'14" and is subtended by a Chord that bears South 24°13'34" East a distance of 536.99 feet;

THENCE North 89°25'56" East a distance of 252.70 feet;

THENCE South 00°34'30" East a distance of 283.86 feet to the POINT OF BEGINNING;

Said described Tract A contains 3,229,204 Square Feet or 74.132 Acres, more or less (±).

Together With:

### TRACT B

**COMMENCING** at the Center Quarter corner of said Section 2 and assuming the East line of the Southwest Quarter of Section 29 as bearing North 00°23'01" West being a Grid Bearing of the Colorado State Plane Coordinate System, North Zone, North American Datum 1983/2011, a distance of 2651.92 feet and with all other bearings contained herein relative thereto;

THENCE South 88°59'05" West along the North line of said Southwest Quarter a distance of 165.38; THENCE South 00°20'59" East a distance of 104.00 feet to the **POINT OF BEGINNING**;

THENCE South 00°20'59" East a distance of 104.00 feet; THENCE South 88°59'05" West a distance of 104.72 feet; THENCE North 00°20'59" West a distance of 104.00 feet; THENCE North 88°59'05" East a distance of 104.72 feet to the **POINT OF BEGINNING**;

Said described Tract B contains 10,890 Square Feet or 0.250 Acres, more or less (±).

Total Square feet of Tracts A and B is 3,240,094 Square Feet Total Acreage of Tracts A and B is 74.382 Acres.

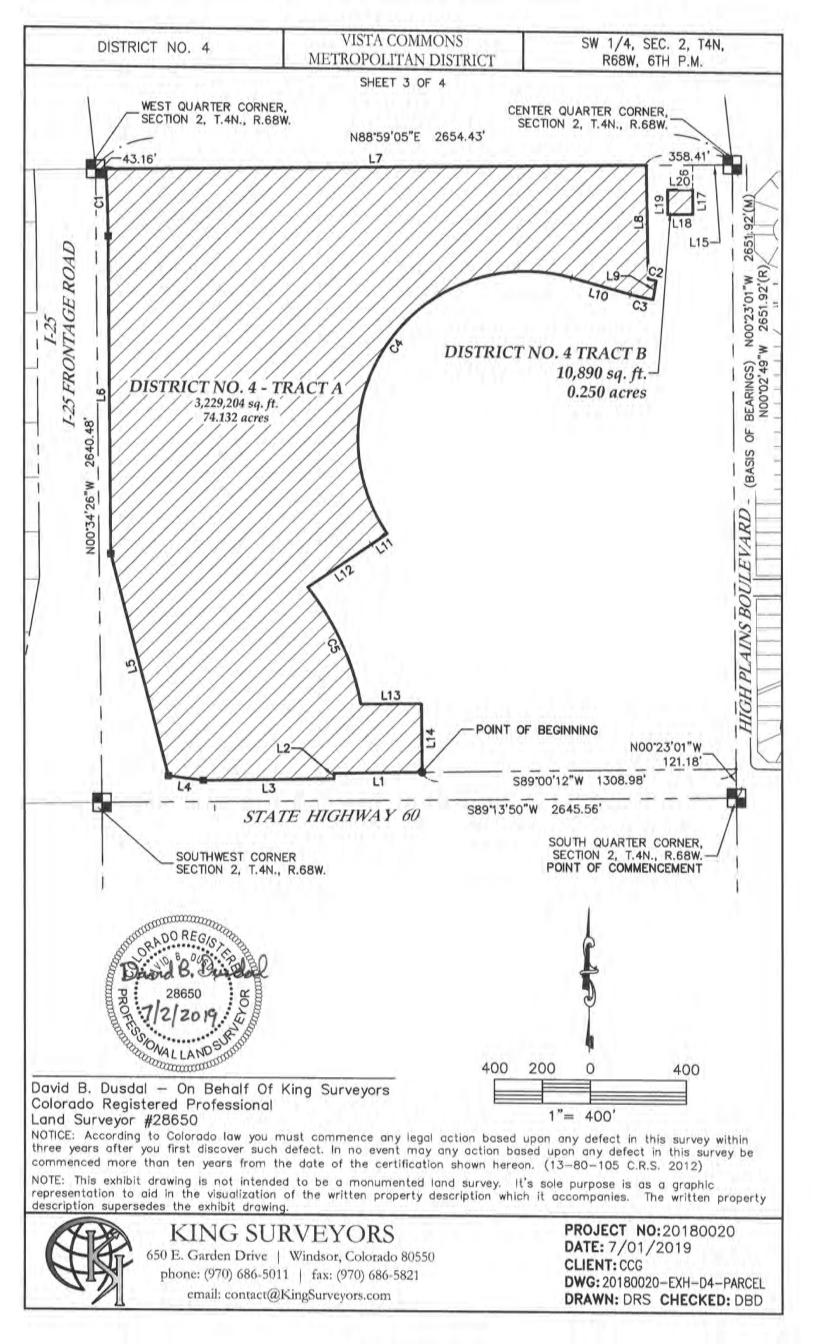
#### SURVEYORS STATEMENT

I, David B. Dusdal, a Colorado Registered Professional Land Surveyor do hereby state that this Parcel Description was prepared under my personal supervision and checking and that it is true and correct to the best of my knowledge and belief.



David B. Dusdal - On Behalf of King Surveyors Colorado Registered Professional Land Surveyor #28650

KING SURVEYORS 650 East Garden Drive Windsor, Colorado 80550 (970) 686-5011



DI	STRICT NO.	4		TA COMMO OLITAN E			SW 1/4, R68W	SEC. 2, T4N, 6TH P.M.
			S	HEET 4 OF	4			
	LINE TAB				CUR	VE TABL	E	
LINE	BEARING	LENGTH	CURVE	LENGTH	RADIUS	DELTA	CHORD	CH BEARING
L1	S89'00'12"W	367.94'	C1	281.14'	5780.00'	2'47'13"	281.12'	N01'56'53"W
L2	S01'00'08"E	23.80'	C2	34.03'	810.00'	2'24'25"	34.02'	S79'48'21"E
L3	S88*59'57"W	545.65'	C3	96.45'	890.00'	6"12'32"	96.40'	N77*54'18"W
L4	N82*39'47"W	146.88'	C4	1715.82'	705.00'	139"26'44"	1322.62'	S35'28'36"W
L5	N14*27'14"W	955.31'	C5	542.58'	1090.00'	28'31'14"	536.99'	S24"13'34"E
L6	N00"31'59"W	1322.17'						
L7	N88*59'05"E	2252.86'						
L8	S01*04'52*E	475.69'						
L9	S08'59'26"W	80.00'						
and a local	N74'48'02"W	255.26'						
L10								
L10 L11	S55'45'14"W	80.00'						
	S55'45'14"W S55'45'04"W	80.00' 320.60'						



David B. Dusdal — On Behalf Of King Surveyors Colorado Registered Professional Land Surveyor #28650



L14

L15

L16

L17

L18

L19

L20

S00"34'30"E

N88'59'05"E

S00'20'59"E

S00'20'59"E

S88'59'05"W

N00'20'59"W

N88'59'05"E

283.86'

165.38'

104.00'

104.00'

104.72

104.00'

104.72

KING SURVEYORS 650 E. Garden Drive | Windsor, Colorado 80550 phone: (970) 686-5011 | fax: (970) 686-5821 email: contact@KingSurveyors.com

NOTICE: According to Colorado law you must commence any legal action based upon any defect in this survey within three years after you first discover such defect. In no event may any action based upon any defect in this survey be commenced more than ten years from the date of the certification shown hereon. (13-80-105 C.R.S. 2012)

NOTE: This exhibit drawing is not intended to be a monumented land survey. It's sole purpose is as a graphic representation to aid in the visualization of the written property description which it accompanies. The written property description supersedes the exhibit drawing.

> PROJECT NO:20180020 DATE: 7/2/2019 CLIENT: CCG DWG: 20180020-EXH-D4-PARCEL DRAWN: MM CHECKED: DD

### EXHIBIT B

### SERVICE PLAN FOR VISTA COMMONS METROPOLITAN DISTRICT NOS. 1-4

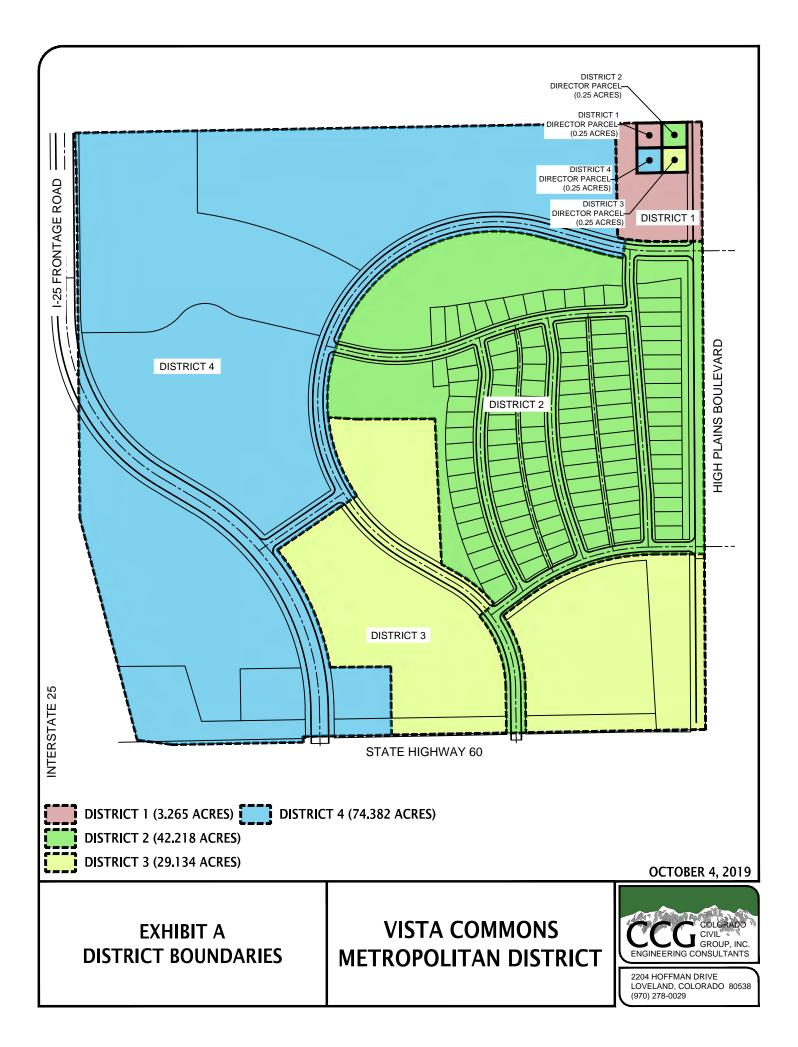
Johnstown Vicinity Map



### **EXHIBIT C-1**

### SERVICE PLAN FOR VISTA COMMONS METROPOLITAN DISTRICT NO. 1-4

District Boundary Map



### **EXHIBIT C-2**

### SERVICE PLAN FOR VISTA COMMONS METROPOLITAN DISTRICT NO. 1-4

Proofs of Ownership and Consent of Owners

Vista AG Properties, LLC 505 East 8<sup>th</sup> Avenue Yuma, Colorado 80759

> DATE FILED: April 15, 2020 2:48 PM FILING ID: 48A90EA365A59 CASE NUMBER: 2020CV30270

Town Council Town of Johnstown, Colorado 450 S Parish Ave Johnstown, CO 80534

### RE: Proposed Vista Commons Metropolitan District Nos. 1-4 (collectively, the "District")

To the Town Council of the Town of Johnstown:

Vista AG Properties, LLC constitutes all owners of the property within the initial District Boundaries, excluding rights of way and tracts dedicated to the Town, attached as Exhibit A to the proposed Service Plan for the Vista Commons Metropolitan District Nos. 1-4. The purpose of this letter is to advise that the following property owners consent to the organization of the District.


Vista AG Properties, LLC A Nebraska Limited Liability Company

L Jewa By:

STATE OF COLORADO ) ) ss. COUNTY OF ULIMA ) On this  $12^{M}$  day of August, 2019, before me, a Notary Public, personally appeared Liturce L Seward in their capacity as an authorized representative of Vista AG Properties, LLC, a Nebraska limited liability company, to me known to be the person described in and who executed the foregoing instrument, and acknowledged that he executed the same in the indicated capacity as his free act and deed.

Witness my hand and seal of office. My commission expires: 2-24-23

Notary Public



# **ONE REPORT**



To: PINNACLE CONSULTING GROUP

Date Ordered: 08-02-2019

Attn: CARLA HAWKINS Order Number 807536

Phone:

Fax:

970-669-3611 XT

County: WELD

Address: VACANT LAND - PARCEL #'S 106102000026 AND 106102000027 WELD, CO 00000

#### **LEGAL DESCRIPTION**

THE SOUTHWEST 1/4 OF SECTION 2, TOWNSHIP 4 NORTH, RANGE 68 WEST OF THE 6TH P.M., COUNTY OF WELD, STATE OF COLORADO, EXCEPT THE FOLLOWING DESCRIBED PORTIONS, (CONTINUED..) \*PLEASE SEE ATTACHED VESTING DEED FOR COMPLETE DESCRIPTION\*

#### **OWNERSHIP & ENCUMBRANCES**

**Certification Date:** 07-30-2019

**OWNERSHIP:** VISTA AG PROPERTIES, LLC, A NEBRASKA LIMITED LIABILITY COMPANY

Doc Type	<u>Doc Fee</u>	<u>Date</u>	<u>Reference#</u>
WARRANTY DEED	NA	10-04-2013	3968588
WARRANTY DEED	\$0.05	03-08-2013	3915971

#### **ENCUMBRANCES AND OTHER DOCUMENTS**

<u>ltem</u>	<u>Payable To</u>	<u>Amount</u>	<u>Date</u>	<u>Reference#</u>
MECHANIC'S LIEN	JLD INVEST LLC	\$392,619.42	04-09-19	4479837
ASSIGNMENT OF REN	BANK OF COLORADO		10-04-13	3968659
DEED OF TRUST	BANK OF COLORADO	\$3,590,000.00	10-04-13	3968658

Cust Ref#

By: JASON MCNEILL Land Title **Property Resource Specialist** Email: jamcneill@ltgc.com Phone: 970-267-5009 Fax:

This ONE REPORT is based on a limited search of the county real property the only real only is cased on a limit scaren of the county real property records and is intended for informational purposes only. The ONE REPORT does not constitute any form of warranty or guarantee of title or title insurance, and should not be used by the recipient of the ONE REPORT as the basis for more local insurance to the one report. as the basis for making any legal, investment or business decisions. The recipient of the ONE REPORT should consult legal, tax and other advisors before making any such decisions. The liability of Land Title Guarantee Company is strictly limited to (1) the recipient of the ONE REPORT, and no other person, and (2) the amount paid for the ONE REPORT.

Form OE.WEB 06/06



Prepared For: PINNACLE CONSULTING GROUP CARLA HAWKINS

Reference: VACANT LAND - PARCEL #'S 106102000026 AND 106102000027 WELD, CO 00000

Attached are the additional documents you requested:

<u>Doc Type</u>

<u>Recorded</u>

**Reception#/BookPage** 

JASON MCNEILL Land Title Property Resource Specialist Email: jamcneill@ltgc.com Phone: 970-267-5009 Fax: add.docs 807536

### EXHIBIT D

### SERVICE PLAN FOR VISTA COMMONS METROPOLITAN DISTRICT NO. 1-4

Intergovernmental Agreement between the Districts and Johnstown

#### INTERGOVERNMENTAL AGREEMENT BETWEEN

### THE TOWN OF JOHNSTOWN, COLORADO AND VISTA COMMONS METROPOLITAN DISTRICT NOS. 1-4

THIS AGREEMENT is made and entered into as of this \_\_\_\_\_ day of \_\_\_\_\_, \_\_\_\_, by and between the TOWN OF JOHNSTOWN, a home-rule municipal corporation of the State of Colorado ("Town"), and VISTA COMMONS METROPOLITAN DISTRICT NOS. 1-4, quasi-municipal corporations and political subdivisions of the State of Colorado (the "Districts"). The Town and the Districts are collectively referred to as the "Parties."

#### RECITALS

WHEREAS, the Districts were organized to provide those services and to exercise powers as are more specifically set forth in the Districts' Service Plan approved by the Town on ("Service Plan"); and

WHEREAS, the Service Plan makes reference to the execution of an intergovernmental agreement between the Town and the Districts; and

WHEREAS, unless otherwise defined herein, the capitalized terms used in this Agreement shall have the meaning set forth in the Service Plan; and

WHEREAS, the Town and the Districts have determined it to be in the best interests of their respective taxpayers, residents and property owners to enter into this Intergovernmental Agreement ("Agreement").

NOW, THEREFORE, in consideration of the covenants and mutual agreements herein contained, and for other good and valuable consideration, the receipt and sufficiency of which are hereby acknowledged, the Parties hereto agree as follows:

#### **COVENANTS AND AGREEMENTS**

1. <u>Operations and Maintenance Limitation</u>. The Districts shall only operate and maintain those Public Improvements that are not accepted for ownership, operations and maintenance by the Town or other appropriate entity in a manner consistent with the Approved Development Plan and other rules and regulations of the Town and the Town Code.

2. <u>Trails and Amenities</u>. The Districts may own, operate and maintain trails and related amenities within the Districts. All parks and trails shall be open to the general public, including Town residents who do not reside in the Districts, free of charge. Any fee imposed by the Districts for access to recreation improvements owned by the Districts, other than parks and trails, shall not result in Town residents who reside outside the Districts paying a user fee that is greater than, or otherwise disproportionate to, amounts paid by residents of the Districts and shall not result in the Districts' residents subsidizing the use by non-Districts' residents. The Districts shall be entitled to impose a reasonable administrative fee to cover additional expenses associated with use of District recreational improvements, other than parks and trails, by Town residents who do not reside in the Districts to ensure that such use is not subsidized by the Districts' residents.

3. <u>Fire Protection, Ambulance and Emergency Services Limitation</u>. The Districts shall not be authorized to plan for, design, acquire, construct, install, relocate, redevelop, finance, operate or maintain fire protection facilities or services, except pursuant to an amendment to this Agreement or a subsequent intergovernmental agreement with the Town. The authority to plan for, design, acquire, construct, install, relocate, redevelop or finance fire hydrants and related improvements installed as part of the water system shall not be limited by this provision. The Districts shall not be authorized to provide for ambulance or emergency medical services, except pursuant to an amendment to this Agreement or a subsequent intergovernmental agreement with the Town.

4. <u>Television Relay and Translation Limitation</u>. The Districts shall not be authorized to plan for, design, acquire, construct, install, relocate, redevelop, finance, operate or maintain television relay and translation facilities and services, other than for the installation of conduit as a part of a street construction project, except pursuant to an amendment to this Agreement or a subsequent intergovernmental agreement with the Town.

5. <u>Telecommunication Facilities</u>. The Districts agree that no telecommunication facilities owned, operated or otherwise allowed by the Districts shall affect the ability of the Town to expand its public safety telecommunication facilities or impair the Town's existing telecommunication facilities.

6. <u>Construction Standards Limitation</u>. The Districts shall ensure that the Public Improvements are designed and constructed in accordance with the standards and specifications of the Town and of other governmental entities having proper jurisdiction. The Districts shall obtain the Town's approval of civil engineering plans and applicable permits for construction and installation of Public Improvements prior to performing such work.

7. <u>Zoning and Land Use Requirements; Sales and Use Tax</u>. The Districts shall be subject to all of the Town's zoning, subdivision, building code and other land use requirements. The District shall not exercise any exemption from Town sales or use tax, whether directly or indirectly.

8. <u>Growth Limitations</u>. The Districts agree that the Town shall not be limited in implementing Town Council or voter approved growth limitations, even though such actions may reduce or delay development within the Districts and the realization of revenue to the Districts.

9. <u>Conveyance</u>. The Districts agree to convey to the Town, at no expense to the Town and upon written notification from the Town, any real property owned by the Districts that is necessary, in the Town's sole discretion, for any Town capital improvement projects for transportation, utilities or drainage. The Districts shall, at no expense to the Town and upon written notification from the Town, transfer to the Town all rights-of-way, fee interests and easements owned by the Districts that the Town determines are necessary for access to and operation and

maintenance of the Public Improvements to be owned, operated and maintained by the Town, consistent with an Approved Development Plan.

10. <u>Privately Placed Debt Limitation</u>. Prior to the issuance of any Privately Placed Debt, including but not limited to any Developer Debt, the Districts shall obtain the certification of an External Financial Advisor approved by the Town, in form substantially as follows:

We are [I am] an External Financial Advisor within the meaning of the Districts' Service Plan.

We [I] certify that (1) the net effective interest rate (calculated as defined in Section 32-1-103(12), C.R.S.) to be borne by [insert the designation of the Debt] does not exceed a reasonable current [tax-exempt] [taxable] interest rate, using criteria deemed appropriate by us [me] and based upon our [my] analysis of comparable high yield securities; and (2) the structure of [insert designation of the Debt], including maturities and early redemption provisions, is reasonable considering the financial circumstances of the Districts.

The Districts shall submit written notice to the Town Manager of the name of the proposed External Financial Advisor which shall either be approved or objected to by the Town within twenty (20) days of the submittal of such written notice to the Town Manager. If the Town Manager does not object to such selection within the twenty (20) day period, the Town Manager's approval shall be deemed to have been given to the District retaining the External Financial Advisor named in the written notice.

Within ten (10) days subsequent to the issuance of Privately Placed Debt, the Districts shall provide the Town with copies of the relevant Debt documents, the External Financial Advisor Certification and the Bond Counsel Opinion addressed to the Districts and the Town regarding the issuance of the Debt.

11. <u>Inclusion Limitation</u>. The Districts shall not include within their boundaries any property outside the District Boundaries without the prior approval of Town Council. The Districts shall only include within its boundaries property that has been annexed to the Town and no portion of any of the Districts shall ever consist of property not within the Town's corporate boundaries.

12. <u>Overlap Limitation</u>. The boundaries of the Districts shall not overlap unless the aggregate Debt mill levies within the overlapping Districts will not at any time exceed the lesser of the Maximum Debt Mill Levy that applies to either of the overlapping Districts.

13. <u>Debt Limitation</u>. Unless otherwise approved by separate intergovernmental agreement or an amendment to this Agreement, on or before the effective date of approval by the Town Council of a final subdivision plat for the first phase of the Residential District, the Districts shall not: (a) issue any Debt; (b) impose a mill levy for the payment of Debt by direct imposition or by transfer of funds from the operating fund to the Debt service funds; or (c) impose and collect any Development Fees, except pursuant to an amendment to this Agreement or a subsequent intergovernmental agreement with the Town.

14. <u>Maximum Debt Authorization</u>. The Districts shall not issue Debt in excess of Thirty-Nine Million Dollars (\$39,000,000). Refunded Debt, wherein the initial debt issuance counted toward the Maximum Debt Authorization, and Debt in the form of an intergovernmental agreement between one or more of the Districts shall not count against the Maximum Debt Authorization set forth herein.

15. <u>Recurring Fee Limitation</u>. The Districts may impose and collect Recurring Fees for administrative, operations and maintenance expenses and for services, programs or facilities furnished by the Districts. Any Recurring Fees for administrative, operations and maintenance expenses not specifically set forth in the Financial Plan, including a subsequent increase in such Recurring Fees, shall be subject to review and approval by the Town, either administratively or by formal action of Town Council, at the discretion of the Town Manager. If the Town does not respond to a written request for the imposition of the Recurring Fee or an increase in such Recurring Fee within forty-five (45) days of receipt of a written request from the Districts, the Town shall be deemed to have approved the ability of the Districts to impose or increase the Recurring Fee as described in the request. Any Recurring Fees imposed or increased for operation and maintenance expenses without approval as set forth herein shall constitute a material departure from the Service Plan. The revenue from a Recurring Fee shall not be used to pay for Debt.

16. <u>Monies from Other Governmental Sources</u>. The Districts shall not apply for or accept Conservation Trust Funds, Great Outdoors Colorado Funds or other funds available from or through governmental or non-profit entities for which the Town is eligible to apply, except pursuant to an amendment to this Agreement or a subsequent intergovernmental agreement with the Town. This Section shall not apply to specific ownership taxes which shall be distributed to and are a revenue source for the Districts without any limitation.

17. <u>Consolidation Limitation</u>. The Districts shall not file a request with any Court to consolidate with another Title 32 district without the prior approval of Town Council, unless such consolidation is with another Vista Commons Metropolitan District.

18. <u>Public Improvement Fee Limitation</u>. The Districts shall not collect, receive, spend or pledge to any Debt or use to pay for operations and maintenance services, any fee, assessment, tax or charge which is collected by a retailer in the Districts on the sale of goods or services by such retailer and which is measured by the sales price of such goods or services, except pursuant to an amendment to this Agreement or a subsequent intergovernmental agreement with the Town.

19. <u>Bankruptcy Limitation</u>. It is expressly intended that all of the limitations contained in this Service Plan, including, but not limited to, those pertaining to the Maximum Debt Mill Levy and the Recurring Fees, that have been established under the authority of the Town to approve a Service Plan with conditions pursuant to Section 32-1-204.5, C.R.S.:

(a) Shall not be subject to set-aside for any reason or by any court of competent jurisdiction, absent an amendment to the Service Plan; and

(b) Are, together with all other requirements of Colorado law, included in the "political or governmental powers" reserved to the State under the U.S. Bankruptcy Code (11 U.S.C.) Section 903, and are also included in the "regulatory or electoral approval necessary under applicable nonbankruptcy law" as required for confirmation of a Chapter 9 Bankruptcy Plan under Bankruptcy Code Section 943(b)(6).

The filing of any bankruptcy petition by the Districts shall constitute, simultaneously with such filing, a material departure of the express terms of this Service Plan, and thus an express violation of the approval of this Service Plan.

20. <u>Water Rights/Resources Limitation</u>. Water to satisfy the needs of the Project shall be dedicated by the Developer to the Town. The Districts shall not acquire, manage, adjudicate or develop water rights or resources except pursuant to a separate intergovernmental agreement with the Town. As the Districts intend to provide for a non-potable irrigation system, which will be owned, operated and maintained by the Districts, the Districts shall be permitted to manage the raw water for the District irrigation water system in the manner set forth in a subsequently executed intergovernmental agreement with the Town. All construction of the non-potable water system improvements shall be in accordance with Approved Development Plans with the Town and comply with Town Code.

21. <u>Eminent Domain Limitation</u>. Absent the prior written approval of the Town, the Districts shall not exercise their statutory power of eminent domain or dominant eminent domain for the purpose of condemning property outside of the Service Area. Additional approval from the Town shall not be required prior to the Districts' exercise of their statutory power of eminent domain or dominant eminent domain with respect to property within the Service Area. In no event shall the Districts exercise their statutory power of dominant eminent domain to condemn property owned by the Town.

22. <u>Covenant Enforcement and Design Review Services</u>. The Districts shall have the power, but not the obligation, to provide Covenant Enforcement and Design Review Services within the Districts in accordance with the Colorado Statutes as they are amended from time to time. The Town shall not bear any responsibility for Covenant Enforcement and Design Review Services within the boundaries of the Districts. The Town's architectural control, design review and other zoning, land use, development, design and other controls are separate requirements that must be met in addition to any similar controls or services undertaken by the Districts.

23. <u>Special Improvement Districts</u>. The District shall not be entitled to create a special improvement district pursuant to Section 32-1-1101.7, C.R.S., except pursuant to an amendment to this Agreement or a subsequent intergovernmental agreement with the Town.

24. <u>Reimbursement Agreement with Adjacent Landowners</u>. If the Districts utilize reimbursement agreements to obtain reimbursements from adjacent landowners for costs of improvements that benefit the third-party landowners, such agreements shall be done in accordance with Town Code. Any and all resulting reimbursements received for such improvement shall be used to re-pay the cost of the Public Improvement that is the subject of the reimbursement agreement or shall be deposited in the District's debt service fund and used for the

purpose of retiring Debt. The District shall maintain an accurate accounting of the funds received and disbursed pursuant to reimbursement agreements.

25. <u>Land Purchase Limitation</u>. Proceeds from the sale of Debt and other revenue of the Districts shall not be used to pay the Developer for the acquisition from the Developer of any real property, easements or other interests required to be dedicated for public use by annexation agreements, Approved Development Plans, the Town Code or other development requirements, except pursuant to an amendment to this Agreement or a subsequent intergovernmental agreement with the Town. Examples of ineligible reimbursements include, but are not limited to: the acquisition of rights of way, easements, water rights, land for public drainage, parkland, or open space, unless separate consent is given by resolution of the Town Council.

26. <u>Developer Reimbursement of Public Improvement Related Costs</u>. Prior to the reimbursement to the Developer for costs incurred in the organization of the Districts, or for funds expended on the Districts behalf related to the Public Improvements, or for the acquisition of any part of the Public Improvements, the Districts shall receive: a) the report of an engineer retained by the Districts, independent of the Developer and licensed in Colorado verifying that, in such engineer's professional opinion, the reimbursement for the costs of the Public Improvements that are the subject of the reimbursement or acquisition, including the construction costs and the soft costs, but excluding the accounting and legal fees, are, in such engineer's opinion, reasonable and are related to the provision of the Public Improvements or are related to the Districts' organization; and b) the report of an accountant retained by the Districts, independent of the Developer and licensed in Colorado verifying that, in such accountant's professional opinion, the reimbursement for the subject of the reimbursement or acquisition, are, in such accountants opinion, reasonable and related to the Public Improvements or acquisition, are, in such accountants opinion, reasonable and related to the Public Improvements or acquisition, are, in such accountants opinion, reasonable and related to the Public Improvements or acquisition, are, in such accountants opinion, reasonable and related to the Public Improvements or the Districts' organization. Upon request, the Districts shall provide the reports to the Town.

27. <u>Developer Reimbursement of Administration, Operations and Maintenance</u> <u>Related Costs</u>. Prior to the reimbursement to the Developer for costs incurred or for funds expended on behalf of the District related to the administration of the Districts or the operation and maintenance of the Public Improvements, the Districts shall receive the report of an accountant retained by the Districts, who is independent of the Developer and licensed in Colorado, verifying that, in such accountant's professional opinion, the reimbursement of the funds advanced for such administration, operations or maintenance costs, are, in such accountants opinion, receivable and related to the administration, operations or maintenance of the Districts or the Public Improvements. Upon request, the Districts shall provide the report to the Town.

28. <u>Board Meetings and Website Limitations</u>. Once an End User owns property in the Service Area, the Districts' Board meeting(s) shall be conducted within the boundaries of the Town of Johnstown. The Districts' website(s) shall include the name of the Project or a name that allows residents of the development community to readily locate the Districts online and shall also include an updated street map for those properties within the Service Area that have constructed streets that are open for public use.

29. <u>Financial Review</u>. The Town shall be permitted to conduct periodic reviews of the financial powers of the Districts in the Service Plan in the manner and form provided in

Section 32-1-1101.5, C.R.S., as amended from time to time. As provided in the statute, the Town may conduct the first financial review in fifth calendar year after the calendar year in which a special district's ballot issue to incur general obligation indebtedness was approved by its electors. After such fifth calendar year and notwithstanding the provisions of the statute, the Town may conduct the financial review at any time, by providing sixty (60) days written notice to the Districts, except that the Town may not conduct a financial review within sixty (60) months of the completion of its most recent financial review. The Town's procedures for conducting a financial review under this Paragraph, and the remedies available to the Town as a result of such financial review, shall be identical to those provided for in Section 32-1-1101.5(2), C.R.S., as amended from time to time. The Districts shall be responsible for payment of the Town consultant and legal and administrative costs associated with such review, and the Town may require a deposit of the estimated costs thereof.

30. <u>Service Plan Amendment Requirement</u>. Actions of the Districts which violate the limitations set forth in this Service Plan shall be deemed to be material modifications to this Service Plan and the Town shall be entitled to all remedies available under State and local law to enjoin such actions of the Districts, including the remedy of enjoining the issuance of additional authorized but unissued debt, until such material modification is remedied.

31. <u>Maximum Debt Mill Levy</u>. The Maximum Debt Mill Levy shall be maximum mill levy the Districts are permitted to impose for payment of Debt and includes, as appropriate, the Maximum Commercial Debt Mill Levy and the Maximum Residential Debt Mill Levy, and shall be determined as follows:

(a) <u>Maximum Commercial Debt Mill Levy</u>. The Maximum Commercial Debt Mill Levy shall be fifty (50) mills subject to a Gallagher Adjustment.

(b) <u>Maximum Residential Debt Mill Levy</u>. The Maximum Residential Debt Mill Levy shall be forty (40) mills subject to a Gallagher Adjustment.

(c) <u>Maximum Mixed-Use Debt Mill Levy</u>. If residential real property and commercial property are included within the boundaries of the same District, whether a Residential District or a Commercial District, the Maximum Residential Debt Mill Levy shall apply, provided however, if the inclusion of the residential real property and the commercial property within the same District is approved by the Town in an amendment to this Agreement or in a subsequent intergovernmental agreement along with approval of imposition of the Maximum Commercial Debt Mill Levy, the Maximum Commercial Debt Mill Levy shall apply.

32. <u>Operations and Maintenance Mill Levy</u>. The Operations and Maintenance Mill Levy shall be a mill levy the Districts are permitted to impose for payment of the Districts' administrative, operations and maintenance costs, which shall include, but not be limited to, the funding of operating reserves and sufficient ending fund balances to assure sufficient cash flow to fund expenses as they come due. The maximum Operations and Maintenance Mill Levy shall be ten (10) mills, subject to a Gallagher Adjustment, and shall at all times not exceed the maximum mill levy necessary to pay those expenses. 33. <u>Subdistricts</u>. To the extent that a District is composed of or subsequently organized into one or more subdistricts as permitted under Section 32-1-1101, C.R.S., the term "District" as used herein shall be deemed to refer to each District and to each such subdistrict separately, so that each of the subdistricts shall be treated as a separate, independent district for purposes of the application of this definition.

#### 34. <u>Mill Levy Imposition Term</u>.

(a) Developer Debt shall expire and be forgiven twenty (20) years after the date of the initial imposition by the Districts of an ad valorem property tax to pay any Debt, except as otherwise provided in an amendment of this Agreement or subsequent intergovernmental agreement with the Town approved by resolution of the Town Council. Refunding Bonds shall not be subject to this Developer Debt Mill Levy Imposition Term so long as such Refunding Bonds are not owned by the Developer or by a party related to the Developer. Developer Debt shall not have any call protection.

(b) <u>Maximum Debt Mill Levy Imposition Term</u>: In addition to the Developer Debt Mill Levy Imposition Term, a District shall not impose a levy for repayment of any and all Debt (or use the proceeds of any mill levy for repayment of Debt) on any single property developed for residential uses which exceeds forty (40) years after the year of the initial imposition of such mill levy unless a majority of the Board of the District imposing the mill levy are End Users residing in such District and have voted in favor of a refunding of a part or all of the Debt and such refunding will result in a net present value savings as set forth in Section 11-56-101, C.R.S. et seq.

35. <u>Dissolution</u>. Upon a determination of the Town Council that the purposes for which the Districts were created have been accomplished, the Districts agree to file petitions in the District Court for dissolution, pursuant to the applicable State statutes. Dissolution shall not occur until the Districts have provided for the payment or discharge of all of their outstanding indebtedness and other financial obligations as required pursuant to State statutes.

36. <u>Notices</u>. All notices, demands, requests or other communications to be sent by one party to the other hereunder or required by law shall be in writing and shall be deemed to have been validly given or served by delivery of same in person to the address or by courier delivery, via United Parcel Service or other nationally recognized overnight air courier service, or by depositing same in the United States mail, postage prepaid, addressed as follows:

To the Town:	Attn: Town Manager
	Town of Johnstown
	450 S. Parish Avenue
	Johnstown, CO 80534
	Phone: (970) 587-4664
To the Districts:	Vista Commons Metropolitan District Nos. 1-4 Attn: District Manager c/o Pinnacle Consulting Group, Inc.

	550 W. Eisenhower Blvd.
	Loveland, Colorado 80537
	Phone: 970-669-3611
	Fax: 970-669-3612
With copy to:	Spencer Fane LLP
	Attn: David S. O'Leary, Esq.
	1700 Lincoln, Suite 2000
	Denver, CO 80203

Phone: 303-839-3800 Fax: 303-839-3838

doleary@spencerfane.com

All notices, demands, requests or other communications shall be effective upon such personal delivery or one (1) business day after being deposited with United Parcel Service or other nationally recognized overnight air courier service or three (3) business days after deposit in the United States mail. By giving the other party hereto at least ten (10) days written notice thereof in accordance with the provisions hereof, each of the Parties shall have the right from time to time to change its address.

37. <u>Amendment</u>. This Agreement may be amended, modified, changed, or terminated in whole or in part only by a written agreement duly authorized and executed by the Parties hereto and without amendment to the Service Plan.

38. <u>Assignment</u>. Neither Party hereto shall assign any of its rights nor delegate any of its duties hereunder to any person or entity without having first obtained the prior written consent of the other Party, which consent will not be unreasonably withheld. Any purported assignment or delegation in violation of the provisions hereof shall be void and ineffectual.

39. <u>Default/Remedies</u>. Upon the occurrence of any event of breach or default by either Party, the non-defaulting party shall provide written notice to the other Party. The defaulting Party shall immediately proceed to cure or remedy such breach or default, and in any event, such breach or default shall be cured within fifteen (15) days after receipt of the notice. Following the cure period in the event of a breach or default of this Agreement by either Party, the non-defaulting Party shall be entitled to exercise all remedies available by law or in equity, specifically including suits for specific performance and/or monetary damages. In the event of any proceeding to enforce the terms, covenants or conditions hereof, the prevailing Party in such proceeding shall be entitled to obtain as part of its judgment or award its reasonable attorneys' fees, to the extent permitted by law.

40. <u>Governing Law and Venue</u>. This Agreement shall be governed and construed under the laws of the State of Colorado and venue shall be in the County in which the Districts are located.

41. <u>Inurement</u>. Each of the terms, covenants and conditions hereof shall be binding upon and inure to the benefit of the Parties hereto and their respective successors and assigns.

42. <u>Integration</u>. This Agreement constitutes the entire agreement between the Parties with respect to the matters addressed herein. All prior discussions and negotiations regarding the subject matter hereof are merged herein.

43. <u>Parties Interested Herein</u>. Nothing expressed or implied in this Agreement is intended or shall be construed to confer upon, or to give to, any person other than the Districts and the Town any right, remedy, or claim under or by reason of this Agreement or any covenants, terms, conditions, or provisions thereof, and all the covenants, terms, conditions, and provisions in this Agreement by and on behalf of the Districts and the Town shall be for the sole and exclusive benefit of the Districts and the Town.

44. <u>Severability</u>. If any covenant, term, condition, or provision under this Agreement shall, for any reason, be held to be invalid or unenforceable, the invalidity or unenforceability of such covenant, term, condition, or provision shall not affect any other provision contained herein, the intention being that such provisions are severable.

45. <u>Counterparts</u>. This Agreement may be executed in one or more counterparts, each of which shall constitute an original and all of which shall constitute one and the same document.

46. <u>No Liability of Town</u>. The Town has no obligation whatsoever to construct any improvements that the Districts are required to construct, or pay any debt or liability of the Districts, including any Bonds.

47. <u>Paragraph Headings</u>. Paragraph headings are inserted for convenience of reference only.

48. <u>Defined Terms</u>. Capitalized terms used herein and not otherwise defined shall have the meanings ascribed to them in the Service Plan.

VISTA COMMONS METROPOLITAN DISTRICT NOS. 1-4

By:

President

Attest:

Secretary

## TOWN OF JOHNSTOWN, COLORADO

By: Mayor

Attest:

By:		
Its:		

### EXHIBIT E

### SERVICE PLAN FOR VISTA COMMONS METROPOLITAN DISTRICT NOS. 1-4

Capital Plan

September 25, 2019



Town of Johnstown, CO 450 S Parish Avenue Johnstown, CO 80534

Re: Vista Commons Metropolitan District – Service Plan Engineers Cost Estimate Johnstown, Colorado Proj. No: 0050.0002.01

To Whom It May Concern:

Our office prepared the Service Plan Engineers Cost Estimate for the Vista Commons project located in Johnstown, Colorado. The cost estimate was prepared based on the Vista Commons Preliminary Development Plan (PDP) construction drawings. Our office prepared an itemized bid schedule for public improvements in the PDP construction drawings. This itemized bid schedule was emailed to four (4) General Contractors that regularly work in or near Johnstown, Colorado. All four (4) General Contractors submitted bid estimates for the project. Our office averaged the bid schedule unit costs to create an accurate estimate for the Vista Commons project.

In conclusion, the Service Plan Engineers Cost Estimate for the Vista Commons project is reasonable. Please let me know if you have any questions.

Sincerely,

COLORADO CIVIL GROUP, INC.

Chris E. Messersmith

Chris E. Messersmith, PE



# VISTA COMMONS METROPOLITAN DISTRICT CONCEPTUAL OPINION OF COST

				ESTI	MATED QUANT	ITIES		QUANTITY	ITITY			PROJECT COSTS	5		PROJECT
ITEM NO.	DESCRIPTION	UNITS	TOTAL PROJECT	DISTRICT 1	DISTRICT 2	DISTRICT 3	DISTRICT 4	CHECK	UNIT COST <sup>1</sup>	DISTRICT 1	DISTRICT 2	DISTRICT 3	DISTRICT 4	TOTAL PROJECT	COST CHECK
А	GRADING & EARTHWORK														
1	CLEARING AND GRUBBING	ACRE	145.3	3.3	40.1	27.8	74.1	YES	\$1,000.00	\$3,300.00	\$40,100.00	\$27,800.00	\$74,100.00	\$145,300.00	YES
2	EROSION CONTROL (1.25% ±)	LS	1	1	1	1	1	N/A	VARIES	\$5,250.00	\$122,000.00	\$46,000.00	\$126,000.00	\$299,250.00	N/A
3	STRIP & STOCKPILE TOPSOIL (4")	CY	78,139	1,775	21,565	14,950	39,849	YES	\$2.75	\$4,880.33	\$59,303.44	\$41,113.11	\$109,585.67	\$214,882.56	YES
4	REPLACE TOPSOIL (4")	CY	78,139	1,775	21,565	14,950	39,849	YES	\$3.75	\$6,655.00	\$80,868.33	\$56,063.33	\$149,435.00	\$293,021.67	YES
5	UNCLASSIFIED EXCAVATION (CUT), PLACEMENT & COMPACTION	СҮ	205,790	4,674	56,794	39,373	104,949	YES	\$6.00	\$28,042.96	\$340,764.45	\$236,240.69	\$629,691.91	\$1,234,740.00	YES
	GRADING & EARTHWORK SUBTOTAL									\$48,128.29	\$643,036.22	\$407,217.13	\$1,088,812.57	\$2,187,194.22	
В	WATER SYSTEM														
1	6" PVC WATER LINE	LF	540	0	280	60	200	YES	\$90.00	\$0.00	\$25,200.00	\$5,400.00	\$18,000.00	\$48,600.00	YES
2	8" PVC WATER LINE	LF	9,617	0	6,263	741	2,613	YES	\$85.00	\$0.00	\$532,355.00	\$62,985.00	\$222,105.00	\$817,445.00	YES
3	12" PVC WATER LINE	LF	4,005	0	852	510	2,643	YES	\$127.50	\$0.00	\$108,630.00	\$65,025.00	\$336,982.50	\$510,637.50	YES
4	8"x6" MRJ TEE	EA	27	0	14	3	10	YES	\$775.00	\$0.00	\$10,850.00	\$2,325.00	\$7,750.00	\$20,925.00	YES
5	8"x8" MRJ TEE	EA	9	0	7	0	2	YES	\$1,150.00	\$0.00	\$8,050.00	\$0.00	\$2,300.00	\$10,350.00	YES
6	12"x8" MRJ TEE	EA	2	0	1	0	1	YES	\$1,725.00	\$0.00	\$1,725.00	\$0.00	\$1,725.00	\$3,450.00	YES
7	20"x12" WET-TAP - 12" GTV	EA	1	0	0	0	1	YES	\$9,800.00	\$0.00	\$0.00	\$0.00	\$9,800.00	\$9,800.00	YES
8	20"x8" WET-TAP - 8" GTV	EA	2	0	1	0	1	YES	\$9,000.00	\$0.00	\$9,000.00	\$0.00	\$9,000.00	\$18,000.00	YES
9	6" MRJ GTV	EA	27	0	14	3	10	YES	\$1,600.00	\$0.00	\$22,400.00	\$4,800.00	\$16,000.00	\$43,200.00	YES
10	8" MRJ GTV	EA	29	0	22	0	7	YES	\$2,175.00	\$0.00	\$47,850.00	\$0.00	\$15,225.00	\$63,075.00	YES
11	12" MRJ GTV	EA	4	0	2	0	2	YES	\$3,275.00	\$0.00	\$6,550.00	\$0.00	\$6,550.00	\$13,100.00	YES
12	AIR-VAC VAULT	EA	2	0	0	0	2	YES	\$6,000.00	\$0.00	\$0.00	\$0.00	\$12,000.00	\$12,000.00	YES
13	FIRE HYDRANT ASSEMBLY	EA	27	0	14	3	10	YES	\$5,750.00	\$0.00	\$80,500.00	\$17,250.00	\$57,500.00	\$155,250.00	YES
14	RESIDENTIAL WATER SERVICE	EA	109	0	109	0	0	YES	\$3,100.00	\$0.00	\$337,900.00	\$0.00	\$0.00	\$337,900.00	YES
15	MULTI-FAMILY WATER SERVICE (CONCEPTUAL)	EA	3	0	3	0	0	YES	\$62,000.00	\$0.00	\$186,000.00	\$0.00	\$0.00	\$186,000.00	YES
16	COMMERCIAL WATER SERVICE (CONCEPTUAL)	EA	14	0	0	7	7	YES	\$62,000.00	\$0.00	\$0.00	\$434,000.00	\$434,000.00	\$868,000.00	YES
	WATER SYSTEM SUBTOTAL									\$0.00	\$1,377,010.00	\$591,785.00	\$1,148,937.50	\$3,117,732.50	
С	NON-POTABLE WATER SYSTEM														
1	8" PVC WATER LINE	LF	12,320	0	6,610	741	4,969	YES	\$85.00	\$0.00	\$561,850.00	\$62,985.00	\$422,365.00	\$1,047,200.00	YES
2	8"x8" MRJ TEE	EA	11	0	8		3	YES	\$1,150.00	\$0.00	\$9,200.00	\$0.00	\$3,450.00	\$12,650.00	YES
3	8" MRJ GTV	EA	33	0	24	0	9	YES	\$2,175.00	\$0.00	\$52,200.00	\$0.00	\$19,575.00	\$71,775.00	YES
4	RESIDENTIAL IRRIGATION SERVICE	EA	109	0	109	0	0	YES	\$3,100.00	\$0.00	\$337,900.00	\$0.00	\$0.00	\$337,900.00	YES
5	MULTI-FAMILY/COMMERCIAL IRRIGATION SERVICE (ESTIMATE)	EA	12	0	0	6	6	YES	\$62,000.00	\$0.00	\$0.00	\$372,000.00	\$372,000.00	\$744,000.00	YES
6	RESERVOIR, PUMP STATION, AND WATER RIGHTS (ESTIMATE)	LS	1	1	1	1	1	N/A	\$2,000,000.00	\$0.00	\$666,666.67	\$666,666.67	\$666,666.67	\$2,000,000.00	YES
	NON-POTABLE WATER SYSTEM SUBTOTAL									\$0.00	\$1,627,816.67	\$1,101,651.67	\$1,484,056.67	\$4,213,525.00	
	SANITARY SEWER INSTALLATION														
1	10" PVC SANITARY SEWER LINE	LF	2,559	0	1,491	643	425	YES	\$115.00	\$0.00	\$171,465.00	\$73,945.00	\$48,875.00	\$294,285.00	YES
2	8" PVC SANITARY SEWER LINE	LF	7,001	0	3,836	341	2,824	YES	\$90.00	\$0.00	\$345,240.00	\$30,690.00	\$254,160.00	\$630,090.00	YES
3	48" MANHOLE	EA	32	0	19	4	9	YES	\$4,900.00	\$0.00	\$93,100.00	\$19,600.00	\$44,100.00	\$156,800.00	YES
4	4" SANITARY SEWER SERVICES	EA	109	0	109	0	0	YES	\$3,500.00	\$0.00	\$381,500.00	\$0.00	\$0.00	\$381,500.00	YES
5	MULTI-FAMILY/COMMERCIAL SS SERVICES (ESTIMATE)	EA	17	0	3	7	7	YES	\$7,000.00	\$0.00	\$21,000.00	\$49,000.00	\$49,000.00	\$119,000.00	YES
6	CITY OF JOHNSTOWN REGIONAL SANITARY SEWER FEE <sup>3</sup>	SFE	1,115	0	115	566	434	YES	\$9,500.00	\$0.00	\$1,092,500.00	\$5,377,000.00	\$4,123,000.00	\$10,592,500.00	YES
	SANITARY SEWER SUBTOTAL									\$0.00	\$2,104,805.00	\$5,550,235.00	\$4,519,135.00	\$12,174,175.00	



# VISTA COMMONS METROPOLITAN DISTRICT CONCEPTUAL OPINION OF COST

		ESTIMATED QUANTITIES								PROJECT COSTS					
ITEM NO.	DESCRIPTION	UNITS	TOTAL PROJECT	DISTRICT 1	DISTRICT 2	DISTRICT 3	DISTRICT 4	QUANTITY CHECK	UNIT COST <sup>1</sup>	DISTRICT 1	DISTRICT 2	DISTRICT 3	DISTRICT 4	TOTAL PROJECT	PROJECT COST CHECK
F	STORM DRAINAGE														
1	DETENTION POND EXCAVATION	СҮ	39,688	6,292	11,132	8,873	13,391	YES	\$5.00	\$31,460.00	\$55,660.00	\$44,365.00	\$66,955.00	\$198,440.00	YES
2	24" STORM	LF	1,379	0	461	838	80	YES	\$95.00	\$0.00	\$43,795.00	\$79,610.00	\$7,600.00	\$131,005.00	YES
3	36" STORM	LF	3,303	0	1,553	750	1,000	YES	\$130.00	\$0.00	\$201,890.00	\$97,500.00	\$130,000.00	\$429,390.00	YES
4	48" STORM	LF	2,040	0	100	0	1,940	YES	\$175.00	\$0.00	\$17,500.00	\$0.00	\$339,500.00	\$357,000.00	YES
5	BOX CULVERT	LF	270	0	120	0	150	YES	\$950.00	\$0.00	\$114,000.00	\$0.00	\$142,500.00	\$256,500.00	YES
6	BOX CULVERT WINGWALLS	EA	4	0	2		2	YES	\$15,000.00	\$0.00	\$30,000.00	\$0.00	\$30,000.00	\$60,000.00	YES
7	DETENTION POND OUTLET STURCTURE	EA	4	1	1	1	1	YES	\$17,500.00	\$17,500.00	\$17,500.00	\$17,500.00	\$17,500.00	\$70,000.00	YES
8	10' TYPE R INLET	EA	20	0	12	0	8	YES	\$9,750.00	\$0.00	\$117,000.00	\$0.00	\$78,000.00	\$195,000.00	YES
9	60" MANHOLE	EA	14	0	8	3	3	YES	\$6,125.00	\$0.00	\$49,000.00	\$18,375.00	\$18,375.00	\$85,750.00	YES
10	72" MANHOLE	EA	7	0	0	0	7	YES	\$7,350.00	\$0.00	\$0.00	\$0.00	\$51,450.00	\$51,450.00	YES
	STORM DRAINAGE SUBTOTAL									\$48,960.00	\$646,345.00	\$257,350.00	\$881,880.00	\$1,834,535.00	
G	STREET IMPROVEMENTS														
1	STATE HIGHWAY 60 - MAJOR ARTERIAL - NORTH HALF	LF	2,500	0	0	1,305	1,195	YES	\$670.02	\$0.00	\$0.00	\$874,376.10	\$800,673.90	\$1,675,050.00	YES
2	HIGH PLAINS BOULEVARD - MAJOR ARTERIAL - WEST HALF	LF	2,615	0	1,769	846	0	YES	\$617.18	\$0.00	\$1,091,791.42	\$522,134.28	\$0.00	\$1,613,925.70	YES
3	I-25 FRONTAGE ROAD - MINOR ARTERIAL - FULL SECTION	LF	3,006	0			3,006	YES	\$1,124.83	\$0.00	\$0.00	\$0.00	\$3,381,238.98	\$3,381,238.98	YES
4	INTERNAL STREET - MAJOR COLLECTOR - FULL SECTION	LF	4,274	0	947	740	2,587	YES	\$792.52	\$0.00	\$750,516.44	\$586,464.80	\$2,050,249.24	\$3,387,230.48	YES
5	INTERNAL STREET - MINOR COLLECTOR - FULL SECTION	LF	962	0	962	0	0	YES	\$521.16	\$0.00	\$501,355.92	\$0.00	\$0.00	\$501,355.92	YES
6	INTERNAL STREET - LOCAL STREET - FULL SECTION	LF	4,664	0	4,664	0	0	YES	\$376.90	\$0.00	\$1,757,861.60	\$0.00	\$0.00	\$1,757,861.60	YES
7	INTERNAL STREET - ALLEY - FULL SECTION	LF	2,047	0	2,047	0	0	YES	\$147.20	\$0.00	\$301,318.40	\$0.00	\$0.00	\$301,318.40	YES
8	STREET LIGHTS	EA	45	0	21	7	17	YES	\$2,500.00	\$0.00	\$52,500.00	\$17,500.00	\$42,500.00	\$112,500.00	YES
9	TRAFFIC SIGNALS	EA	2	0	0	1	1	YES	\$350,000.00	\$0.00	\$0.00	\$350,000.00	\$350,000.00	\$700,000.00	YES
10	TRAFFIC CONTROL, SIGNAGE, PAVEMENT MARKINGS	LS	1	1	1	1	1	N/A	N/A	\$5,250.00	\$122,000.00	\$46,000.00	\$126,000.00	\$299,250.00	N/A
11	UTILITY SLEEVES (CROSSINGS)	EA	15	0	11	0	4	YES	\$5,000.00	\$0.00	\$55,000.00	\$0.00	\$20,000.00	\$75,000.00	YES
	STREET IMPROVEMENTS SUBTOTAL									\$5,250.00	\$4,632,343.78	\$2,396,475.18	\$6,770,662.12	\$13,804,731.08	
Н	LANDSCAPING														
1	NON-IRRIGATED LANDSCAPE AREAS	SF	621,520	0	0		621,520	YES	\$0.06	\$0.00	\$0.00	\$0.00	\$37,291.20	\$37,291.20	YES
2	IRRIGATED LANDSCAPE AREAS	SF	394,620	0	49,312	206,570	138,738	YES	\$6.10	\$0.00	\$300,803.20	\$1,260,077.00	\$846,301.80	\$2,407,182.00	YES
3	50/50 LANDSCAPE AREAS	SF	590,146	144,702	445,444	0	0	YES	\$3.08	\$445,682.16	\$1,371,967.52	\$0.00	\$0.00	\$1,817,649.68	YES
4	GATEWAY FEATURE	EA	1	0	0	0	1	YES	\$500,000.00	\$0.00	\$0.00	\$0.00	\$500,000.00	\$500,000.00	YES
	LANDSCAPING SUBTOTAL									\$445,682.16	\$1,672,770.72	\$1,260,077.00	\$1,383,593.00	\$4,762,122.88	
1	OFFSITE AND OTHER UTILITIES														
1	OFFSITE WET UTILITIES (PENDING DESIGN)	LS	1	0	1	1	1	N/A	\$1,750,000.00	\$0.00	\$583,333.33	\$583,333.33	\$583,333.33	\$1,750,000.00	YES
2	DRY UTILITIES (5%±)	LS	1	1	1	1	1	N/A	N/A	\$0.00	\$903,000.00	\$366,450.00	\$840,200.00	\$2,109,650.00	N/A
	OFFSITE AND OTHER UTILITIES SUBTOTAL									\$0.00	\$1,486,333.33	\$949,783.33	\$1,423,533.33	\$3,859,650.00	
J	PARK AND RECREATION AMENITIES														
1	REGIONAL PARK AND RECREATION FACILITY	LS	1	0	0	0	1	YES	\$2,000,000.00	\$0.00	\$0.00	\$0.00	\$2,000,000.00	\$2,000,000.00	YES
2	LOCAL POOL FACILITY <sup>2</sup>	LS	1	0	0	1	0	YES	\$1,500,000.00	\$0.00	\$0.00	\$1,500,000.00	\$0.00	\$1,500,000.00	YES
3	POTENTIAL REGIONAL TRAIL SYSTEM	LS	1	0	1	1	1	N/A	\$500,000.00	\$0.00	\$166,666.67	\$166,666.67	\$166,666.67	\$500,000.00	YES
	PARK AND RECREATION AMENITIES SUBTOTAL									\$0.00	\$166,666.67	\$1,666,666.67	\$2,166,666.67	\$4,000,000.00	

# VISTA COMMONS METROPOLITAN DISTRICT **CONCEPTUAL OPINION OF COST**



DESCRIPTION			ESTII	MATED QUAN	TITIES		QUANTITY		PROJECT COSTS					
	UNITS	TOTAL PROJECT	DISTRICT 1	DISTRICT 2	DISTRICT 3	DISTRICT 4	CHECK	UNIT COST <sup>1</sup>	DISTRICT 1	DISTRICT 2	DISTRICT 3	DISTRICT 4	TOTAL PROJECT	PROJECT COST CHECK
TE IMPROVEMENTS														
RESIDENTIAL FENCING (PERIMETER)	LF	3,320	0	3,320	0	0	YES	\$40.00	\$0.00	\$132,800.00	\$0.00	\$0.00	\$132,800.00	YES
PARKING LOTS (PENDING DESIGN)	SF	504,846	0	0	181,926	322,920	YES	\$4.00	\$0.00	\$0.00	\$727,704.00	\$1,291,680.00	\$2,019,384.00	YES
SITE IMPROVEMENTS SUBTOTAL									\$0.00	\$132,800.00	\$727,704.00	\$1,291,680.00	\$2,152,184.00	
IN BOLD HAVE BEEN UPDATED														
TE, COSTS TO BE DETERMINED BY ACTUAL CONSTRUCTION COSTS					DIRECT CONS	TRUCTION CO	STS SUBTOTAL		\$548,020.45	\$14,489,927.39	\$14,908,944.98	\$22,158,956.86	\$52,105,849.68	
NSTOWN REGIONAL SANITARY SEWER FEE ADDED (4-OCT-19)				ENGINE	ERING DESIGN	AND ADMINIS	TRATION (7%)		\$38,361.43	\$1,014,294.92	\$1,043,626.15	\$1,551,126.98	\$3,647,409.48	
R P.	E IMPROVEMENTS ESIDENTIAL FENCING (PERIMETER) ARKING LOTS (PENDING DESIGN) SITE IMPROVEMENTS SUBTOTAL N BOLD HAVE BEEN UPDATED E, COSTS TO BE DETERMINED BY ACTUAL CONSTRUCTION COSTS	E IMPROVEMENTS ESIDENTIAL FENCING (PERIMETER) LF ARKING LOTS (PENDING DESIGN) SITE IMPROVEMENTS SUBTOTAL N BOLD HAVE BEEN UPDATED E, COSTS TO BE DETERMINED BY ACTUAL CONSTRUCTION COSTS	E IMPROVEMENTS ESIDENTIAL FENCING (PERIMETER) ARKING LOTS (PENDING DESIGN) SF 504,846 SITE IMPROVEMENTS SUBTOTAL N BOLD HAVE BEEN UPDATED E, COSTS TO BE DETERMINED BY ACTUAL CONSTRUCTION COSTS	Improvements     District 1       ESIDENTIAL FENCING (PERIMETER)     LF     3,320     0       ARKING LOTS (PENDING DESIGN)     SF     504,846     0       SITE IMPROVEMENTS SUBTOTAL     Improvements     Improvements     Improvements       N BOLD HAVE BEEN UPDATED     FE, COSTS TO BE DETERMINED BY ACTUAL CONSTRUCTION COSTS     STOWN REGIONAL SANITARY SEWER FEE ADDED (4-OCT-19)     Improvements	PROJECTDISTRICT 1DISTRICT 2E IMPROVEMENTSImage: Construction of the second	PROJECTDISTRICT 1DISTRICT 2DISTRICT 3E IMPROVEMENTSImage: Strict 1DISTRICT 2DISTRICT 3E SIDENTIAL FENCING (PERIMETER)LF3,32003,3200ARKING LOTS (PENDING DESIGN)SF504,84600181,926SITE IMPROVEMENTS SUBTOTALImage: Strict 1Image: Strict 1 <td>PROJECTDISTRICT 1DISTRICT 2DISTRICT 3DISTRICT 4E IMPROVEMENTSImage: Strict 1Image: Strict 2Image: Strict 3Image: Strict 4E SIDENTIAL FENCING (PERIMETER)LF3,32003,32000ARKING LOTS (PENDING DESIGN)SF504,84600181,926322,920SITE IMPROVEMENTS SUBTOTALImage: Strict 3Image: Strict 4Image: Strict 4Image: Strict 4N BOLD HAVE BEEN UPDATEDImage: Strict 4Image: Strict 4Image: Strict 4Image: Strict 4FE, COSTS TO BE DETERMINED BY ACTUAL CONSTRUCTION COSTSImage: Strict 4Image: Strict 4Image: Strict 4STOWN REGIONAL SANITARY SEWER FEE ADDED (4-OCT-19)Image: Strict 4Image: Strict 4Image: Strict 4</td> <td>PROJECTDISTRICT 1DISTRICT 2DISTRICT 3DISTRICT 4CHECKE IMPROVEMENTSImage: Constant of the state of t</td> <td>PROJECTDISTRICT 1DISTRICT 2DISTRICT 3DISTRICT 4CHECKE IMPROVEMENTSImage: Construction of the state of the state</td> <td>PROJECTDISTRICT 1DISTRICT 2DISTRICT 3DISTRICT 4CHECKDISTRICT 1E IMPROVEMENTSImage: Construction constru</td> <td>PROJECTDISTRICT 1DISTRICT 2DISTRICT 3DISTRICT 3DISTRICT 4CHECKDISTRICT 1DISTRICT 1DISTRICT 2E IMPROVEMENTSImage: Construction (PERIMETER)Image: Construct</td> <td>PROJECTDISTRICT 1DISTRICT 2DISTRICT 2DISTRICT 4CHECKDISTRICT 1DISTRICT 1DISTRICT 2DISTRICT 3E IMPROVEMENTSImage: State of the st</td> <td>PROJECTDISTRICT 1DISTRICT 2DISTRICT 2DISTRICT 3DISTRICT 4CHECKDISTRICT 1DISTRICT 2DISTRICT 3DISTRICT 3DISTRICT 4E IMPROVEMENTSImage: Construction (PERIMETER)Image: Constructio</td> <td>PROJECTDISTRICT 1DISTRICT 2DISTRICT 2DISTRICT 3DISTRICT 4CHECKDISTRICT 1DISTRICT 1DISTRICT 3DISTRICT 3DISTRICT 4CHECKE IMPROVEMENTSImage: Construction (PERIMETER)Image: Construction (PERIMETER)Imag</td>	PROJECTDISTRICT 1DISTRICT 2DISTRICT 3DISTRICT 4E IMPROVEMENTSImage: Strict 1Image: Strict 2Image: Strict 3Image: Strict 4E SIDENTIAL FENCING (PERIMETER)LF3,32003,32000ARKING LOTS (PENDING DESIGN)SF504,84600181,926322,920SITE IMPROVEMENTS SUBTOTALImage: Strict 3Image: Strict 4Image: Strict 4Image: Strict 4N BOLD HAVE BEEN UPDATEDImage: Strict 4Image: Strict 4Image: Strict 4Image: Strict 4FE, COSTS TO BE DETERMINED BY ACTUAL CONSTRUCTION COSTSImage: Strict 4Image: Strict 4Image: Strict 4STOWN REGIONAL SANITARY SEWER FEE ADDED (4-OCT-19)Image: Strict 4Image: Strict 4Image: Strict 4	PROJECTDISTRICT 1DISTRICT 2DISTRICT 3DISTRICT 4CHECKE IMPROVEMENTSImage: Constant of the state of t	PROJECTDISTRICT 1DISTRICT 2DISTRICT 3DISTRICT 4CHECKE IMPROVEMENTSImage: Construction of the state	PROJECTDISTRICT 1DISTRICT 2DISTRICT 3DISTRICT 4CHECKDISTRICT 1E IMPROVEMENTSImage: Construction constru	PROJECTDISTRICT 1DISTRICT 2DISTRICT 3DISTRICT 3DISTRICT 4CHECKDISTRICT 1DISTRICT 1DISTRICT 2E IMPROVEMENTSImage: Construction (PERIMETER)Image: Construct	PROJECTDISTRICT 1DISTRICT 2DISTRICT 2DISTRICT 4CHECKDISTRICT 1DISTRICT 1DISTRICT 2DISTRICT 3E IMPROVEMENTSImage: State of the st	PROJECTDISTRICT 1DISTRICT 2DISTRICT 2DISTRICT 3DISTRICT 4CHECKDISTRICT 1DISTRICT 2DISTRICT 3DISTRICT 3DISTRICT 4E IMPROVEMENTSImage: Construction (PERIMETER)Image: Constructio	PROJECTDISTRICT 1DISTRICT 2DISTRICT 2DISTRICT 3DISTRICT 4CHECKDISTRICT 1DISTRICT 1DISTRICT 3DISTRICT 3DISTRICT 4CHECKE IMPROVEMENTSImage: Construction (PERIMETER)Image: Construction (PERIMETER)Imag

**CONSTRUCTION MANAGEMENT AND ADMINISTRATION (8%)** \$43,841.64 \$1,159,194.19 \$2 **GEOTECHNICAL ENGINEER/MATERIALS TESTING (3%)** \$16,440.61 \$434,697.82 **CONSTRUCTION CONTINGENCY (10%)** \$54,802.05 \$1,448,992.74 \$

PROJECT TOTAL

\$1,192,715.60	\$1,772,716.55	\$4,168,467.97
\$447,268.35	\$664,768.71	\$1,563,175.49
\$1,490,894.50	\$2,215,895.69	\$5,210,584.97

\$701,466.18 \$18,547,107.06 \$19,083,449.57 \$28,363,464.78 \$66,695,487.59



		CONCEPUTAL PROJECT COSTS PER YEAR											
ITEM NO.	DESCRIPTION	1	2	3	4	5	6	7	8	9	10		
А	GRADING & EARTHWORK												
1	CLEARING AND GRUBBING	\$43,400.00		\$3,705.00	\$27,800.00				\$70,395.00				
2	EROSION CONTROL (1.25% ±)	\$127,250.00		\$6,300.00	\$46,000.00				\$119,700.00				
3	STRIP & STOCKPILE TOPSOIL (4")	\$64,183.78		\$5,479.28	\$41,113.11				\$104,106.38				
4	REPLACE TOPSOIL (4")	\$87,523.33		\$7,471.75	\$56,063.33				\$141,963.25				
5	UNCLASSIFIED EXCAVATION (CUT), PLACEMENT & COMPACTION	\$368,807.41		\$31,484.60	\$236,240.69				\$598,207.31				
	GRADING & EARTHWORK SUBTOTAL	\$691,164.52	\$0.00	\$54,440.63	\$407,217.13	\$0.00	\$0.00	\$0.00	\$1,034,371.94	\$0.00	\$0.00		
В	WATER SYSTEM												
1	6" PVC WATER LINE	\$0.00	\$8,400.00	\$8,400.00	\$9,000.00	\$600.00	\$600.00	\$600.00	\$1,984.62	\$1,984.62	\$1,984.62		
2	8" PVC WATER LINE	\$0.00	\$177,451.67	\$177,451.67	\$184,450.00	\$6,998.33	\$6,998.33	\$6,998.33	\$24,083.33	\$24,083.33	\$24,083.33		
3	12" PVC WATER LINE	\$0.00	\$36,210.00	\$36,210.00	\$43,435.00	\$7,225.00	\$7,225.00	\$7,225.00	\$33,146.73	\$33,146.73	\$33,146.73		
4	8"x6" MRJ TEE	\$0.00	\$3,616.67	\$3,616.67	\$3,875.00	\$258.33	\$258.33	\$258.33	\$854.49	\$854.49	\$854.49		
5	8"x8" MRJ TEE	\$0.00	\$2,683.33	\$2,683.33	\$2,683.33	\$0.00	\$0.00	\$0.00	\$176.92	\$176.92	\$176.92		
6	12"x8" MRJ TEE	\$0.00	\$575.00	\$575.00	\$575.00	\$0.00	\$0.00	\$0.00	\$132.69	\$132.69	\$132.69		
7	20"x12" WET-TAP - 12" GTV	\$0.00	\$0.00	\$0.00	\$0.00	\$0.00	\$0.00	\$0.00	\$753.85	\$753.85	\$753.85		
8	20"x8" WET-TAP - 8" GTV	\$0.00	\$3,000.00	\$3,000.00	\$3,000.00	\$0.00	\$0.00	\$0.00	\$692.31	\$692.31	\$692.31		
9	6" MRJ GTV	\$0.00	\$7,466.67	\$7,466.67	\$8,000.00	\$533.33	\$533.33	\$533.33	\$1,764.10	\$1,764.10	\$1,764.10		
10	8" MRJ GTV	\$0.00	\$15,950.00	\$15,950.00	\$15,950.00	\$0.00	\$0.00	\$0.00	\$1,171.15	\$1,171.15	\$1,171.15		
11	12" MRJ GTV	\$0.00	\$2,183.33	\$2,183.33	\$2,183.33	\$0.00	\$0.00	\$0.00	\$503.85	\$503.85	\$503.85		
12	AIR-VAC VAULT	\$0.00	\$0.00	\$0.00	\$0.00	\$0.00	\$0.00	\$0.00	\$923.08	\$923.08	\$923.08		
13	FIRE HYDRANT ASSEMBLY	\$0.00	\$26,833.33	\$26,833.33	\$28,750.00	\$1,916.67	\$1,916.67	\$1,916.67	\$6,339.74	\$6,339.74	\$6,339.74		
14	RESIDENTIAL WATER SERVICE	\$0.00	\$112,633.33	\$112,633.33	\$112,633.33	\$0.00	\$0.00	\$0.00	\$0.00	\$0.00	\$0.00		
15	MULTI-FAMILY WATER SERVICE (CONCEPTUAL)	\$0.00	\$62,000.00	\$62,000.00	\$62,000.00	\$0.00	\$0.00	\$0.00	\$0.00	\$0.00	\$0.00		
16	COMMERCIAL WATER SERVICE (CONCEPTUAL)	\$0.00	\$0.00	\$0.00	\$48,222.22	\$48,222.22	\$48,222.22	\$48,222.22	\$81,606.84	\$81,606.84	\$81,606.84		
	WATER SYSTEM SUBTOTAL	\$0.00	\$459,003.33	\$459,003.33	\$524,757.22	\$65,753.89	\$65,753.89	\$65,753.89	\$154,133.70	\$154,133.70	\$154,133.70		
С	NON-POTABLE WATER SYSTEM												
1	8" PVC WATER LINE	\$0.00	\$187,283.33	\$187,283.33	\$194,281.67	\$6,998.33	\$6,998.33	\$6,998.33	\$39,487.95	\$39,487.95	\$39,487.95		
2	8"x8" MRJ TEE	\$0.00	\$3,066.67	\$3,066.67	\$3,066.67	\$0.00	\$0.00	\$0.00	\$265.38	\$265.38	\$265.38		
3	8" MRJ GTV	\$0.00	\$17,400.00	\$17,400.00	\$17,400.00	\$0.00	\$0.00	\$0.00	\$1,505.77	\$1,505.77	\$1,505.77		
4	RESIDENTIAL IRRIGATION SERVICE	\$0.00	\$112,633.33	\$112,633.33	\$112,633.33	\$0.00	\$0.00	\$0.00	\$0.00	\$0.00	\$0.00		
5	MULTI-FAMILY/COMMERCIAL IRRIGATION SERVICE (ESTIMATE)	\$0.00	\$0.00	\$0.00	\$41,333.33	\$41,333.33	\$41,333.33	\$41,333.33	\$69,948.72	\$69,948.72	\$69,948.72		
6	RESERVOIR, PUMP STATION, AND WATER RIGHTS (ESTIMATE)	\$0.00	\$222,222.22	\$222,222.22	\$296,296.30	\$74,074.07	\$74,074.07	\$74,074.07	\$125,356.13	\$125,356.13	\$125,356.13		
	NON-POTABLE WATER SYSTEM SUBTOTAL	\$0.00	\$542,605.56	\$542,605.56	\$665,011.30	\$122,405.74	\$122,405.74	\$122,405.74	\$236,563.95	\$236,563.95	\$236,563.95		
D	SANITARY SEWER INSTALLATION												
1	10" PVC SANITARY SEWER LINE	\$85,732.50	\$85,732.50	\$48,875.00	\$73,945.00				\$0.00				
2	8" PVC SANITARY SEWER LINE	\$172,620.00	\$172,620.00	\$127,080.00	\$30,690.00				\$127,080.00				
3	48" MANHOLE	\$46,550.00	\$46,550.00	\$9,800.00	\$19,600.00				\$34,300.00				
4	4" SANITARY SEWER SERVICES	\$190,750.00	\$190,750.00	\$0.00	\$0.00				\$0.00				
5	MULTI-FAMILY/COMMERCIAL SS SERVICES (ESTIMATE)	\$10,500.00	\$10,500.00	\$14,000.00	\$49,000.00				\$35,000.00				
6	CITY OF JOHNSTOWN REGIONAL SANITARY SEWER FEE	\$546,250.00	\$546,250.00	\$527,777.78	\$527,777.78	\$527,777.78	\$527,777.78	\$527,777.78	\$527,777.78	\$527,777.78	\$527,777.78		
	SANITARY SEWER SUBTOTAL	\$1,052,402.50	\$1,052,402.50	\$727,532.78	\$701,012.78	\$527,777.78	\$527,777.78	\$527,777.78	\$724,157.78	\$527,777.78	\$527,777.78		



		CONCEPUTAL PROJECT COSTS PER YEAR											
ITEM NO.	DESCRIPTION	1	2	3	4	5	6	7	8	9	10		
F	STORM DRAINAGE												
1	DETENTION POND EXCAVATION	\$87,120.00	\$0.00	\$0.00	\$44,365.00	\$0.00	\$0.00	\$0.00	\$66,955.00				
2	24" STORM	\$0.00	\$14,598.33	\$14,598.33	\$23,443.89	\$8,845.56	\$8,845.56	\$8,845.56	\$9,430.17	\$9,430.17	\$9,430.17		
3	36" STORM	\$0.00	\$67,296.67	\$67,296.67	\$78,130.00	\$10,833.33	\$10,833.33	\$10,833.33	\$20,833.33	\$20,833.33	\$20,833.33		
4	48" STORM	\$0.00	\$5,833.33	\$5,833.33	\$5,833.33	\$0.00	\$0.00	\$0.00	\$26,115.38	\$26,115.38	\$26,115.38		
5	BOX CULVERT	\$0.00	\$38,000.00	\$38,000.00	\$38,000.00	\$0.00	\$0.00	\$0.00	\$10,961.54	\$10,961.54	\$10,961.54		
6	BOX CULVERT WINGWALLS	\$0.00	\$10,000.00	\$10,000.00	\$10,000.00	\$0.00	\$0.00	\$0.00	\$2,307.69	\$2,307.69	\$2,307.69		
7	DETENTION POND OUTLET STURCTURE	\$35,000.00	\$0.00	\$0.00	\$17,500.00	\$0.00	\$0.00	\$0.00	\$17,500.00	\$0.00	\$0.00		
8	10' TYPE R INLET	\$0.00	\$39,000.00	\$39,000.00	\$39,000.00	\$0.00	\$0.00	\$0.00	\$6,000.00	\$6,000.00	\$6,000.00		
9	60" MANHOLE	\$0.00	\$16,333.33	\$16,333.33	\$18,375.00	\$2,041.67	\$2,041.67	\$2,041.67	\$3,455.13	\$3,455.13	\$3,455.13		
10	72" MANHOLE	\$0.00	\$0.00	\$0.00	\$0.00	\$0.00	\$0.00	\$0.00	\$3,957.69	\$3,957.69	\$3,957.69		
	STORM DRAINAGE SUBTOTAL	\$122,120.00	\$191,061.67	\$191,061.67	\$274,647.22	\$21,720.56	\$21,720.56	\$21,720.56	\$167,515.94	\$83,060.94	\$83,060.94		
G	STREET IMPROVEMENTS												
1	STATE HIGHWAY 60 - MAJOR ARTERIAL - NORTH HALF	\$0.00	\$0.00	\$0.00	\$0.00	\$0.00	\$124,910.87	\$124,910.87	\$124,910.87	\$124,910.87	\$197,699.41		
2	HIGH PLAINS BOULEVARD - MAJOR ARTERIAL - WEST HALF	\$0.00	\$0.00	\$545,895.71	\$545,895.71	\$0.00	\$74,590.61	\$74,590.61	\$74,590.61	\$74,590.61	\$74,590.61		
3	I-25 FRONTAGE ROAD - MINOR ARTERIAL - FULL SECTION	\$0.00	\$0.00	\$0.00	\$0.00	\$0.00	\$0.00	\$0.00	\$0.00	\$0.00	\$307,385.36		
4	INTERNAL STREET - MAJOR COLLECTOR - FULL SECTION	\$0.00	\$0.00	\$375,258.22	\$375,258.22	\$0.00	\$83,780.69	\$83,780.69	\$83,780.69	\$83,780.69	\$270,166.98		
5	INTERNAL STREET - MINOR COLLECTOR - FULL SECTION	\$0.00	\$0.00	\$250,677.96	\$250,677.96	\$0.00	\$0.00	\$0.00	\$0.00	\$0.00	\$0.00		
6	INTERNAL STREET - LOCAL STREET - FULL SECTION	\$0.00	\$0.00	\$878,930.80	\$878,930.80	\$0.00	\$0.00	\$0.00	\$0.00	\$0.00	\$0.00		
7	INTERNAL STREET - ALLEY - FULL SECTION	\$0.00	\$0.00	\$150,659.20	\$150,659.20	\$0.00	\$0.00	\$0.00	\$0.00	\$0.00	\$0.00		
8	STREET LIGHTS	\$0.00	\$0.00	\$26,250.00	\$26,250.00	\$0.00	\$2,500.00	\$2,500.00	\$2,500.00	\$2,500.00	\$6,363.64		
9	TRAFFIC SIGNALS	\$0.00	\$0.00	\$0.00	\$0.00	\$0.00	\$50,000.00	\$50,000.00	\$50,000.00	\$50,000.00	\$81,818.18		
10	TRAFFIC CONTROL, SIGNAGE, PAVEMENT MARKINGS	\$5,250.00	\$0.00	\$61,000.00	\$61,000.00	\$0.00	\$6,571.43	\$6,571.43	\$6,571.43	\$6,571.43	\$18,025.97		
11	UTILITY SLEEVES (CROSSINGS)	\$0.00	\$0.00	\$27,500.00	\$27,500.00	\$0.00	\$0.00	\$0.00	\$0.00	\$0.00	\$1,818.18		
	STREET IMPROVEMENTS SUBTOTAL	\$5,250.00	\$0.00	\$2,316,171.89	\$2,316,171.89	\$0.00	\$342,353.60	\$342,353.60	\$342,353.60	\$342,353.60	\$957,868.34		
н	LANDSCAPING												
1	NON-IRRIGATED LANDSCAPE AREAS	\$0.00	\$0.00	\$0.00	\$0.00				\$0.00	\$0.00	\$0.00		
2	IRRIGATED LANDSCAPE AREAS	\$0.00	\$0.00	\$150,401.60	\$150,401.60				\$252,015.40	\$252,015.40	\$252,015.40		
3	50/50 LANDSCAPE AREAS	\$222,841.08	\$222 <i>,</i> 841.08	\$685,983.76	\$685,983.76				\$0.00	\$0.00	\$0.00		
4	GATEWAY FEATURE	\$0.00	\$0.00	\$0.00	\$0.00				\$0.00	\$0.00	\$500,000.00		
	LANDSCAPING SUBTOTAL	\$222,841.08	\$222,841.08	\$836,385.36	\$836,385.36	\$0.00	\$0.00	\$0.00	\$252,015.40	\$252,015.40	\$752,015.40		
I	OFFSITE AND OTHER UTILITIES												
1	OFFSITE WET UTILITIES (PENDING DESIGN)	\$0.00	\$0.00	\$0.00	\$583,333.33				\$583,333.33				
2	DRY UTILITIES (5%±)	\$0.00	\$0.00	\$493,510.00	\$451,500.00				\$73,290.00	\$73,290.00	\$73,290.00		
	OFFSITE AND OTHER UTILITIES SUBTOTAL	\$0.00	\$0.00	\$493,510.00	\$1,034,833.33	\$0.00	\$0.00	\$0.00	\$656,623.33	\$73,290.00	\$73,290.00		
L	PARK AND RECREATION AMENITIES												
1	REGIONAL PARK AND RECREATION FACILITY	\$0.00	\$0.00	\$0.00	\$0.00								
2	LOCAL POOL FACILITY	\$0.00	\$0.00	\$0.00	\$0.00	\$750,000.00	\$750,000.00						
3	POTENTIAL REGIONAL TRAIL SYSTEM	\$0.00	\$0.00	\$0.00	\$166,666.67				\$166,666.67				
	PARK AND RECREATION AMENITIES SUBTOTAL	\$0.00	\$0.00	\$0.00	\$166,666.67	\$750,000.00	\$750,000.00	\$0.00	\$166,666.67	\$0.00	\$0.00		



	DESCRIPTION	CONCEPUTAL PROJECT COSTS PER YEAR													
ITEM NO.	DESCRIPTION	1	2	3	4	5	6	7	8	9	10				
к	SITE IMPROVEMENTS														
1	RESIDENTIAL FENCING (PERIMETER)	\$0.00	\$0.00	\$66,400.00	\$66,400.00										
2	PARKING LOTS (PENDING DESIGN)	\$0.00	\$0.00	\$64,584.00	\$145,540.80	\$145,540.80	\$145,540.80	\$145,540.80	\$239,932.80	\$94,392.00	\$94,392.00				
	SITE IMPROVEMENTS SUBTOTAL	\$0.00	\$0.00	\$130,984.00	\$211,940.80	\$145,540.80	\$145,540.80	\$145,540.80	\$239,932.80	\$94,392.00	\$94,392.00				
_															
		\$2,093,778.10	\$2,467,914.14	\$5,751,695.21	\$7,138,643.70	\$1,633,198.76	\$1,975,552.36	\$1,225,552.36	\$3,974,335.10	\$1,763,587.36	\$2,879,102.10				
		\$146,564.47	\$172,753.99	\$402,618.66	\$499,705.06	\$114,323.91	\$138,288.67	\$85,788.67	\$278,203.46	\$123,451.12	\$201,537.15				
		\$167,502.25	\$197,433.13	\$460,135.62	\$571,091.50	\$130,655.90	\$158,044.19	\$98,044.19	\$317,946.81	\$141,086.99	\$230,328.17				
		\$62,813.34	\$74,037.42	\$172,550.86	\$214,159.31	\$48,995.96	\$59,266.57	\$36,766.57	\$119,230.05	\$52,907.62	\$86,373.06				
		\$209,377.81	\$246,791.41	\$575,169.52	\$713,864.37	\$163,319.88	\$197,555.24	\$122,555.24	\$397,433.51	\$176,358.74	\$287,910.21				

\$2,680,035.96 \$3,158,930.09 \$7,362,169.87 \$9,137,463.94 \$2,090,494.42 \$2,528,707.02 \$1,568,707.02 \$5,087,148.93 \$2,257,391.82 \$3,685,250.68



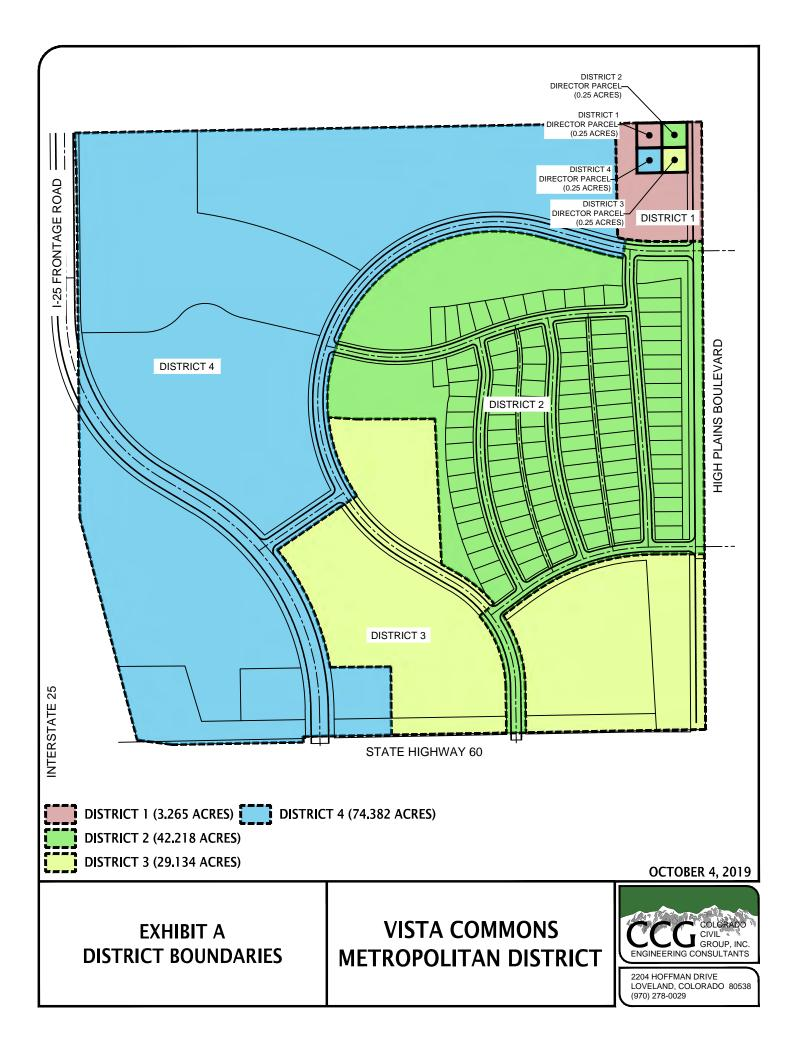
		CONCEPTUAL PROJECT COSTS PER YEAR											
ITEM NO.	DESCRIPTION	11	12	13	14	15	16	17	18	19	20	PROJECT TOTAL	
A	GRADING & EARTHWORK												
1	CLEARING AND GRUBBING											\$145,300.00	
2	EROSION CONTROL (1.25% ±)											\$299,250.00	
3	STRIP & STOCKPILE TOPSOIL (4")											\$214,882.56	
4	REPLACE TOPSOIL (4")											\$293,021.67	
5	UNCLASSIFIED EXCAVATION (CUT), PLACEMENT & COMPACTION											\$1,234,740.00	
	<b>GRADING &amp; EARTHWORK SUBTOTAL</b>	\$0.00	\$0.00	\$0.00	\$0.00	\$0.00	\$0.00	\$0.00	\$0.00	\$0.00	\$0.00	\$2,187,194.22	
В	WATER SYSTEM												
1	6" PVC WATER LINE	\$1,984.62	\$1,984.62	\$1,384.62	\$1,384.62	\$1,384.62	\$1,384.62	\$1,384.62	\$1,384.62	\$1,384.62	\$1,384.62	\$48,600.00	
2	8" PVC WATER LINE	\$24,083.33	\$24,083.33	\$17,085.00	\$17,085.00	\$17,085.00	\$17,085.00	\$17,085.00	\$17,085.00	\$17,085.00	\$17,085.00	\$817,445.00	
3	12" PVC WATER LINE	\$33,146.73	\$33,146.73	\$25,921.73	\$25,921.73	\$25,921.73	\$25,921.73	\$25,921.73	\$25,921.73	\$25,921.73	\$25,921.73	\$510,637.50	
4	8"x6" MRJ TEE	\$854.49	\$854.49	\$596.15	\$596.15	\$596.15	\$596.15	\$596.15	\$596.15	\$596.15	\$596.15	\$20,925.00	
5	8"x8" MRJ TEE	\$176.92	\$176.92	\$176.92	\$176.92	\$176.92	\$176.92	\$176.92	\$176.92	\$176.92	\$176.92	\$10,350.00	
6	12"x8" MRJ TEE	\$132.69	\$132.69	\$132.69	\$132.69	\$132.69	\$132.69	\$132.69	\$132.69	\$132.69	\$132.69	\$3,450.00	
7	20"x12" WET-TAP - 12" GTV	\$753.85	\$753.85	\$753.85	\$753.85	\$753.85	\$753.85	\$753.85	\$753.85	\$753.85	\$753.85	\$9,800.00	
8	20"x8" WET-TAP - 8" GTV	\$692.31	\$692.31	\$692.31	\$692.31	\$692.31	\$692.31	\$692.31	\$692.31	\$692.31	\$692.31	\$18,000.00	
9	6" MRJ GTV	\$1,764.10	\$1,764.10	\$1,230.77	\$1,230.77	\$1,230.77	\$1,230.77	\$1,230.77	\$1,230.77	\$1,230.77	\$1,230.77	\$43,200.00	
10	8" MRJ GTV	\$1,171.15	\$1,171.15	\$1,171.15	\$1,171.15	\$1,171.15	\$1,171.15	\$1,171.15	\$1,171.15	\$1,171.15	\$1,171.15	\$63,075.00	
11	12" MRJ GTV	\$503.85	\$503.85	\$503.85	\$503.85	\$503.85	\$503.85	\$503.85	\$503.85	\$503.85	\$503.85	\$13,100.00	
12	AIR-VAC VAULT	\$923.08	\$923.08	\$923.08	\$923.08	\$923.08	\$923.08	\$923.08	\$923.08	\$923.08	\$923.08	\$12,000.00	
13	FIRE HYDRANT ASSEMBLY	\$6,339.74	\$6,339.74	\$4,423.08	\$4,423.08	\$4,423.08	\$4,423.08	\$4,423.08	\$4,423.08	\$4,423.08	\$4,423.08	\$155,250.00	
14		\$0.00	\$0.00	\$0.00	\$0.00	\$0.00	\$0.00	\$0.00	\$0.00	\$0.00	\$0.00	\$337,900.00	
15	MULTI-FAMILY WATER SERVICE (CONCEPTUAL)	\$0.00	\$0.00	\$0.00	\$0.00	\$0.00	\$0.00	\$0.00	\$0.00	\$0.00	\$0.00	\$186,000.00	
16	COMMERCIAL WATER SERVICE (CONCEPTUAL)	\$81,606.84	\$81,606.84	\$33,384.62	\$33,384.62	\$33,384.62	\$33,384.62	\$33,384.62	\$33,384.62	\$33,384.62	\$33,384.62	\$868,000.00	
	WATER SYSTEM SUBTOTAL	\$154,133.70	\$154,133.70	\$88,379.81	\$88,379.81	\$88,379.81	\$88,379.81	\$88,379.81	\$88,379.81	\$88,379.81	\$88,379.81	\$3,117,732.50	
С	NON-POTABLE WATER SYSTEM												
1	8" PVC WATER LINE	\$39,487.95	\$39,487.95	\$32,489.62	\$32,489.62	\$32,489.62	\$32,489.62	\$32,489.62	\$32,489.62	\$32,489.62	\$32,489.62	\$1,047,200.00	
2	8"x8" MRJ TEE	\$265.38	\$265.38	\$265.38	\$265.38	\$265.38	\$265.38	\$265.38	\$265.38	\$265.38	\$265.38	\$12,650.00	
3	8" MRJ GTV	\$1,505.77	\$1,505.77	\$1,505.77	\$1,505.77	\$1,505.77	\$1,505.77	\$1,505.77	\$1,505.77	\$1,505.77	\$1,505.77	\$71,775.00	
4	RESIDENTIAL IRRIGATION SERVICE	\$0.00	\$0.00	\$0.00	\$0.00	\$0.00	\$0.00	\$0.00	\$0.00	\$0.00	\$0.00	\$337,900.00	
5	MULTI-FAMILY/COMMERCIAL IRRIGATION SERVICE (ESTIMATE)	\$69,948.72	\$69,948.72	\$28,615.38	\$28,615.38	\$28,615.38	\$28,615.38	\$28,615.38	\$28,615.38	\$28,615.38	\$28,615.38	\$744,000.00	
6	RESERVOIR, PUMP STATION, AND WATER RIGHTS (ESTIMATE)	\$125,356.13	\$125,356.13	\$51,282.05	\$51,282.05	\$51,282.05	\$51,282.05	\$51,282.05	\$51,282.05	\$51,282.05	\$51,282.05	\$2,000,000.00	
	NON-POTABLE WATER SYSTEM SUBTOTAL	\$236,563.95	\$236,563.95	\$114,158.21	\$114,158.21	\$114,158.21	\$114,158.21	\$114,158.21	\$114,158.21	\$114,158.21	\$114,158.21	\$4,213,525.00	
D	SANITARY SEWER INSTALLATION												
1	10" PVC SANITARY SEWER LINE											\$294,285.00	
2	8" PVC SANITARY SEWER LINE											\$630,090.00	
3	48" MANHOLE											\$156,800.00	
4	4" SANITARY SEWER SERVICES											\$381,500.00	
5	MULTI-FAMILY/COMMERCIAL SS SERVICES (ESTIMATE)											\$119,000.00	
6	CITY OF JOHNSTOWN REGIONAL SANITARY SEWER FEE	\$527,777.78	\$527,777.78	\$527,777.78	\$527,777.78	\$527,777.78	\$527,777.78	\$527,777.78	\$527,777.78	\$527,777.78	\$527,777.78	\$10,592,500.00	
	SANITARY SEWER SUBTOTAL	\$527,777.78	\$527,777.78	\$527,777.78	\$527,777.78	\$527,777.78	\$527,777.78	\$527,777.78	\$527,777.78	\$527,777.78	\$527,777.78	\$12,174,175.00	

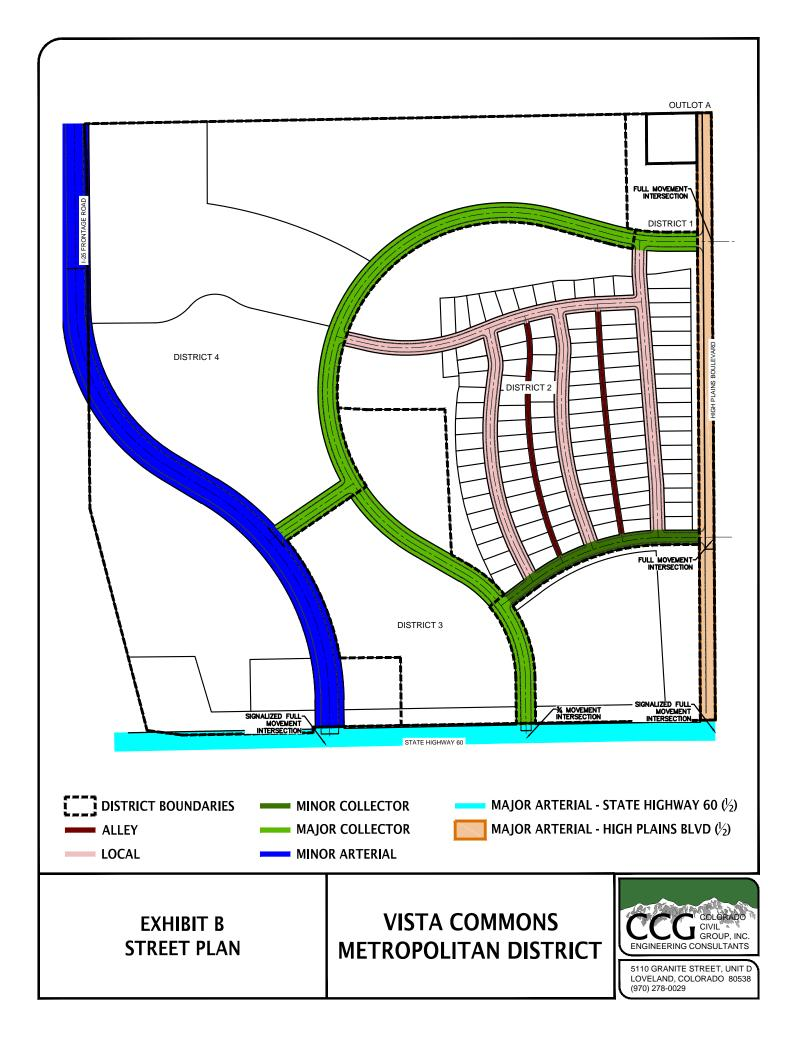


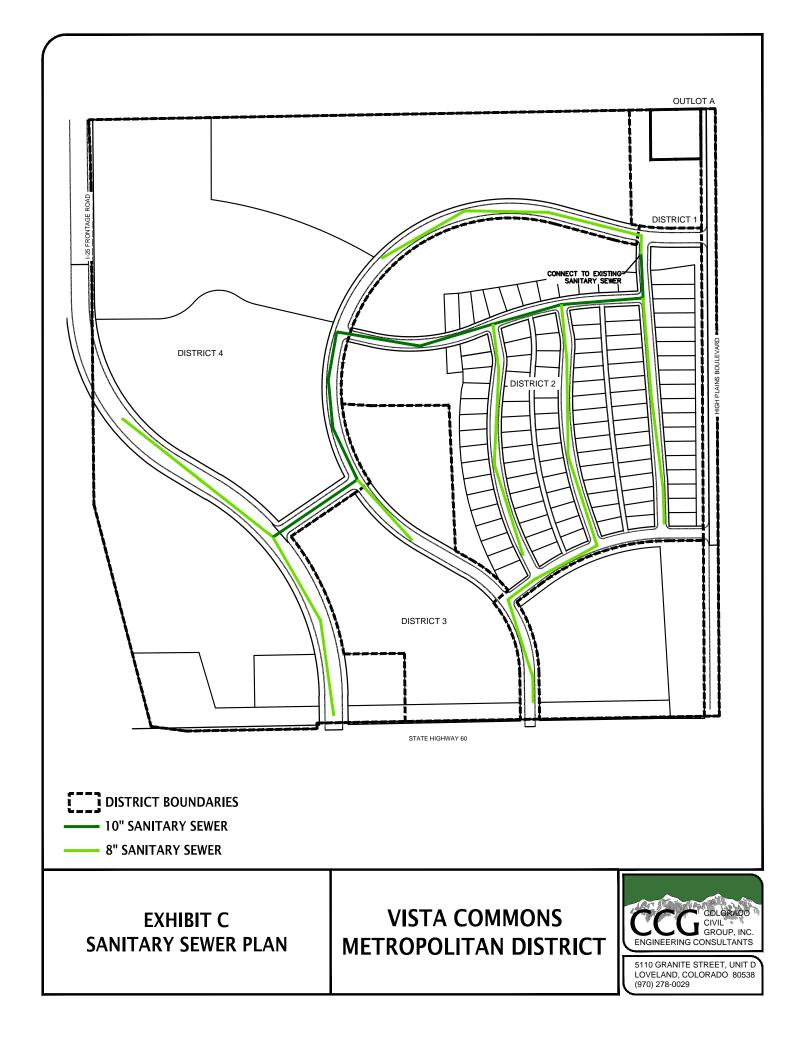
		CONCEPTUAL PROJECT COSTS PER YEAR												
ITEM NO.	DESCRIPTION	11	12	13	14	15	16	17	18	19	20	PROJECT TOTAL		
F	STORM DRAINAGE													
1	DETENTION POND EXCAVATION											\$198,440.00		
2	24" STORM	\$9,430.17	\$9,430.17	\$584.62	\$584.62	\$584.62	\$584.62	\$584.62	\$584.62	\$584.62	\$584.62	\$131,005.00		
3	36" STORM	\$20,833.33	\$20,833.33	\$10,000.00	\$10,000.00	\$10,000.00	\$10,000.00	\$10,000.00	\$10,000.00	\$10,000.00	\$10,000.00	\$429,390.00		
4	48" STORM	\$26,115.38	\$26,115.38	\$26,115.38	\$26,115.38	\$26,115.38	\$26,115.38	\$26,115.38	\$26,115.38	\$26,115.38	\$26,115.38	\$357,000.00		
5	BOX CULVERT	\$10,961.54	\$10,961.54	\$10,961.54	\$10,961.54	\$10,961.54	\$10,961.54	\$10,961.54	\$10,961.54	\$10,961.54	\$10,961.54	\$256,500.00		
6	BOX CULVERT WINGWALLS	\$2,307.69	\$2,307.69	\$2,307.69	\$2,307.69	\$2,307.69	\$2,307.69	\$2,307.69	\$2,307.69	\$2,307.69	\$2,307.69	\$60,000.00		
7	DETENTION POND OUTLET STURCTURE	\$0.00	\$0.00	\$0.00	\$0.00	\$0.00	\$0.00	\$0.00	\$0.00	\$0.00	\$0.00	\$70,000.00		
8	10' TYPE R INLET	\$6,000.00	\$6,000.00	\$6,000.00	\$6,000.00	\$6,000.00	\$6,000.00	\$6,000.00	\$6,000.00	\$6,000.00	\$6,000.00	\$195,000.00		
9	60" MANHOLE	\$3,455.13	\$3,455.13	\$1,413.46	\$1,413.46	\$1,413.46	\$1,413.46	\$1,413.46	\$1,413.46	\$1,413.46	\$1,413.46	\$85,750.00		
10	72" MANHOLE	\$3,957.69	\$3,957.69	\$3,957.69	\$3,957.69	\$3,957.69	\$3,957.69	\$3,957.69	\$3,957.69	\$3,957.69	\$3,957.69	\$51,450.00		
	STORM DRAINAGE SUBTOTAL	\$83,060.94	\$83,060.94	\$61,340.38	\$61,340.38	\$61,340.38	\$61,340.38	\$61,340.38	\$61,340.38	\$61,340.38	\$61,340.38	\$1,834,535.00		
G	STREET IMPROVEMENTS													
1	STATE HIGHWAY 60 - MAJOR ARTERIAL - NORTH HALF	\$197,699.41	\$197,699.41	\$72,788.54	\$72,788.54	\$72,788.54	\$72,788.54	\$72,788.54	\$72,788.54	\$72,788.54	\$72,788.54	\$1,675,050.00		
2	HIGH PLAINS BOULEVARD - MAJOR ARTERIAL - WEST HALF	\$74,590.61	\$74,590.61	\$0.00	\$0.00	\$0.00	\$0.00	\$0.00	\$0.00	\$0.00	\$0.00	\$1,613,925.70		
3	I-25 FRONTAGE ROAD - MINOR ARTERIAL - FULL SECTION	\$307,385.36	\$307,385.36	\$307,385.36	\$307,385.36	\$307,385.36	\$307,385.36	\$307,385.36	\$307,385.36	\$307,385.36	\$307,385.36	\$3,381,238.98		
4	INTERNAL STREET - MAJOR COLLECTOR - FULL SECTION	\$270,166.98	\$270,166.98	\$186,386.29	\$186,386.29	\$186,386.29	\$186,386.29	\$186,386.29	\$186,386.29	\$186,386.29	\$186,386.29	\$3,387,230.48		
5	INTERNAL STREET - MINOR COLLECTOR - FULL SECTION	\$0.00	\$0.00	\$0.00	\$0.00	\$0.00	\$0.00	\$0.00	\$0.00	\$0.00	\$0.00	\$501,355.92		
6	INTERNAL STREET - LOCAL STREET - FULL SECTION	\$0.00	\$0.00	\$0.00	\$0.00	\$0.00	\$0.00	\$0.00	\$0.00	\$0.00	\$0.00	\$1,757,861.60		
7	INTERNAL STREET - ALLEY - FULL SECTION	\$0.00	\$0.00	\$0.00	\$0.00	\$0.00	\$0.00	\$0.00	\$0.00	\$0.00	\$0.00	\$301,318.40		
8	STREET LIGHTS	\$6,363.64	\$6,363.64	\$3,863.64	\$3,863.64	\$3,863.64	\$3,863.64	\$3,863.64	\$3,863.64	\$3,863.64	\$3,863.64	\$112,500.00		
9	TRAFFIC SIGNALS	\$81,818.18	\$81,818.18	\$31,818.18	\$31,818.18	\$31,818.18	\$31,818.18	\$31,818.18	\$31,818.18	\$31,818.18	\$31,818.18	\$700,000.00		
10	TRAFFIC CONTROL, SIGNAGE, PAVEMENT MARKINGS	\$18,025.97	\$18,025.97	\$11,454.55	\$11,454.55	\$11,454.55	\$11,454.55	\$11,454.55	\$11,454.55	\$11,454.55	\$11,454.55	\$		
11	UTILITY SLEEVES (CROSSINGS)	\$1,818.18	\$1,818.18	\$1,818.18	\$1,818.18	\$1,818.18	\$1,818.18	\$1,818.18	\$1,818.18	\$1,818.18	\$1,818.18	\$75,000.00		
	STREET IMPROVEMENTS SUBTOTAL	\$957,868.34	\$957,868.34	\$615,514.74	\$615,514.74	\$615,514.74	\$615,514.74	\$615,514.74	\$615,514.74	\$615,514.74	\$615,514.74	\$13,804,731.08		
н	LANDSCAPING													
1	NON-IRRIGATED LANDSCAPE AREAS	\$0.00	\$0.00		\$5,327.31	\$5,327.31	\$5,327.31	\$5,327.31	\$5,327.31	\$5,327.31	\$5,327.31	\$37,291.20		
2	IRRIGATED LANDSCAPE AREAS	\$252,015.40	\$252,015.40		\$120,900.26	\$120,900.26	\$120,900.26	\$120,900.26	\$120,900.26	\$120,900.26	\$120,900.26	\$\$2,407,182.00		
3	50/50 LANDSCAPE AREAS	\$0.00	\$0.00		\$0.00	\$0.00	\$0.00	\$0.00	\$0.00	\$0.00	\$0.00	\$1,817,649.68		
4	GATEWAY FEATURE	\$0.00	\$0.00									\$500,000.00		
	LANDSCAPING SUBTOTAL	\$252,015.40	\$252,015.40	\$0.00	\$126,227.57	\$126,227.57	\$126,227.57	\$126,227.57	\$126,227.57	\$126,227.57	\$126,227.57	\$4,762,122.88		
I	OFFSITE AND OTHER UTILITIES													
1	OFFSITE WET UTILITIES (PENDING DESIGN)				\$583 <i>,</i> 333.33							\$1,750,000.00		
2	DRY UTILITIES (5%±)	\$73,290.00	\$73,290.00		\$114,027.14	\$114,027.14	\$114,027.14	\$114,027.14	\$114,027.14	\$114,027.14	\$114,027.14			
	OFFSITE AND OTHER UTILITIES SUBTOTAL	\$73,290.00	\$73,290.00	\$0.00	\$697,360.48	\$114,027.14	\$114,027.14	\$114,027.14	\$114,027.14	\$114,027.14	\$114,027.14	\$3,859,650.00		
J	PARK AND RECREATION AMENITIES													
1	REGIONAL PARK AND RECREATION FACILITY			\$666,666.67	\$666,666.67	\$666,666.67						\$2,000,000.00		
	LOCAL POOL FACILITY				-							\$1,500,000.00		
	POTENTIAL REGIONAL TRAIL SYSTEM				\$166,666.67							\$500,000.00		
	PARK AND RECREATION AMENITIES SUBTOTAL	\$0.00	\$0.00	\$666,666.67	\$833,333.33	\$666,666.67	\$0.00	\$0.00	\$0.00	\$0.00	\$0.00			

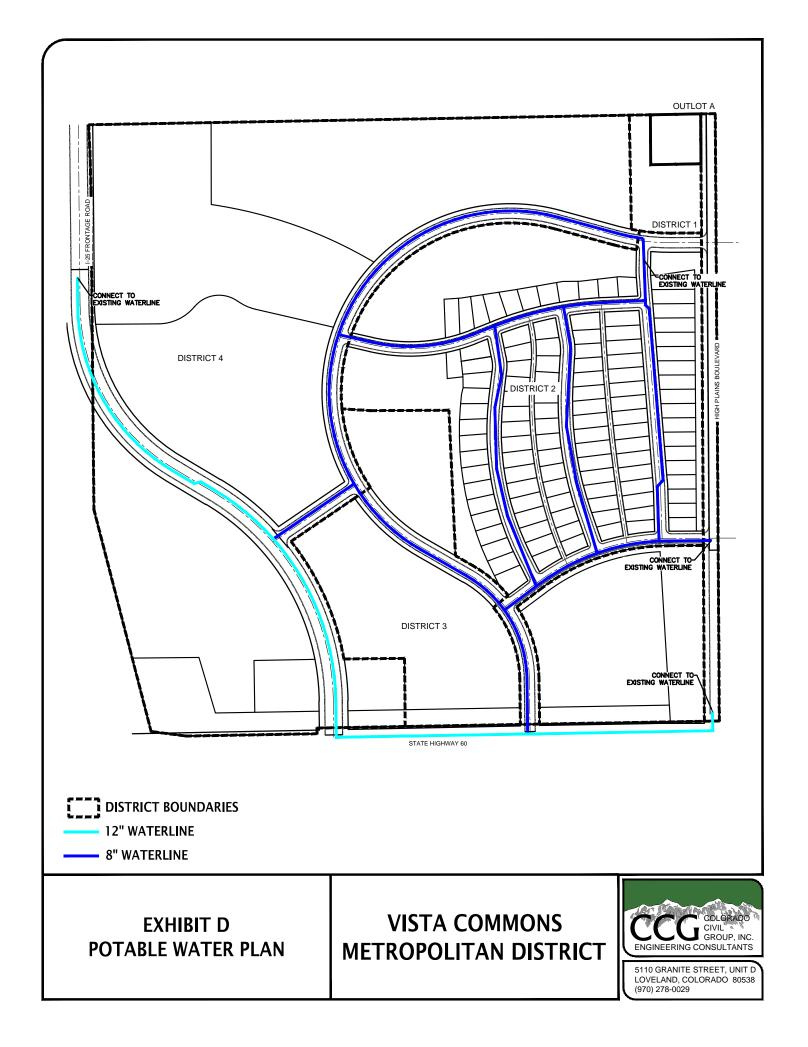


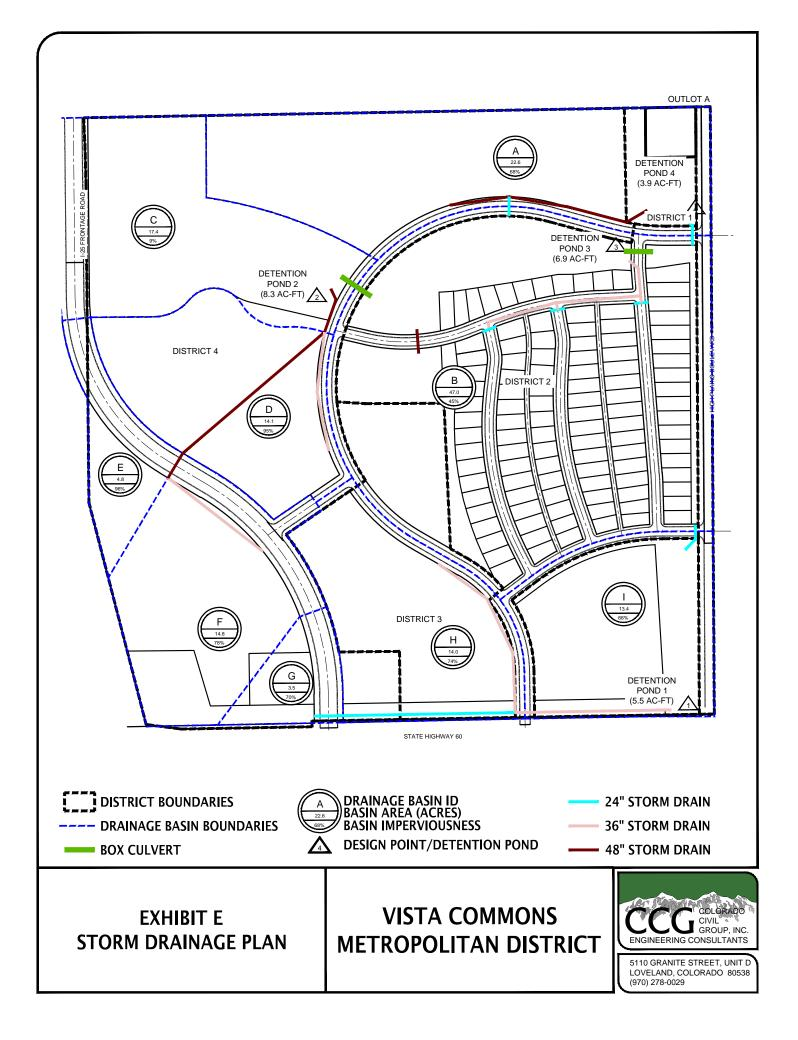
					CO	NCEPTUAL PROJEC	CT COSTS PER YEA	R				
ITEM NO.	DESCRIPTION	11	12	13	14	15	16	17	18	19	20	PROJECT TOTAL
к	SITE IMPROVEMENTS											
1	RESIDENTIAL FENCING (PERIMETER)											\$132,800.00
2	PARKING LOTS (PENDING DESIGN)	\$94,392.00	\$94,392.00	\$94,392.00	\$94,392.00	\$94,392.00	\$94,392.00	\$94,392.00	\$94,392.00	\$94,392.00	\$94,392.00	\$2,019,384.00
	SITE IMPROVEMENTS SUBTOTAL	\$94,392.00	\$94,392.00	\$94,392.00	\$94,392.00	\$94,392.00	\$94,392.00	\$94,392.00	\$94,392.00	\$94,392.00	\$94,392.00	\$2,152,184.00
-												
		\$2,379,102.10	\$2,379,102.10	\$2,168,229.58	\$3,158,484.29	\$2,408,484.29	\$1,741,817.63	\$1,741,817.63	\$1,741,817.63	\$1,741,817.63	\$1,741,817.63	\$52,105,849.68
		\$2,379,102.10 \$166,537.15	\$2,379,102.10 \$166,537.15	\$2,168,229.58 \$151,776.07	\$3,158,484.29 \$221,093.90	\$2,408,484.29 \$168,593.90	\$1,741,817.63 \$121,927.23	\$1,741,817.63 \$121,927.23	\$1,741,817.63 \$121,927.23	\$1,741,817.63 \$121,927.23	\$1,741,817.63 \$121,927.23	\$52,105,849.68 \$3,647,409.48
		\$166,537.15	\$166,537.15	\$151,776.07	\$221,093.90	\$168,593.90	\$121,927.23	\$121,927.23	\$121,927.23	\$121,927.23	\$121,927.23	\$3,647,409.48
		\$166,537.15 \$190,328.17	\$166,537.15 \$190,328.17	\$151,776.07 \$173,458.37	\$221,093.90 \$252,678.74	\$168,593.90 \$192,678.74	\$121,927.23 \$139,345.41	\$121,927.23 \$139,345.41	\$121,927.23 \$139,345.41	\$121,927.23 \$139,345.41	\$121,927.23 \$139,345.41	\$3,647,409.48 \$4,168,467.97 \$1,563,175.49
		\$166,537.15 \$190,328.17 \$71,373.06	\$166,537.15 \$190,328.17 \$71,373.06	\$151,776.07 \$173,458.37 \$65,046.89	\$221,093.90 \$252,678.74 \$94,754.53	\$168,593.90 \$192,678.74 \$72,254.53	\$121,927.23 \$139,345.41 \$52,254.53	\$121,927.23 \$139,345.41 \$52,254.53	\$121,927.23 \$139,345.41 \$52,254.53	\$121,927.23 \$139,345.41 \$52,254.53	\$121,927.23 \$139,345.41 \$52,254.53	\$3,647,409.48 \$4,168,467.97 \$1,563,175.49

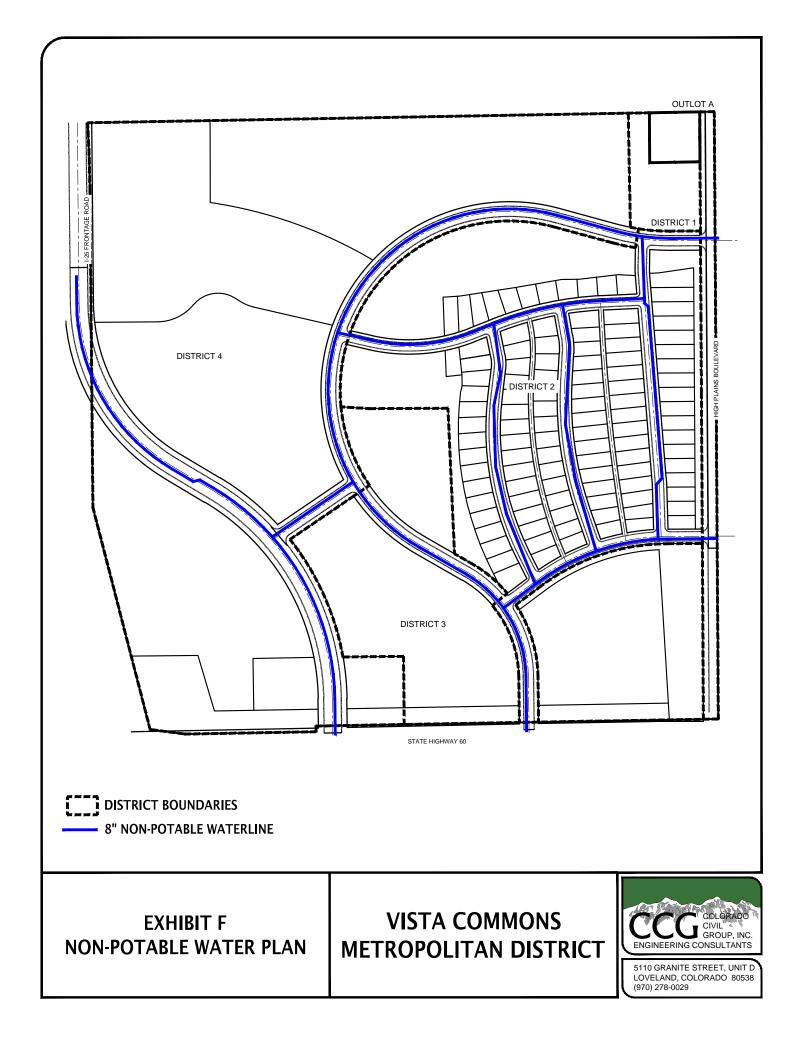


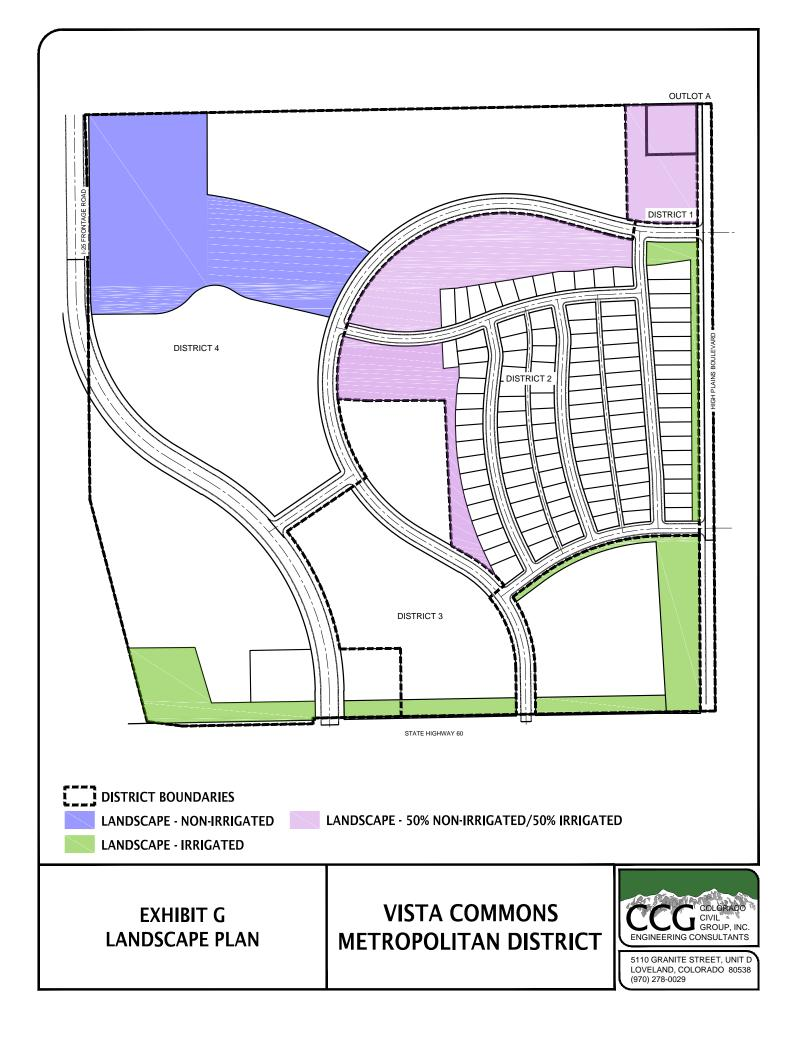












### EXHIBIT F

### SERVICE PLAN FOR VISTA COMMONS METROPOLITAN DISTRICT NOS. 1-4

### Financial Plan

This forecast is only an example of what might be done, and is meant to show the capacity of the District to issue debt. As such, the dates, mill levies, valuations, amount of the bond proceeds, and revenues may differ when debt is issued. The estimate of potential bonding capacity is based on the assumptions outlined, is projected to be approximately \$31,300,000. Based upon the development assumptions provided and the financial assumptions contained in the attached projected Financing Plan for the proposed Vista Commons Metropolitan Districts Nos. 1-4, the projected revenue is sufficient to retire all Debt referenced in the Financing Plan within the restrictions set forth in the Districts' Service Plan, including but not limited to the maximum debt mill levies and mill levy imposition terms permitted.

# Stan Bernstein and Associates, Inc.

Financial Planners and Consultants For Local Governments, Municipal Bond Underwriters, and Real Estate Developers PO Box 5342 Vail, Colorado 81658 970.390.9162 amy.bernstein.greer@gmail.com

### MEMORANDUM

- TO: Mr. Steve Coughlin, Pratt Development Company LLC Peggy Dowswell, CPA, Pinnacle Consulting Group, Inc. Chad Walker, Pinnacle Consulting Group, Inc. Brendan Campbell, CPA, Pinnacle Consulting Group, Inc. David O'Leary, Esq., Spencer Fane Britt & Browne LLP
- **FROM:** Amy Greer
- **DATE:** September 25, 2019
- SUBJECT: Seventh Draft Financial Model Vista Commons Metropolitan Districts #1 #4

### **INTRODUCTION AND SCOPE**

Stan Bernstein and Associates, Inc. has assembled a preliminary Financial Model for Vista Commons Metropolitan Districts #1 - #4 based upon key assumptions provided by officials of Pratt Development Company LLC (the Developer) and its consultants Pinnacle Consulting Group, Inc. The Financial Models were assembled in order to provide a conceptual understanding of (i) the amount of limited tax General Obligation Bonds that could ultimately be supported by Districts #2 - #4 (as presented on Exhibits II, III and IV); (ii) how the Operating District could fund its General Fund administrative and operating expenditures (as presented on Exhibit I); (iii) and how the Operating District could fund its infrastructure requirements (as presented on Exhibit V). Detailed land use, values, and buildout assumptions (as well as related assessed valuation estimates) for Districts #2 - #4 were provided by the Developer and Pinnacle Consulting Group, Inc., and are presented on Schedules 1, 3, and 5. Detailed assumed General Obligation Bond issues for Districts #2 - #4, and related debt service requirements, are presented on Schedules 2, 4, and 6.

The Financial Model presents, to the best knowledge and belief of the Developer (based upon assumptions provided by the Developer), the District's expected cash position and results of cash receipts and disbursements for the forecast period. Accordingly, the Financial Model reflects the Developer's judgment, as of the date of this report, of the expected conditions within the District's boundaries and the District's expected course of September 25, 2019 Page 2 of 6

action. The assumptions disclosed in the Financial Model are those of the Developer and have not been independently reviewed by Stan Bernstein and Associates, Inc.

### **FUTURE RATES OF COMMERCIAL BUILDOUT AND RELATED ASSESSED** VALUATION, AND ESTIMATE OF POTENTIAL BONDING CAPACITY

The financial planning concept is that as the construction of future residential and commercial product occurs within the boundaries of the Districts, incremental assessed valuation will generate property tax revenues for the Districts.

For financial planning purposes it is assumed that a portion of the property tax revenues generated from the 50.0 mills assumed to be levied by District #2 - #4 will be transferred to the Operating District's General Fund and used to fund administrative and operating expenditures (for Districts #2 - #4, approximately 10.0 mills). The property tax revenues not transferred to the General Fund will be available to make annual interest and principal payments on outstanding limited tax General Obligation Bonds.

Total bonding capacity based on the assumptions outlined, is projected to be approximately \$31,300,000. Based upon the development assumptions provided and the financial assumptions contained in the attached projected Financing Plan for the proposed Vista Commons Metropolitan Districts #1 - 4, the projected revenue is sufficient to retire all debt referenced in the Financing Plan within the restrictions set forth in the Districts' Service Plan, including but not limited to the maximum debt mill levies and mill levy imposition terms permitted. This draft indicates that Districts #2 - #4 could support limited tax General Obligation Bonds as presented below (based upon buildout and assessed valuations presented on Schedules 1, 3, and 5). All debt is based on 30-year amortization and is discharged as such.

<u>Issue Date</u>	<u>Gross Amount</u>
District #2	
December 1, 2023	\$2,700,000
December 1, 2026	\$1,000,000
December 1, 2029	<u>\$1,150,000</u>
<b>Total District #2</b>	<u>\$4,850,000</u>
District #3	
December 1, 2024	\$2,200,000
December 1, 2029	\$3,200,000
December 1, 2035	\$2,000,000
<b>Total District #3</b>	\$7,400,000
District #4	
December 1, 2025	\$6,400,000
December 1, 2030	\$3,300,000
December 1, 2036	\$4,350,000
December 1, 2042	\$5,000,000
<b>Total District #4</b>	<u>\$19,050,000</u>

It is possible that the timing of these bond issues could be accelerated by using various forms of credit enhancement. These alternative financing structures can be modeled in future drafts based upon input from the Districts' investment bankers. It is assumed that the bonds would be issued at average interest rates of 6.00% and mature serially over a 30-year period. Costs of Bond Issuance have been estimated to be 7.0% of the par amount of the bonds. It is also possible that if buildout rates and assessed valuations lag expectations, and/or if administrative and operating expenditures exceed expectations, the amount of the bonds that could be supported will be less than shown on the previous page, and the timing of the issuance of these bonds will not occur as soon as indicated.

It is assumed that the net proceeds of the limited tax General Obligation Bonds will be used to reimburse the Developer for infrastructure costs expected to be funded by the Developer (as presented on Exhibit V).

The key assumptions with respect to future residential and commercial buildout and related assessed valuation buildup, within the boundaries of the Districts are presented in detail on Schedules 1, 3 and 5. These assumptions were provided by officials of the Developer. The assessed valuation estimates assume an average annual inflationary increase of approximately 1% for residential (2% biennially - this assumption was provided by Pinnacle Consulting Group, Inc.)

The Financial Model is based upon a total of 109 single family residential units completed by the end of 2022 and 321 multifamily residential units completed by the end of 2028 (District #2), 261,000 square feet of commercial space completed by the end of 2035 (District #3), 560,000 square feet of commercial space completed by the end of 2039 and a 100-room hotel completed in 2024 (District #4).

# DISTRICT #2 – CASH FLOW – EXHIBIT II

Exhibit II presents the estimated revenues and expenditures for District #2 (residential).

The primary revenue source consists of property tax revenues generated from a 50.0 mill levy. Other sources of revenue include specific ownership tax revenues (estimated to be 6.0% of property tax revenues per Pinnacle Consulting Group, Inc.) and interest earnings.

Exhibit II expenditures include an annual transfer of 10.0 to the Operating District's General Fund. A 1.5% County Treasurer's collection fee has also been assumed. The annual debt service requirements relating to the Series 2023, 2026, and 2029 limited tax General Obligation Bonds are also presented on this Exhibit (and are shown in detail on Schedule 2). Average interest rates of 6.0% and up to 30-year amortization have been assumed.

September 25, 2019 Page 4 of 6

### DISTRICT #3 - CASH FLOW - EXHIBIT III

Exhibit III presents the estimated revenues and expenditures for District #3 (commercial).

The primary revenue source consists of property tax revenues generated from a 50.0 mill levy. Other sources of revenue include specific ownership tax revenues (estimated to be 6.0% of property tax revenues per Pinnacle Consulting Group, Inc.) and interest earnings.

Exhibit III expenditures include an annual transfer of 10.0 mills to the Operating District's General Fund. A 1.5% County Treasurer's collection fee has also been assumed. The annual debt service requirements relating to the Series 2024, 2029, and 2035 limited tax General Obligation Bonds are also presented on this Exhibit (and are shown in detail on Schedule 4). Average interest rates of 6.0% and up to 30-year amortization have been assumed.

# DISTRICT #4 – CASH FLOW – EXHIBIT IV

Exhibit IV presents the estimated revenues and expenditures for District #4 (commercial).

The primary revenue source consists of property tax revenues generated from a 50.0 mill levy. Other sources of revenue include specific ownership tax revenues (estimated to be 6.0% of property tax revenues per Pinnacle Consulting Group, Inc.) and interest earnings.

Exhibit IV expenditures include an annual transfer of 10.0 mills to the Operating District's General Fund. A 1.5% County Treasurer's collection fee has also been assumed. The annual debt service requirements relating to the Series 2025, 2030, 2036, and 2042 limited tax General Obligation Bonds are also presented on this Exhibit (and are shown in detail on Schedule 6). Average interest rates of 6.0% and up to 30-year amortization have been assumed.

### <u> OPERATING DISTRICT GENERAL FUND - CASH FLOW – EXHIBIT I</u>

Exhibit I presents the estimated revenues and expenditures for the Operating District's General Fund (Operating District #1).

The primary ongoing general fund revenue source is property tax revenue transfers of 10.0 mills from Districts #2 - #4. An Annual Operation and Maintenance Fee of \$190 per residential unit is assumed beginning in 2019. The O&M fee gradually reduces to \$0 in 2031 as assessed valuation for each of the Districts increases. Annual irrigation system fees are based on expenditure estimates and range from \$93 - \$327 per unit

September 25, 2019 Page 5 of 6

annually. Irrigation system fee revenues are assumed to offset irrigation water system expenditures. Additional revenue sources include Developer Contributions during 2018 - 2027 totaling \$1,405,000 (assumed to be repaid in later years), and interest income.

Operating District General Fund expenditures (which were developed by Pinnacle Consulting Group, Inc.) are presented on Exhibit I, and include landscaping and irrigation, and administrative operations and maintenance. All expenditures have been inflated 2% annually beginning in 2023.

# <u>OPERATING DISTICT CAPITAL PROJECTS FUND – CASH FLOW – EXHIBIT V</u>

Exhibit V presents the capital infrastructure requirements, and the funding plan, for the public infrastructure required to service property within the boundaries of Districts #2 - #4.

The detailed capital expenditure requirements are presented by year. It is assumed that all capital expenditures will initially be funded from Developer Contributions (i.e., Loans). It is assumed that these Developer Contributions/Loans (the cumulative amount of the Developer Contributions/Loans without interest appears on the bottom line of Exhibit V) will be reimbursed to the Developer from net general obligation bond proceeds, oil and gas property tax revenues transferred to the developer from District #4.

# **DISCLAIMER AND LIMITATIONS**

The assumptions disclosed in the Financial Model are those of the Developer and have not been independently reviewed by Stan Bernstein and Associates, Inc. Those assumptions identified are believed to be the significant factors in determining financial feasibility; however, they are likely not to be all-inclusive. There will usually be differences between forecasted and actual results, because events and circumstances frequently do not occur as expected, and those differences may be material. Key assumptions – like those relating to market values of real property improvements and the buildout schedule of such property – are particularly sensitive in terms of the timing necessary to create the tax base for the Financing Districts. A small variation in these variables, and to their timing, can have a large effect on the forecasted results. There is a high probability that the forecasted results will differ from realized future tax base factors. Additionally, other key assumptions relating to inflation, assessment ratios, interest rates, debt service coverage requirements, and infrastructure, administrative and operating costs may, and likely will, vary from those assumed.

Because Stan Bernstein and Associates, Inc. has not independently evaluated or reviewed the assumptions that the Financial Model is based upon, we do not vouch for the achievability of the information presented on Exhibits I - V and on Schedules 1 - 7.

September 25, 2019 Page 6 of 6

Furthermore, because of the inherent nature of future events, which are subject to change and variation as events and circumstances change, the actual results may vary materially from the results presented on Exhibits I - V and on Schedules 1 - 7. Stan Bernstein and Associates, Inc. has no responsibility or obligation to update this information or these Financial Models for events occurring after the date of this memorandum.

The actual amount of General Obligation Bonds that could be supported by the Districts will depend on the rate of buildout and the related increases in assessed valuation, interest rates and debt service coverage requirements, and the actual amounts needed to pay for the Districts' administrative and operating costs. In the event that the Districts' actual operating and administrative expenses are more than anticipated on Exhibit I, the amount of General Obligation Bonds that could actually be supported by the Districts could be less than shown, and if assessed valuation levels are more than anticipated it could be possible for the Districts to issue additional General Obligation Bonds than shown.

EXHIBIT I - CASH FLOW FORECAST - GENERAL FUND

		<u>2018</u>	<u>2019</u>	<u>2020</u>	<u>2021</u>	<u>2022</u>	<u>2023</u>	<u>2024</u>	<u>2025</u>	<u>2026</u>	<u>2027</u>	<u>2028</u>
1 2 3 4 5 6 7 8 9	INCREMENTAL SF UNITS DEVELOPED (SCHEDULE 1) CUMULATIVE SF UNITS DEVELOPED INCREMENTAL MF UNITS DEVELOPED (SCHEDULE 1) CUMULATIVE MF UNITS DEVELOPED INCREMENTAL COMMERCIAL SQ. FT DEVELOPED DISTRICT #3 (SCHEDULE 3) CUMULATIVE COMMERCIAL SQ. FT. DEVELOPED DISTRICT #4 (SCHEDULE 5) CUMULATIVE COMMERCIAL SQ. FT. DEVELOPED DISTRICT #4		0 0 0 0 0 0 0 0 0 0	0 0 0 0 0 0 0 0 0	50 50 0 0 23,100 23,100	59 109 0 0 0 0 23,100	0 109 129 79,900 79,900 0 23,100	0 109 129 0 79,900 71,500 94,600	0 109 98 227 0 79,900 35,000 129,600	0 109 0 227 57,600 137,500 0 129,600	0 109 227 0 137,500 30,000 159,600	0 <u>109</u> <u>94</u> <u>321</u> 0 <u>137,500</u> <u>35,000</u> <u>194,600</u>
10 11 12 13 14 15 16	ASSUMED MILL LEVY TRANSFER FROM VCMD #2 ASSUMED MILL LEVY TRANSFER FROM VCMD #3 ASSUMED MILL LEVY TRANSFER FROM VCMD #4 ASSESSED VALUATION VCMD #2 ASSESSED VALUATION VCMD #3 ASSESSED VALUATION VCMD #4	0 0 0 0 0 0	<u>10</u> <u>10</u> <u>10</u> 0 0 0	<u>10</u> <u>10</u> <u>10</u> 0 0 0	10 10 10 0 0 0	10 10 10 0 0 0	<u>10</u> <u>10</u> <u>1,461,283</u> <u>0</u> <u>1,172,325</u>	<u>10</u> <u>10</u> <u>3,284,486</u> <u>0</u> <u>1,172,325</u>	<u>10</u> <u>10</u> <u>4,991,525</u> <u>4,054,925</u> <u>1,172,325</u>	<u>10</u> <u>10</u> 5,091,355 4,054,925 9,150,950	<u>10</u> <u>10</u> <u>6,467,551</u> <u>4,054,925</u> <u>10,927,200</u>	<u>10</u> <u>10</u> <u>6,596,902</u> <u>6,978,125</u> 10,927,200
17	ASSUMED ANNUAL OPERATION AND MAINTENANCE FEE (MF & SF)	<u>0</u>	<u>190</u>	<u>190</u>	<u>190</u>	<u>190</u>	<u>190</u>	<u>190</u>	<u>190</u>	<u>190</u>	<u>190</u>	<u>150</u>
18 19 20	ASSUMED ANNUAL IRRIGATION SYSTEM FEE (MF & SF)		<u>0</u>	<u>0</u>	<u>327</u>	<u>327</u>	<u>153</u>	<u>156</u>	<u>112</u>	<u>115</u>	<u>117</u>	<u>93</u>
21 22 23 24 25 26 27 28 29 30 31	REVENUES: DEVELOPER CONTRIBUTION (REPAYMENT) TRANSFER FROM VCMD #2 TRANSFER FROM VCMD #3 TRANSFER FROM VCMD #4 OPERATION AND MAINTENANCE FEE IRRIGATION SYSTEM REVENUES INTEREST INCOME - OTHER @ 1/2% TOTAL REVENUES EXPENDITURES - (PER PINNACLE CONSULTING)	65,000 0 0 0 0 0 0 65.000	135,000 0 0 0 0 <u>8</u> <u>135,008</u>	215,000 0 0 0 0 <u>11</u> 215.011	220,000 0 9,500 26,707 <u>31</u> 256,238	240,000 0 20,710 35,609 <u>48</u> <b>296,367</b>	195,000 14,613 0 11,723 45,220 36,321 <u>56</u> <b>302,933</b>	180,000 32,845 0 11,723 45,220 37,048 <u>68</u> <b>306,904</b>	110,000 49,915 40,549 11,723 63,840 37,789 <u>69</u> <b>313,886</b>	35,000 50,914 40,549 91,510 63,840 38,544 <u>75</u> <b>320,432</b>	10,000 64,676 40,549 109,272 63,840 39,315 <u>82</u> <b>327,734</b>	0 65,969 69,781 109,272 64,500 40,102 <u>94</u> <b>349,718</b>
32 33 34 35 36	LANDSCAPING & IRRIGATION WATER SYSTEM MISCELLANEOUS ADMINISTRATION TOTAL EXPENDITURES	0 0 <u>63,468</u> <u>63,468</u>	39,143 0 <u>95,202</u> <u>134,345</u>	78,286 5,826 <u>126,936</u> <u>211,048</u>	117,428 5,943 <u>129,475</u> <u>252,846</u>	156,571 6,061 <u>132,064</u> <b>294,697</b>	159,702 6,183 <u>134,706</u> <u>300,591</u>	162,896 6,306 <u>137,400</u> <u>306,603</u>	166,154 6,432 <u>140,148</u> <u>312,735</u>	169,477 6,561 <u>142,951</u> <u>318,989</u>	172,867 6,692 <u>145,810</u> <u>325,369</u>	176,324 6,826 <u>148,726</u> <u>331,877</u>
37 38	EXCESS REVENUES OVER (UNDER) EXPENDITURES	<u>1,532</u>	<u>663</u>	<u>3,963</u>	<u>3,392</u>	<u>1,670</u>	<u>2,343</u>	<u>301</u>	<u>1,151</u>	<u>1,442</u>	<u>2,365</u>	<u>17,841</u>
30 39 40	FUND BALANCE - JANUARY 1	<u>0</u>	<u>1,532</u>	<u>2,195</u>	<u>6,158</u>	<u>9,550</u>	<u>11,220</u>	<u>13,562</u>	<u>13,863</u>	<u>15,014</u>	<u>16,456</u>	<u>18,821</u>
	FUND BALANCE - DECEMBER 31	<u>1,532</u>	<u>2,195</u>	<u>6,158</u>	<u>9,550</u>	<u>11,220</u>	<u>13,562</u>	<u>13,863</u>	<u>15,014</u>	<u>16,456</u>	<u>18,821</u>	36,663
	SEE CONSULTANT'S REPORT AND DISCLAIMER.											

EXHIBIT I - CASH FLOW FORECAST - GENERAL FUND

		<u>2029</u>	<u>2030</u>	<u>2031</u>	<u>2032</u>	<u>2033</u>	<u>2034</u>	<u>2035</u>	<u>2036</u>	<u>2037</u>	<u>2038</u>	<u>2039</u>	
1	INCREMENTAL SF UNITS DEVELOPED (SCHEDULE 1)	0	<u>0</u>	0	0	0	0	0	0	0	0	<u>0</u>	
2	CUMULATIVE SF UNITS DEVELOPED	109	109	109	109	109	109	109	109	109	109	109	
3	INCREMENTAL MF UNITS DEVELOPED (SCHEDULE 1)	<u>0</u>	<u>0</u>	<u>0</u>	<u>0</u>	<u>0</u>	<u>0</u>	<u>0</u>	<u>0</u>	<u>0</u>	<u>0</u>	<u>0</u>	
4	CUMULATIVE MF UNITS DEVELOPED	<u>321</u>	<u>321</u>	<u>321</u>	<u>321</u>	<u>321</u>	<u>321</u>	<u>321</u>	<u>321</u>	<u>321</u>	<u>321</u>	<u>321</u>	
5	INCREMENTAL COMMERCIAL SQ. FT DEVELOPED DISTRICT #3 (SCHEDULE 3)	<u>31,500</u>	<u>0</u>	<u>0</u>	<u>60,000</u>	<u>0</u>	<u>0</u>	32,000	<u>0</u>	<u>0</u>	<u>0</u>	<u>0</u>	
6	CUMULATIVE COMMERCIAL SQ. FT. DEVELOPED DISTRICT #3	<u>169,000</u>	<u>169,000</u>	<u>169,000</u>	229,000	<u>229,000</u>	<u>229,000</u>	<u>261,000</u>	<u>261,000</u>	<u>261,000</u>	<u>261,000</u>	<u>261,000</u>	
7	INCREMENTAL COMMERCIAL SQ. FT DEVELOPED DISTRICT #4 (SCHEDULE 5)	0	<u>30,000</u>	<u>35,000</u>	0	<u>30,000</u>	35,000	0	<u>30,000</u>	<u>170,400</u>	<u>0</u>	505.000	
8 9	CUMULATIVE COMMERCIAL SQ. FT. DEVELOPED DISTRICT #4	<u>194,600</u>	224,600	<u>259,600</u>	259,600	<u>289,600</u>	324,600	<u>324,600</u>	<u>354,600</u>	<u>525,000</u>	<u>525,000</u>	525,000	
10	ASSUMED MILL LEVY TRANSFER FROM VCMD #2	<u>10</u>	<u>10</u>	<u>10</u>	<u>10</u>	<u>10</u>	<u>10</u>	<u>10</u>	10	10	<u>10</u>	10	
11		<u>10</u> 10	<u>10</u> 10	<u>10</u> 10	<u>10</u> 10	10	10	<u>10</u> 10	<u>10</u> 10	<u>10</u> <u>10</u>	10	<u>10</u> <u>10</u>	
12		10	10	10	10	10	10	10	10	10	10	10	
13		6,596,902	8,186,254	8,186,254	8,349,979	8,349,979	8,516,979	8,516,979	8,687,318	8,687,318	8,861,065	8,861,065	
14	ASSESSED VALUATION VCMD #3	6,978,125	6,978,125	8,576,750	8,576,750	8,576,750	11,621,750	11,621,750	11,621,750	13,245,750	13,245,750	13,245,750	
15	ASSESSED VALUATION VCMD #4	12,449,700	14,225,950	14,225,950	<u>15,748,450</u>	17,524,700	<u>17,524,700</u>	<u>19,047,200</u>	<u>20,823,450</u>	<u>20,823,450</u>	<u>22,345,950</u>	24,122,200	
16													
17	ASSUMED ANNUAL OPERATION AND MAINTENANCE FEE (MF & SF)	<u>100</u>	<u>50</u>	<u>0</u>	<u>0</u>	<u>0</u>	<u>0</u>	<u>0</u>	<u>0</u>	<u>0</u>	<u>0</u>	<u>0</u>	
18						400	405	407	400				
19 20	ASSUMED ANNUAL IRRIGATION SYSTEM FEE (MF & SF)	<u>95</u>	<u>97</u>	<u>99</u>	<u>101</u>	<u>103</u>	<u>105</u>	<u>107</u>	<u>109</u>	<u>111</u>	<u>114</u>	<u>116</u>	
20	REVENUES:												
22	DEVELOPER CONTRIBUTION (REPAYMENT)	0	0	0	0	0	0	(55,000)	(70,000)	(80,000)	(90,000)	(100,000)	
23	TRANSFER FROM VCMD #2	65.969	81.863	81.863	83.500	83.500	85.170	85,170	86.873	86.873	88.611	88.611	
24	TRANSFER FROM VCMD #3	69,781	69,781	85,768	85,768	85,768	116,218	116,218	116,218	132,458	132,458	132,458	
25	TRANSFER FROM VCMD #4	124,497	142,260	142,260	157,485	175,247	175,247	190,472	208,235	208,235	223,460	241,222	
26	OPERATION AND MAINTENANCE FEE	43,000	21,500	0	0	0	0	0	0	0	0	0	
27		40,904	41,722	42,556	43,407	44,275	45,161	46,064	46,985	47,925	48,884	49,861	
28 29	INTEREST INCOME - OTHER @ 1/2% TOTAL REVENUES	<u>183</u> 344,334	<u>212</u> 357,337	273 352,718	<u>275</u> 370,434	<u>331</u> 389,121	445 422,240	<u>687</u> 383,611	<u>699</u> 389,010	<u>700</u> 396,190	<u>698</u> 404,109	<u>696</u> 412,847	
30		344,334	331,331	332,710	<u>370,434</u>	309,121	422,240	303,011	369,010	390,190	404,109	412,047	
30	EXPENDITURES - (PER PINNACLE CONSULTING)												
32	LANDSCAPING & IRRIGATION WATER SYSTEM	179.851	183.448	187.117	190,859	194.676	198,570	202,541	206.592	210.724	214.938	219.237	
33	MISCELLANEOUS 2% ANNUAL	6.963	7.102	7.244	7.389	7.537	7.687	7.841	7.998	8.158	8.321	8.487	
34	ADMINISTRATION INCREASES	151,701	154,735	157,829	160,986	164,206	167,490	170,839	174,256	177,741	181,296	184,922	
35	TOTAL EXPENDITURES	338,514	345,284	352,190	359,234	366,418	373,747	381,222	388,846	396,623	404,556	412,647	
36													
37	EXCESS REVENUES OVER (UNDER) EXPENDITURES	<u>5,820</u>	<u>12,053</u>	<u>528</u>	<u>11,200</u>	<u>22,702</u>	<u>48,493</u>	<u>2,389</u>	<u>164</u>	<u>(433)</u>	<u>(447)</u>	<u>200</u>	
38		26.602	40.400	E4 E90	<b>FF 0C 1</b>	66 005	00.007	437 400	420.040	140.042	430 500	420 422	
39 40	FUND BALANCE - JANUARY 1	<u>36,663</u>	42,483	<u>54,536</u>	55,064	66,265	<u>88,967</u>	<u>137,460</u>	<u>139,849</u>	<u>140,013</u>	<u>139,580</u>	<u>139,133</u>	
	FUND BALANCE - DECEMBER 31	42.483	54,536	55,064	66,265	88,967	137,460	139,849	140,013	139,580	139,133	139,333	
41	I OND BALANCE - DECEMBER 31	42,403	34,330	55,004	00,205	00,907	137,400	139,049	140,013	139,300	139,133	133,333	

		<u>2040</u>	<u>2041</u>	<u>2042</u>	<u>2043</u>	<u>2044</u>	<u>2045</u>	<u>2046</u>	<u>2047</u>	<u>2048</u>	<u>2049</u>	<u>2050</u>
1 2	INCREMENTAL SF UNITS DEVELOPED (SCHEDULE 1) CUMULATIVE SF UNITS DEVELOPED	<u>0</u> 109	<u>0</u> 109	<u>0</u> 109	<u>0</u> 109	<u>0</u> 109	<u>0</u> 109	<u>0</u> 109	<u>0</u> 109	<u>0</u> 109	<u>0</u> 109	<u>0</u> 109
3	INCREMENTAL MF UNITS DEVELOPED (SCHEDULE 1)	0	0	0	0	0	0	0	0	0	0	0
4	CUMULATIVE MF UNITS DEVELOPED	321	321	321	321	321	321	321	321	321	321	321
5	INCREMENTAL COMMERCIAL SQ. FT DEVELOPED DISTRICT #3 (SC	HEDULE 3) 0	0	0	0	0	0	0	0	0	0	0
6	CUMULATIVE COMMERCIAL SQ. FT. DEVELOPED DISTRICT #3	<u>261,000</u>	<u>261,000</u>	<u>261,000</u>	<u>261,000</u>	<u>261,000</u>	<u>261,000</u>	<u>261,000</u>	<u>261,000</u>	<u>261,000</u>	<u>261,000</u>	<u>261,000</u>
7	INCREMENTAL COMMERCIAL SQ. FT DEVELOPED DISTRICT #4 (SC		<u>0</u>	<u>0</u>	<u>0</u>	<u>0</u>	<u>0</u>	<u>0</u>	<u>0</u>	<u>0</u>	<u>0</u>	<u>0</u>
8	CUMULATIVE COMMERCIAL SQ. FT. DEVELOPED DISTRICT #4	<u>525,000</u>	525,000	525,000	525,000	525,000	525,000	525,000	525,000	525,000	<u>525,000</u>	<u>525,000</u>
9		10		40			40	40				40
10	ASSUMED MILL LEVY TRANSFER FROM VCMD #2 ASSUMED MILL LEVY TRANSFER FROM VCMD #3	<u>10</u> 10	<u>10</u>	<u>10</u>	<u>10</u> 10	<u>10</u> <u>10</u>	<u>10</u> 10	<u>10</u> 10	<u>10</u> 10	<u>10</u>	<u>10</u> 10	<u>10</u> 10
11 12	ASSUMED MILL LEVY TRANSFER FROM VCMD #3 ASSUMED MILL LEVY TRANSFER FROM VCMD #4	<u>10</u> 10	<u>10</u> 10	<u>10</u> 10	<u>10</u> 10	<u>10</u> 10	<u>10</u> 10	<u>10</u> 10	<u>10</u> 10	<u>10</u> 10	<u>10</u> 10	<u>10</u> 10
13	ASSOMED MILL LEVT TRANSPER FROM VOMD #4 ASSESSED VALUATION VCMD #2	9,038,286	9,038,286	9,219,052	9,219,052	9,403,433	<u>9,403,433</u>	9,591,501	9,591,501	<u>9,783,331</u>	9,783,331	9,978,998
14	ASSESSED VALUATION VCMD #2	13.245.750	13.245.750	13,245,750	13,245,750	<u>3,403,433</u> 13,245,750	<u>3,403,435</u> 13,245,750	13,245,750	13,245,750	13.245.750	13.245.750	13,245,750
15	ASSESSED VALUATION VCMD #4	24.122.200	32.770.000	32.770.000	32.770.000	32.770.000	32.770.000	32,770,000	32.770.000	32.770.000	32.770.000	32,770,000
16		<u> </u>	<u></u>	<u>,,</u>	<u>,,,</u>	<u>,,,</u>	<u>,,</u>	<u>,,,</u>	<u>,,,</u>	<u>,,</u>	<u>,,</u>	<u>,,</u>
17	ASSUMED ANNUAL OPERATION AND MAINTENANCE FEE (MF & S	F) <u>0</u>	<u>0</u>	<u>0</u>	<u>0</u>	<u>0</u>	<u>0</u>	<u>0</u>	<u>0</u>	<u>0</u>	<u>0</u>	<u>0</u>
18												
19	ASSUMED ANNUAL IRRIGATION SYSTEM FEE (MF & SF)	<u>118</u>	121	123	126	128	<u>131</u>	<u>133</u>	<u>136</u>	<u>139</u>	<u>141</u>	144
20												
21	REVENUES:											
22	DEVELOPER CONTRIBUTION (REPAYMENT)	(95,000)	(170,000)	(165,000)	(160,000)	(155,000)	(140,000)	(125,000)	0	0	0	0
23	TRANSFER FROM VCMD #2 TRANSFER FROM VCMD #3	90,383 132,458	90,383	92,191 132.458	92,191	94,034	94,034	95,915	95,915	97,833	97,833	99,790
24 25	TRANSFER FROM VCMD #3 TRANSFER FROM VCMD #4	241,222	132,458 327,700	327,700	132,458 327,700	132,458 327,700	132,458 327,700	132,458 327,700	132,458 327,700	132,458 327,700	132,458 327,700	132,458 327,700
26	OPERATION AND MAINTENANCE FEE	241,222	327,700	327,700	327,700	327,700	327,700	0	327,700	527,700	327,700	0
27	IRRIGATION SYSTEM REVENUES	50.858	51.876	52,913	53.971	55,051	56.152	57,275	58.420	59,589	60.781	61,996
28	INTEREST INCOME - OTHER @ 1/2%	697	695	714	730	732	728	760	836	1,495	2,125	2,714
29	TOTAL REVENUES	420,617	433,111	440,975	447,049	454,974	<u>471,072</u>	489,108	615,329	619,075	620,896	624,658
30												
31	EXPENDITURES - (PER PINNACLE CONSULTING)											
32	LANDSCAPING & IRRIGATION WATER SYSTEM	223,622	228,094	232,656	237,309	242,056	246,897	251,835	256,871	262,009	267,249	272,594
33		6 ANNUAL 8,657	8,830	9,007	9,187	9,371	9,558	9,749	9,944	10,143	10,346	10,553
34		CREASES 188,621	<u>192,393</u>	<u>196,241</u>	200,166	<u>204,169</u>	208,252	<u>212,417</u>	<u>216,666</u>	220,999	<u>225,419</u>	229,927
35	TOTAL EXPENDITURES	420,900	<u>429,318</u>	<u>437,904</u>	446,662	455,595	464,707	<u>474,001</u>	483,481	<u>493,151</u>	<u>503,014</u>	<u>513,074</u>
36 37	EXCESS REVENUES OVER (UNDER) EXPENDITURES	(282)	3,794	3,071	387	(621)	6,365	15,106	131,847	125,924	117,882	111,583
38		(202)	5,134	5,071	<u>301</u>	(021)	0,000	10,100	101,047	120,024	117,002	111,000
39	FUND BALANCE - JANUARY 1	139,333	139,051	142,845	145,916	146,303	145,682	152,047	167,153	299,000	424,923	542,805
40												
41	FUND BALANCE - DECEMBER 31	<u>139,051</u>	<u>142,845</u>	<u>145,916</u>	<u>146,303</u>	<u>145,682</u>	<u>152,047</u>	<u>167,153</u>	<u>299,000</u>	<u>424,923</u>	<u>542,805</u>	<u>654,389</u>

VISTA COMMONS METROPOLITAN DISTRICT #1 (SERVICE DISTRICT) CASH FLOW FORECAST - BUDGETARY BASIS GENERAL FUND FOR THE YEARS ENDING DECEMBER 31, 2018 - 2052

EXHIBIT I - CASH FLOW FORECAST - GENERAL FUND

	EXHIBIT I - CASH FLOW FORECAST - GENERAL FUND				
			<u>2051</u>	<u>2052</u>	TOTALS
1	INCREMENTAL SF UNITS DEVELOPED (SCHEDULE 1)		0	0	109
2	· · · · · · · · · · · · · · · · · · ·		109	109	109
	INCREMENTAL MF UNITS DEVELOPED (SCHEDULE 1)		0	0	321
	CUMULATIVE MF UNITS DEVELOPED (SCHEDOLE T)		321	321	<u>321</u> 321
	INCREMENTAL COMMERCIAL SQ. FT DEVELOPED DISTRIC			<u>321</u> 0	261,000
6	CUMULATIVE COMMERCIAL SQ. FT. DEVELOPED DISTRIC		<u>0</u> 261,000	261,000	261,000
7	INCREMENTAL COMMERCIAL SQ. FT. DEVELOPED DISTRIC		201,000	<u>201,000</u> 0	525,000
8	CUMULATIVE COMMERCIAL SQ. FT. DEVELOPED DISTRIC		525,000	525,000	525,000
о 9	COMULATIVE COMMERCIAL SQ. FI. DEVELOPED DISTRICT	#4	525,000	525,000	525,000
10	ASSUMED MILL LEVY TRANSFER FROM VCMD #2		10	10	
11	ASSUMED MILL LEVY TRANSFER FROM VCMD #2		10	10	
12	ASSUMED MILL LEVY TRANSFER FROM VCMD #4		10	<u>10</u> 10	
13	ASSESSED VALUATION VCMD #2			10,178,578	
14	ASSESSED VALUATION VCMD #2		13,245,750		
15	ASSESSED VALUATION VCMD #4		32,770,000		
16			<u></u>	<u></u>	
17	ASSUMED ANNUAL OPERATION AND MAINTENANCE FEE	(MF & SF)	<u>0</u>	<u>0</u>	
18		( )	_	-	
19	ASSUMED ANNUAL IRRIGATION SYSTEM FEE (MF & SF)		147	150	
20					
21	REVENUES:				
22	DEVELOPER CONTRIBUTION (REPAYMENT)		0	0	0
23	TRANSFER FROM VCMD #2		99,790	101,786	2,439,010
24	TRANSFER FROM VCMD #3		132,458	132,458	3,056,267
25	TRANSFER FROM VCMD #4		327,700	327,700	6,507,462
26	OPERATION AND MAINTENANCE FEE		0	0	441,170
27	IRRIGATION SYSTEM REVENUES		63,236	64,501	1,535,796
28	INTEREST INCOME - OTHER @ 1/2%		3,272	3,788	25,027
29	TOTAL REVENUES		626,455	<u>630,232</u>	<u>14,004,731</u>
30					
	EXPENDITURES - (PER PINNACLE CONSULTING)				
32	LANDSCAPING & IRRIGATION WATER SYSTEM		278,046	283,607	6,870,248
33	MISCELLANEOUS	2% ANNUAL	10,764	10,979	268,646
34	ADMINISTRATION	INCREASES	234,526	<u>239,217</u>	<u>6,011,900</u>
35	TOTAL EXPENDITURES		<u>523,336</u>	<u>533,803</u>	<u>13,150,794</u>
36			402 400	00 400	052 027
37	EXCESS REVENUES OVER (UNDER) EXPENDITURES		<u>103,120</u>	<u>96,429</u>	<u>853,937</u>
	FUND BALANCE - JANUARY 1		654,389	757,508	0
39 40	I UND DALANGE "JANUAR I I		034,309	101,000	<u>v</u>
	FUND BALANCE - DECEMBER 31		757,508	853,937	853,937
41			131,300	033,337	000,001

DRAFT DATED 7/9/2019 SUBJECT TO CHANGE & REVISION

FOR THE YEARS ENDING DECEMBER 31, 2019 - 2052

	EXHIBIT II - CASH FLOW FORECAST - DEBT SERVICE FUND ONLY	<u>2019</u>	<u>2020</u>	<u>2021</u>	<u>2022</u>	<u>2023</u>	<u>2024</u>	<u>2025</u>	<u>2026</u>	<u>2027</u>	<u>2028</u>	<u>2029</u>
3 4	INCREMENTAL SINGLE FAMILY UNITS (SCHEDULE 1) CUMULATIVE SINGLE FAMILY UNITS DEVELOPED INCREMENTAL MULTI FAMILY UNITS (SCHEDULE 1) CUMULATIVE MULTI FAMILY UNITS DEVELOPED ASSESSED VALUATION (SCH. 1)	0 0 0 0 0	0 0 0 0	50 50 0 0 0	59 <u>109</u> 0 0 0	<u>0</u> <u>109</u> <u>129</u> 1,461,283	0 <u>109</u> 0 <u>129</u> 3,284,486	0 <u>109</u> <u>98</u> 227 4,991,525	0 <u>109</u> 0 <u>227</u> 5,091,355	0 <u>109</u> 0 <u>227</u> 6,467,551	0 <u>109</u> <u>94</u> <u>321</u> 6,596,902	0 <u>109</u> 0 <u>321</u> 6,596,902
6	MILL LEVY	<u>50.00</u>	<u>50.00</u>	<u>50.00</u>	<u>50.00</u>	50.00	50.00	50.00	<u>50.00</u>	50.00	50.00	<u>50.00</u>
7 8	REVENUES:											
9	PROPERTY TAXES (50 MILLS)	0	0	0	0	73,064	164,224	249,576	254,568	323,378	329,845	329,845
10	SPECIFIC OWNERSHIP TAXES @ 6% OF PROP. TAXES	0	0	0	0	4,384	9,853	14,975	15,274	19,403	19,791	19,791
11	INTEREST INCOME - OTHER @ 1/2%	<u>0</u>	<u>0</u>	0	<u>0</u>	0	309	<u>9</u>	<u>79</u>	<u>156</u>	<u>151</u>	<u>165</u>
12 13	TOTAL REVENUES	<u>0</u>	<u>0</u>	<u>0</u>	<u>0</u>	<u>77,448</u>	<u>174,386</u>	<u>264,560</u>	<u>269,921</u>	<u>342,936</u>	<u>349,787</u>	<u>349,801</u>
	EXPENDITURES:											
15	1.5% WELD COUNTY TREASURER'S COLLECTION FEE	0	0	0	0	1,096	2,463	3,744	3,819	4,851	4,948	4,948
16	TRANSFER TO VCMD #1	0	0	0	0	14,613	32,845	49,915	50,914	64,676	65,969	65,969
17	SERIES 2023 G.O. BONDS DEBT SERVICE (SCH. 2)	0	0	0	0	0	197,000	194,900	197,800	195,400	198,000	195,300
18	SERIES 2026 G.O. BONDS DEBT SERVICE (SCH. 2)	0	0	0	0	0	0	0	0	75,000	74,100	73,200
19 22	SERIES 2029 G.O. BONDS DEBT SERVICE (SCH. 2) ALLOWANCE FOR ADMINISTRATION	0	0	0	0 0	0	0	0	0	0	0	0
23	BOND PAYING AGENT FEES	0	<u>0</u>	<u>0</u>	<u>0</u>	0	2,000	2,000	2,000	4,000	4,000	4,000
24	TOTAL EXPENDITURES	ŏ	ŏ	ŏ	Ö	15,70 <u>9</u>	234,308	250,559	254,532	343,926	347,017	343,417
25		-	-	-	-							
	EXCESS REVENUES OVER (UNDER) EXPENDITURES	<u>0</u>	<u>0</u>	<u>o</u>	<u>0</u>	<u>61,739</u>	<u>(59,922)</u>	<u>14,001</u>	<u>15,389</u>	(990)	<u>2,770</u>	<u>6,384</u>
27												
28 29	BOND PROCEEDS AND INFRASTRUCTURE REIMBURSEMENTS TO DEVELOPER: INFRASTRUCTURE REIMBURSEMENT TO DEVELOPER FROM NET G.O. BOND PROCEEDS	0	0	0	0	(2 511 000)	0	0	(020,000)	0	0	(4.000 500)
29 30	INFRASTRUCTORE REIMBORSEMENT TO DEVELOPER FROM NET G.O. BOND PROCEEDS	0	0	0	0	(2,511,000)	0	0	(930,000) 0	0	0	(1,069,500) 0
31	PROCEEDS FROM G.O. BONDS (SCH. 2)	0	0	0	0	2,700,000	0	0	1,000,000	0	0	1,150,000
32	COSTS OF BOND ISSUANCE @ 7%	0	<u>0</u>	0	<u>0</u>	(189,000)	<u>0</u>	<u>0</u>	(70,000)	<u>0</u>	<u>0</u>	(80,500)
33	TOTAL BOND PROCEEDS AND REIMBURSEMENT TO DEVELOPER FOR INFRASTRUCTUR	0	0	<u>0</u> 0	<u>0</u> 0	<u>0</u>	0	0	<u>0</u>	0	0	<u>0</u>
34				-		-						
35 36	FUND BALANCE - JANUARY 1	<u>0</u>	<u>0</u>	<u>0</u>	<u>0</u>	<u>0</u>	<u>61,739</u>	<u>1,817</u>	<u>15,818</u>	<u>31,207</u>	<u>30,217</u>	<u>32,988</u>
	FUND BALANCE - DECEMBER 31	<u>0</u>	<u>0</u>	<u>0</u>	<u>0</u>	<u>61,739</u>	<u>1,817</u>	<u>15,818</u>	<u>31,207</u>	<u>30,217</u>	<u>32,988</u>	<u>39,372</u>
	TOTAL NON-RATED G.O. BONDS OUTSTANDING @ 12/31	0	<u>0</u>	<u>0</u>	0	2,700,000	2,665,000	2,630,000	3,590,000	3,535,000	3,475,000	4,565,000
40	% OF NON-RATED G.O. BONDS OUTSTANDING/ASSESSED VALUE	0.00%	0.00%	0.00%	0.00%	82.20%	53.39%	51.66%	55.51%	53.59%	52.68%	55.76%

#### EXHIBIT II - CASH FLOW FORECAST - DEBT SERVICE FUND ONLY

	EARIDIT II - CASH FLOW FORECAST - DEBT SERVICE FUND ONLT	<u>2030</u>	<u>2031</u>	2032	<u>2033</u>	<u>2034</u>	2035	<u>2036</u>	<u>2037</u>	<u>2038</u>	<u>2039</u>
1 2 3 4 5 6	INCREMENTAL SINGLE FAMILY UNITS (SCHEDULE 1) CUMULATIVE SINGLE FAMILY UNITS DEVELOPED INCREMENTAL MULTI FAMILY UNITS (SCHEDULE 1) CUMULATIVE MULTI FAMILY UNITS DEVELOPED ASSESSED VALUATION (SCH. 1) MILL LEVY	<u>0</u> <u>109</u> <u>321</u> <u>8,186,254</u> <u>50.00</u>	0 <u>109</u> <u>321</u> <u>8,186,254</u> <u>50.00</u>	0 <u>109</u> <u>321</u> 8,349,979 50.00	0 <u>109</u> <u>321</u> 8,349,979 50.00	0 <u>109</u> <u>321</u> <u>8,516,979</u> <u>50.00</u>	0 <u>109</u> <u>321</u> <u>8,516,979</u> <u>50.00</u>	0 <u>109</u> <u>321</u> <u>8,687,318</u> <u>50.00</u>	0 <u>109</u> <u>321</u> <u>8,687,318</u> <u>50.00</u>	<u>0</u> <u>109</u> <u>321</u> <u>8,861,065</u> <u>50.00</u>	0 <u>109</u> <u>321</u> <u>8,861,065</u> <u>50.00</u>
7											
8 9 10 11 12 13	INTEREST INCOME - OTHER @ 1/2% TOTAL REVENUES	409,313 24,559 <u>197</u> <b>434,068</b>	409,313 24,559 <u>128</u> <b>433,999</b>	417,499 25,050 <u>82</u> <b>442,631</b>	417,499 25,050 <u>45</u> <b>442,594</b>	425,849 25,551 <u>10</u> <b>451,410</b>	425,849 25,551 <u>13</u> <b>451,413</b>	434,366 26,062 <u>21</u> <b>460,449</b>	434,366 26,062 <u>72</u> 460,500	443,053 26,583 <u>106</u> <b>469,742</b>	443,053 26,583 <u>163</u> <b>469,799</b>
	EXPENDITURES:										
14 15 16 17 18 19 22 23 24 25 26 27 28 29 30 31 32 33	1.5% WELD COUNTY TREASURER'S COLLECTION FEE TRANSFER TO VCMD #1 SERIES 2023 G.O. BONDS DEBT SERVICE (SCH. 2) SERIES 2026 G.O. BONDS DEBT SERVICE (SCH. 2) SERIES 2029 G.O. BONDS DEBT SERVICE (SCH. 2) ALLOWANCE FOR ADMINISTRATION BOND PAYING AGENT FEES <b>TOTAL EXPENDITURES</b>	6,140 81,863 197,600 72,300 0 <u>6,000</u> <u>447,902</u> (13,834) 0 0 0 0 0 0	6,140 81,863 194,600 71,400 83,100 <u>6,000</u> 443,102 (9,103) 0 0 0 0 0 0	6,262 83,500 196,600 75,500 0 <u>6,000</u> <u>450,062</u> (7.431) 0 0 0 0 0 0	6,262 83,500 198,300 74,300 0 <u>6,000</u> 449,662 (7.068) 0 0 0 0 0 0	6,388 85,170 194,700 73,100 <u>6,000</u> <u>450,758</u> <u>652</u> 0 0 0 0 0	6,388 85,170 196,100 71,900 0 <u>6,000</u> 449,758 1.655 0 0 0 0 0 0	6,515 86,873 197,200 70,700 0 <u>6,000</u> 450,289 10,160 0 0 0 0 0	6,515 86,873 198,000 74,500 0 <u>6,000</u> 453,689 <u>6,811</u> 0 0 0 0 0	6,646 88,611 198,500 73,000 <u>6,000</u> <u>6,000</u> <u>458,356</u> <u>11,386</u> 0 0 0 0 0	6,646 88,611 193,700 71,500 84,100 0 <u>6,000</u> 450,556 19,243 0 0 0 0
34 35	FUND BALANCE - JANUARY 1	<u>39,372</u>	<u>25,538</u>	<u>16,435</u>	<u>9.003</u>	<u>1.935</u>	<u>2,587</u>	<u>4,242</u>	<u>14,403</u>	<u>21,214</u>	32,600
36 37 38	FUND BALANCE - DECEMBER 31	<u>25,538</u>	<u>16,435</u>	9.003	<u>1,935</u>	2,587	4,242	<u>14,403</u>	21,214	32,600	<u>51,843</u>
	TOTAL NON-RATED G.O. BONDS OUTSTANDING @ 12/31 % OF NON-RATED G.O. BONDS OUTSTANDING/ASSESSED VALUE	<u>4,485,000</u> <u>54.79%</u>	<u>4,405,000</u> <u>52.75%</u>	<u>4,315,000</u> <u>51.68%</u>	<u>4,220,000</u> <u>49.55%</u>	<u>4,120,000</u> <u>48.37%</u>	<u>4,015,000</u> <u>46.22%</u>	<u>3,905,000</u> <u>44.95%</u>	<u>3,785,000</u> <u>42.71%</u>	<u>3,655,000</u> <u>41.25%</u>	<u>3,525,000</u> <u>39.00%</u>

#### EXHIBIT II - CASH FLOW FORECAST - DEBT SERVICE FUND ONLY

		<u>2040</u>	<u>2041</u>	<u>2042</u>	<u>2043</u>	<u>2044</u>	<u>2045</u>	<u>2046</u>	<u>2047</u>	<u>2048</u>	<u>2049</u>	<u>2050</u>
1 2 3 4	INCREMENTAL SINGLE FAMILY UNITS (SCHEDULE 1) CUMULATIVE SINGLE FAMILY UNITS DEVELOPED INCREMENTAL MULTI FAMILY UNITS (SCHEDULE 1) CUMULATIVE MULTI FAMILY UNITS DEVELOPED	0 <u>109</u> 0 321										
5 6 7	ASSESSED VALUATION (SCH. 1) MILL LEVY	9,038,286 50.00	<u>9,038,286</u> <u>50.00</u>	9,219,052 50.00	<u>9,219,052</u> <u>50.00</u>	<u>9,403,433</u> <u>50.00</u>	<u>9,403,433</u> <u>50.00</u>	<u>9,591,501</u> <u>50.00</u>	<u>9,591,501</u> <u>50.00</u>	9,783,331 50.00	<u>9,783,331</u> <u>50.00</u>	<u>9,978,998</u> <u>50.00</u>
8	REVENUES:											
9 10 11	PROPERTY TAXES (50 MILLS) SPECIFIC OWNERSHIP TAXES @ 6% OF PROP. TAXES INTEREST INCOME - OTHER @ 1/2%	451,914 27,115 <u>259</u>	451,914 27,115 <u>382</u>	460,953 27,657 <u>523</u>	460,953 27,657 <u>671</u>	470,172 28,210 <u>818</u>	470,172 28,210 1,006	479,575 28,775 1,223	479,575 28,775 1,462	489,167 29,350 1,712	489,167 29,350 1,992	498,950 29,937 2,291
12 13	TOTAL REVENUES	<u>479,288</u>	<u>479,412</u>	<u>489,133</u>	<u>489,281</u>	<u>499,200</u>	<u>499,388</u>	<u>509,573</u>	<u>509,812</u>	<u>520,229</u>	<u>520,508</u>	<u>531,177</u>
15	EXPENDITURES: 1.5% WELD COUNTY TREASURER'S COLLECTION FEE TRANSFER TO VCMD #1	6,779 90,383	6,779 90,383	6,914 92,191	6,914 92,191	7,053 94,034	7,053 94,034	7,194 95,915	7,194 95,915	7,337 97,833	7,337 97.833	7,484 99,790
16 17 18	SERIES 2023 G.O. BONDS DEBT SERVICE (SCH. 2) SERIES 2026 G.O. BONDS DEBT SERVICE (SCH. 2)	90,383 193,900 75,000	90,383 193,800 73,200	92,191 198,400 71,400	92,191 197,400 74,600	94,034 196,100 72,500	94,034 194,500 70,400	197,600 73,300	95,915 195,100 70,900	97,833 197,300 73,500	97,833 193,900 70,800	99,790 195,200 73,100
19 22	SERIES 2029 G.O. BONDS DEBT SERVICE (SCH. 2) ALLOWANCE FOR ADMINISTRATION	82,600 0	81,100 0	84,600 0	82,800 0	86,000 0	83,900 0	81,800 0	84,700 0	82,300 0	84,900 0	82,200 0
23 24 25	BOND PAYING AGENT FEES TOTAL EXPENDITURES	<u>6,000</u> <b>454,662</b>	<u>6,000</u> <b>451,262</b>	<u>6,000</u> <u>459,505</u>	<u>6,000</u> <b>459,905</b>	<u>6,000</u> <u>461,687</u>	<u>6,000</u> <b>455,887</b>	<u>6,000</u> <u>461,809</u>	<u>6,000</u> <b>459,809</b>	<u>6,000</u> <b>464,271</b>	<u>6,000</u> <b>460,771</b>	<u>6,000</u> <u>463,774</u>
26 27	EXCESS REVENUES OVER (UNDER) EXPENDITURES	24,627	<u>28,150</u>	<u>29,628</u>	<u>29,376</u>	<u>37,513</u>	<u>43,501</u>	<u>47,764</u>	<u>50,003</u>	<u>55,958</u>	<u>59,738</u>	<u>67,403</u>
28	BOND PROCEEDS AND INFRASTRUCTURE REIMBURSEMENTS TO DEVELOPER:											
29 30	INFRASTRUCTURE REIMBURSEMENT TO DEVELOPER FROM NET G.O. BOND PROCEEDS INFRASTRUCUTRE REIMBURSEMENT TO DEVELOPER FROM EXCESS CASH	0 0										
31	PROCEEDS FROM G.O. BONDS (SCH. 2)	0	0	0	0	0	0	0	0	0	0	0
32 33 34	COSTS OF BOND ISSUANCE @ 7% TOTAL BOND PROCEEDS AND REIMBURSEMENT TO DEVELOPER FOR INFRASTRUCTUF	<u>0</u>	<u>0</u> 0	<u>0</u> 0	<u>0</u> 0	<u>0</u>	<u>0</u> 0	<u>0</u> <u>0</u>	<u>0</u> 0	<u>0</u>	<u>0</u> 0	<u>0</u> 0
	FUND BALANCE - JANUARY 1	<u>51,843</u>	<u>76,470</u>	<u>104,620</u>	<u>134,248</u>	<u>163,624</u>	<u>201,137</u>	<u>244,638</u>	<u>292,402</u>	<u>342,405</u>	<u>398,363</u>	<u>458,100</u>
37 38	FUND BALANCE - DECEMBER 31	<u>76,470</u>	<u>104,620</u>	<u>134,248</u>	<u>163,624</u>	<u>201,137</u>	<u>244,638</u>	<u>292,402</u>	<u>342,405</u>	<u>398,363</u>	<u>458,100</u>	<u>525,503</u>
39	TOTAL NON-RATED G.O. BONDS OUTSTANDING @ 12/31 % OF NON-RATED G.O. BONDS OUTSTANDING/ASSESSED VALUE	<u>3,385,000</u> <u>37.45%</u>	<u>3,240,000</u> <u>35.14%</u>	<u>3,080,000</u> <u>33.41%</u>	<u>2,910,000</u> <u>30.95%</u>	<u>2,730,000</u> <u>29.03%</u>	<u>2,545,000</u> <u>26.53%</u>	<u>2,345,000</u> <u>24.45%</u>	<u>2,135,000</u> <u>21.82%</u>	<u>1,910,000</u> <u>19.52%</u>	<u>1,675,000</u> <u>16.79%</u>	<u>1,425,000</u> <u>14.28%</u>

#### EXHIBIT II - CASH FLOW FORECAST - DEBT SERVICE FUND ONLY

		<u>2051</u>	<u>2052</u>	TOTALS
1 2 3 4 5 6 7	INCREMENTAL SINGLE FAMILY UNITS (SCHEDULE 1) CUMULATIVE SINGLE FAMILY UNITS DEVELOPED INCREMENTAL MULTI FAMILY UNITS (SCHEDULE 1) CUMULATIVE MULTI FAMILY UNITS DEVELOPED ASSESSED VALUATION (SCH. 1) MILL LEVY	0 109 0 321 9,978,998 50.00	0 109 0 321 10,178,578 50.00	<u>109</u> <u>109</u> <u>321</u> <u>321</u> 10,178,578
8 9 10 11 12 13	REVENUES: PROPERTY TAXES (50 MILLS) SPECIFIC OWNERSHIP TAXES @ 6% OF PROP. TAXES INTEREST INCOME - OTHER @ 1/2% TOTAL REVENUES	498,950 29,937 <u>2,628</u> <u>531,514</u>	508,929 30,536 <u>2,941</u> <b>542,406</b>	12,195,049 731,703 <u>19,614</u> <b>12,946,365</b>
	EXPENDITURES: 1.5% WELD COUNTY TREASURER'S COLLECTION FEE TRANSFER TO VCMD #1 SERIES 2023 G.O. BONDS DEBT SERVICE (SCH. 2) SERIES 2026 G.O. BONDS DEBT SERVICE (SCH. 2) SERIES 2029 G.O. BONDS DEBT SERVICE (SCH. 2) ALLOWANCE FOR ADMINISTRATION BOND PAYING AGENT FEES TOTAL EXPENDITURES	7,484 99,790 195,900 75,100 84,500 0 <u>6,000</u> <b>468,774</b>	7,634 101,786 196,000 71,800 81,500 0 <u>6,000</u> <b>464,720</b>	182,926 2,439,010 5,688,800 1,896,100 1,917,600 0 <u>156,000</u> <b>12,280,435</b>
26	EXCESS REVENUES OVER (UNDER) EXPENDITURES	<u>62,740</u>	77,686	<u>665,930</u>
27 28 29 30 31 32 33 34	BOND PROCEEDS AND INFRASTRUCTURE REIMBURSEMENTS TO DEVELOPER: INFRASTRUCTURE REIMBURSEMENT TO DEVELOPER FROM NET G.O. BOND PROCEEDS INFRASTRUCUTRE REIMBURSEMENT TO DEVELOPER FROM EXCESS CASH PROCEEDS FROM G.O. BONDS (SCH. 2) COSTS OF BOND ISSUANCE @ 7% TOTAL BOND PROCEEDS AND REIMBURSEMENT TO DEVELOPER FOR INFRASTRUCTUF	0 0 0 <u>0</u> <b>0</b>	0 0 0 <u>0</u> <u>0</u>	(4,510,500) 0 4,850,000 <u>(339,500)</u> <u>0</u>
	FUND BALANCE - JANUARY 1	<u>525,503</u>	588,244	<u>0</u>
	FUND BALANCE - DECEMBER 31	<u>588,244</u>	<u>665,930</u>	<u>665,930</u>
	TOTAL NON-RATED G.O. BONDS OUTSTANDING @ 12/31 % OF NON-RATED G.O. BONDS OUTSTANDING/ASSESSED VALUE	<u>1,155,000</u> <u>11.35%</u>	<u>875,000</u> <u>8.60%</u>	

#### VISTA COMMONS METROPOLITAN DISTRICT # 2 FORECASTED BUILDOUT AND ASSESSED VALUATION FOR THE YEARS ENDING DECEMBER 31, 2019 THROUGH 2029

#### DRAFT DATED 7/9/2019 SUBJECT TO CHANGE & REVISION

#### SCHEDULE 1 - DEVELOPERS ESTIMATED BUILDOUT AND ASSESSED VALUATION FROM BUILDOUT

BUILDOUT/LANDUSE (INCLUDING	LOT VALU	ES):													
Description of Units/Planning Area	Planned Number <u>Units</u>	Average Per <u>Unit</u>	Total Gross Sq. Ft <u>Volume</u>	<u>2019</u>	<u>2020</u>	<u>2021</u>	<u>2022</u>	<u>2023</u>	<u>2024</u>	<u>2025</u>	<u>2026</u>	<u>2027</u>	<u>2028</u>	<u>2029</u>	TOTALS
Residential SingleFamily Multi Family Total Incremental MF Total Cumulative MF SOURCE: Pinnacle Consulting Gr	109 <u>321</u> <u>430</u> roup, Inc.	375,000 <u>160,000</u> <u>214,500</u>	40,875,000 <u>51,360,000</u> <u>92,235,000</u>	0 0 0 0	0 0 0 0	50 0 50 50	59 <u>0</u> <u>59</u> <u>109</u>	0 <u>129</u> <u>129</u> <u>238</u>	0 <u>0</u> 238	0 <u>98</u> <u>98</u> <u>336</u>	0 0 0 <u>336</u>	0 0 <u>0</u> <u>336</u>	0 <u>94</u> <u>94</u> <u>430</u>	0 <u>0</u> <u>430</u>	109 <u>321</u> <u>430</u> <u>430</u>
Estimated Values (Uninflated): SingleFamily Multi Family Estimated Value Of Buildout - Entir Estimated Value Of Buildout - Entir			rice Inflates 2% annually beg	0 0 0 0	0 0 0 0	18,750,000 <u>0</u> <u>18,750,000</u> <u>19,897,650</u>	22,125,000 <u>0</u> <u>22,125,000</u> <u>23,948,812</u>	0 <u>20.640,000</u> <u>20.640,000</u> <u>22,788,228</u>	0 0 0 0	0 <u>15,680,000</u> <u>15,680,000</u> <u>18,011,391</u>	0 0 0 0	0 0 0 0	0 <u>15.040,000</u> <u>15.040,000</u> <u>18.333,676</u>	0 0 0 0	40,875,000 <u>51,360,000</u> <u>92,235,000</u> 102,979,757
Proj. Assessed Value - Incremental Multi Family Total Incremental Assessed Valuation Proj. Assessed Value By Year - Curr Proj. Assessed Value By Year - Curr	n - All Source nulative (Un	ninflated):	er Yea beg in 2020):	0 0 0 0	0 0 0 0	<u>1,432,631</u> <u>1,432,631</u> <u>1,432,631</u> <u>1,461,283</u>	<u>1,724,314</u> <u>1,724,314</u> <u>3,156,945</u> <u>3,284,486</u>	<u>1,640,752</u> <u>1,640,752</u> <u>4,797,698</u> <u>4,991,525</u>	0 0 4.797,698 5.091,355	<u>1,296,820</u> <u>1,296,820</u> <u>6,094,518</u> <u>6,467,551</u>	<u>0</u> <u>0</u> <u>6,094,518</u> <u>6,596,902</u>	0 0 6.094.518 6.596.902	<u>1,320,025</u> <u>1,320,025</u> <u>7,414,542</u> <u>8,186,254</u>	<u>0</u> <u>0</u> <u>7,414,542</u> <u>8,186,254</u>	<u>7,414,542</u> <u>7,414,542</u> <u>7,414,542</u> <u>8,186,254</u>
Year Assessed Valuation Certified	To VCMD #2	2		2020	2021	2022	2023	2024	2025	2026	2027	2028	2029	2030	
Year Taxes Received By VCMD #2				2021	2022	2023	2024	2025	2026	2027	2028	2029	2030	2031	

#### SCHEDULE 2 - GENERAL OBLIGATION BOND ISSUES AND DEBT SERVICE REQUIREMENTS

#### BOND ISSUES

SIZE OF GENERA BOND ISSUE DATE 12/01/2023 NON-RATED 12/01/2026 NON-RATED 12/01/2029 NON-RATED TOTALS DETAILED ANNUAL DEBT	NET PROCEEDS 2,511,000 930,000 <u>1,069,500</u> <b>4,510,500</b>	189,000         2,700,000           70,000         1,000,000           80,500         1,150,000           339,500         4,850,000	2019 0 0 <u>0</u> 0	2020 0 0 0 0 0	2021 0 0 0 <u>0</u> 0	2022 0 0 0 0 0	2023 0 0 <u>0</u> <u>0</u>	2024 197,000 0 <u>0</u> 197,000	2025 194,900 0 <u>0</u> 194,900	2026 197,800 0 <u>0</u> 197,800	2027 195,400 75,000 <u>0</u> 270,400	2028 198,000 74,100 <u>0</u> 272,100
12/01/2023 NON-RATED	NEW \$ 30 YR	PRINCIPAL INTEREST @ 6.0% TOTAL DEBT SERVICE TOTAL LTD. G.O. BONDS OUTSTANDING @ 12/31	0 <u>0</u> 0	0 <u>0</u> 0	0 <u>0</u> 0	<u>0</u> 0 0	<u>0</u> <u>0</u> 2,700,000	35,000 <u>162,000</u> <u>197,000</u> 2,665,000	35,000 <u>159,900</u> <u>194,900</u> 2,630,000	40,000 <u>157,800</u> <u>197,800</u> 2,590,000	40,000 <u>155,400</u> <u>195,400</u> 2,550,000	45,000 <u>153,000</u> <u>198,000</u> 2,505,000
12/01/2026 NON-RATED	NEW \$ 30 YR	PRINCIPAL INTEREST @ 6.0% TOTAL DEBT SERVICE TOTAL LTD. G.O. BONDS OUTSTANDING @ 12/31	0 <u>0</u> 0	0 <u>0</u> 0	0 <u>0</u> 0	0 <u>0</u> 0	0 <u>0</u> 0	0 <u>0</u> 0	0 <u>0</u> 0	0 <u>0</u> 1,000,000	15,000 <u>60,000</u> <u>75,000</u> 985,000	15,000 <u>59,100</u> <u>74,100</u> 970,000
12/01/2029 NON-RATED	NEW \$ 30 YR	PRINCIPAL INTEREST @ 6.0% TOTAL DEBT SERVICE TOTAL LTD. G.O. BONDS OUTSTANDING @ 12/31	0 <u>0</u> 0	0 <u>0</u> 0	0 <u>0</u> 0	0 <u>0</u> 0 0	0 <u>0</u> 0	0 <u>0</u> 0	0 <u>0</u> 0	0 <u>0</u> 0	0 <u>0</u> 0	0 <u>0</u> 0
			<u>0</u>	<u>0</u>	<u>0</u>	<u>0</u>	<u>2,700,000</u>	<u>2,665,000</u>	<u>2,630,000</u>	<u>3,590,000</u>	<u>3,535,000</u>	<u>3,475,000</u>

#### SEE CONSULTANT'S REPORT AND DISCLAIMER.

DRAFT DATED 7/9/2019 SUBJECT TO CHANGE & REVISION

#### SCHEDULE 2 - GENERAL OBLIGATION BOND ISSUES AND DEBT SERVICE REQUIREMENTS

#### BOND ISSUES

SIZE OF GENERA	AL OBLIGATI	ON BOND ISSUES											
BOND		GROSS											
ISSUE	NET	OTHER BOND											
DATE	PROCEEDS	COSTS ISSUE		<u>2029</u>	<u>2030</u>	<u>2031</u>	<u>2032</u>	<u>2033</u>	<u>2034</u>	<u>2035</u>	<u>2036</u>	<u>2037</u>	<u>2038</u>
12/01/2023 NON-RATED	2,511,000	189,000 2,700,00		195,300	197,600	194,600	196,600	198,300	194,700	196,100	197,200	198,000	198,500
12/01/2026 NON-RATED	930,000	70,000 1,000,00		73,200	72,300	71,400	75,500	74,300	73,100	71,900	70,700	74,500	73,000
12/01/2029 NON-RATED	<u>1,069,500</u>	<u>80,500</u> <u>1,150,00</u>		<u>0</u>	84,000	<u>83,100</u>	<u>82,200</u>	<u>81,300</u>	<u>85,400</u>	<u>84,200</u>	<u>83,000</u>	<u>81,800</u>	85,600
TOTALS	4,510,500	339,500 4,850,00	)	<u>268,500</u>	<u>437,900</u>	<u>432,200</u>	<u>436,500</u>	<u>435,200</u>	<u>438,600</u>	<u>436,400</u>	<u>433,900</u>	<u>436,100</u>	442,700
DETAILED ANNUAL DEB	I SERVICE R	EQUIREMENTS:											
12/01/2023 NON-RATED	NEW \$	PRINCIPAL		45,000	50,000	50,000	55,000	60,000	60,000	65.000	70,000	75,000	80,000
	30 YR	INTEREST @ 6.0%		150,300	147,600	144,600	141,600	138,300	134,700	131,100	127,200	123,000	118,500
		TOTAL DEBT SERVICE		195,300	197,600	194,600	196,600	198,300	194,700	196,100	197,200	198,000	198,500
		TOTAL LTD. G.O. BOND	S OUTSTANDING @ 12/31	2,460,000	2,410,000	2,360,000	2,305,000	2,245,000	2,185,000	2,120,000	2,050,000	1,975,000	1,895,000
12/01/2026 NON-RATED	NEW \$			15,000	15,000	15,000	20,000	20,000	20,000	20,000	20,000	25,000	25,000
	30 YR	INTEREST @ 6.0% TOTAL DEBT SERVICE		<u>58,200</u>	<u>57.300</u>	<u>56,400</u>	<u>55,500</u>	<u>54.300</u> 74.200	<u>53,100</u>	<u>51,900</u>	<u>50,700</u>	<u>49.500</u> 74.500	<u>48.000</u> 72.000
			S OUTSTANDING @ 12/31	<u>73,200</u> 955,000	<u>72,300</u> 940,000	<u>71,400</u> 925,000	<u>75,500</u> 905,000	<u>74,300</u> 885,000	<u>73,100</u> 865,000	<u>71,900</u> 845,000	<u>70,700</u> 825,000	<u>74,500</u> 800,000	<u>73.000</u> 775,000
		TOTAL LTD. G.O. BOINL	S OUTSTANDING @ 12/31	955,000	940,000	925,000	905,000	865,000	865,000	645,000	825,000	800,000	775,000
12/01/2029 NON-RATED	NEW \$	PRINCIPAL		0	15,000	15,000	15,000	15,000	20,000	20,000	20,000	20,000	25,000
	30 YR	INTEREST @ 6.0%		0	69,000	68,100	67,200	66,300	65,400	64,200	63,000	61,800	60,600
		TOTAL DEBT SERVICE		0	84,000	83,100	82,200	81,300	85,400	84,200	83,000	81,800	85,600
		TOTAL LTD. G.O. BOND	S OUTSTANDING @ 12/31	1,150,000	1,135,000	1,120,000	1,105,000	1,090,000	1,070,000	1,050,000	1,030,000	1,010,000	985,000
				<u>4,565,000</u>	<u>4,485,000</u>	<u>4,405,000</u>	<u>4,315,000</u>	4,220,000	<u>4,120,000</u>	<u>4,015,000</u>	<u>3,905,000</u>	<u>3,785,000</u>	<u>3,655,000</u>

#### SCHEDULE 2 - GENERAL OBLIGATION BOND ISSUES AND DEBT SERVICE REQUIREMENTS

#### BOND ISSUES

SIZE OF GENER	AL OBLIGATI	ON BOND ISS	SUES											
BOND			GROSS											
ISSUE	NET	OTHER	BOND											
DATE	PROCEEDS	COSTS	ISSUE		<u>2039</u>	<u>2040</u>	<u>2041</u>	<u>2042</u>	<u>2043</u>	<u>2044</u>	<u>2045</u>	<u>2046</u>	<u>2047</u>	<u>2048</u>
12/01/2023 NON-RATED	2,511,000	189,000	2,700,000		193,700	193,900	193,800	198,400	197,400	196,100	194,500	197,600	195,100	197,300
12/01/2026 NON-RATED	930,000	70,000	1,000,000		71,500	75,000	73,200	71,400	74,600	72,500	70,400	73,300	70,900	73,500
12/01/2029 NON-RATED	<u>1,069,500</u>	80,500	1,150,000		<u>84,100</u>	<u>82,600</u>	<u>81,100</u>	<u>84,600</u>	<u>82,800</u>	86,000	<u>83,900</u>	<u>81,800</u>	<u>84,700</u>	<u>82,300</u>
TOTALS	4,510,500	339,500	4,850,000		<u>433,400</u>	<u>434,100</u>	<u>429,200</u>	<u>439,000</u>	<u>437,600</u>	440,600	<u>432,700</u>	<u>434,500</u>	<u>435,400</u>	<u>435,400</u>
DETAILED ANNUAL DEB			re.											
DETAILED ANNOAL DEB	I SERVICE R		15:											
12/01/2023 NON-RATED	NEW \$	PRINCIPAL			80,000	85,000	90,000	100,000	105,000	110,000	115,000	125,000	130,000	140,000
	30 YR	INTEREST @	0 6.0%		113,700	108,900	103,800	98,400	92,400	86,100	79,500	72,600	<u>65,100</u>	57,300
		TOTAL DEB			193,700	193,900	193,800	198,400	<u>197,400</u>	<u>196,100</u>	194,500	<u>197,600</u>	195,100	<u>197,300</u>
		TOTAL LTD.	G.O. BONDS	OUTSTANDING @ 12/31	1,815,000	1,730,000	1,640,000	1,540,000	1,435,000	1,325,000	1,210,000	1,085,000	955,000	815,000
12/01/2026 NON-RATED	NEW \$	PRINCIPAL			25,000	30,000	30,000	30,000	35,000	35,000	35,000	40,000	40,000	45,000
	30 YR	INTEREST @	0.0%		46,500	45,000	43,200	41,400	39,600	37,500	35,400	33,300	30,900	28,500
		TOTAL DEB	T SERVICE		71,500	75,000	73,200	71,400	74,600	72,500	70,400	73,300	70,900	73,500
		TOTAL LTD.	G.O. BONDS	OUTSTANDING @ 12/31	750,000	720,000	690,000	660,000	625,000	590,000	555,000	515,000	475,000	430,000
12/01/2029 NON-RATED	NEW \$	PRINCIPAL			25,000	25,000	25,000	30,000	30,000	35,000	35,000	35,000	40,000	40,000
12/01/2023 NON-ICATED	30 YR	INTEREST @	0%0		23,000 59,100	23,000 57,600	25,000 56,100	54,600	52,800	51,000	48,900	46,800	40,000	42,300
	00 110	TOTAL DEB			84,100	82,600	81,100	84,600	82,800	86,000	83,900	81,800	84,700	82,300
				OUTSTANDING @ 12/31	960,000	935,000	910,000	880,000	850,000	815,000	780,000	745,000	705,000	665,000
					2 525 000	2 295 000	2 240 000	2 090 000	2 010 000	2 720 000	2 545 000	2 245 000	2 125 000	1 010 000
					<u>3,525,000</u>	<u>3,385,000</u>	<u>3,240,000</u>	<u>3,080,000</u>	<u>2,910,000</u>	<u>2,730,000</u>	<u>2,545,000</u>	<u>2,345,000</u>	<u>2,135,000</u>	<u>1,910,000</u>

#### SCHEDULE 2 - GENERAL OBLIGATION BOND ISSUES AND DEBT SERVICE REQUIREMENTS

#### BOND ISSUES

SIZE OF GENER	AL OBLIGATIC	ON BOND IS	SUES					
BOND			GROSS					
ISSUE	NET	OTHER	BOND					
DATE	PROCEEDS	COSTS	ISSUE	<u>2049</u>	2050	2051	2052	
12/01/2023 NON-RATED	2,511,000	189,000	2,700,000	193,900	195,200	195,900	196,000	
12/01/2026 NON-RATED	930,000	70,000	1,000,000	70,800	73,100	75,100	71,800	
12/01/2029 NON-RATED	1,069,500	80,500	1,150,000	<u>84,900</u>	82,200	84,500	81,500	
TOTALS	4,510,500	339,500	4,850,000	<u>434,500</u>	432,700	440,000	430,800	

#### DETAILED ANNUAL DEBT SERVICE REQUIREMENTS:

12/01/2023 NON-RATED	NEW \$ 30 YR	PRINCIPAL INTEREST @ 6.0% TOTAL DEBT SERVICE TOTAL LTD. G.O. BONDS OUTSTANDING @ 12/31	145,000 <u>48,900</u> <u>193,900</u> 670,000	155,000 <u>40,200</u> <u>195,200</u> 515,000	165,000 <u>30,900</u> <u>195,900</u> 350,000	175,000 <u>21,000</u> <u>196,000</u> 175,000	2,525,000 <u>3,163,800</u> <u>5,688,800</u> 175,000
12/01/2026 NON-RATED	NEW \$ 30 YR	PRINCIPAL INTEREST @ 6.0% TOTAL DEBT SERVICE TOTAL LTD. G.O. BONDS OUTSTANDING @ 12/31	45,000 <u>25,800</u> <u>70,800</u> 385,000	50,000 <u>23,100</u> <u>73,100</u> 335,000	55,000 <u>20,100</u> <u>75,100</u> 280,000	55,000 <u>16,800</u> <u>71,800</u> 225,000	775,000 <u>1.121.100</u> <u>1.896,100</u> 225,000
12/01/2029 NON-RATED	NEW \$ 30 YR	PRINCIPAL INTEREST @ 6.0% TOTAL DEBT SERVICE TOTAL LTD. G.O. BONDS OUTSTANDING @ 12/31	45,000 <u>39,900</u> <u>84,900</u> 620,000 <u>1,675,000</u>	45,000 <u>37,200</u> <u>82,200</u> 575,000 <u>1,425,000</u>	50,000 <u>34,500</u> <u>84,500</u> 525,000 <u>1,155,000</u>	50,000 <u>31,500</u> <u>81,500</u> 475,000 <u>875,000</u>	675,000 <u>1,242,600</u> <u>1,917,600</u> 475,000 <u>875,000</u>

#### VISTA COMMONS METROPOLITAN DISTRICT # 3 FORECASTED BUILDOUT AND ASSESSED VALUATION FOR THE YEARS ENDING DECEMBER 31, 2019 THROUGH 2037

#### DRAFT DATED 7/9/2019 SUBJECT TO CHANGE & REVISION

#### SCHEDULE 3 - DEVELOPERS ESTIMATED BUILDOUT AND ASSESSED VALUATION FROM BUILDOUT

BUILDOUT/LANDUSE (INCLUDING	LOT VALU	ES):														
Description of Units/Planning Area	Planned Number <u>Sq. Ft.</u>	Average Per Sq. Ft Values (*)	Total Actual Value	<u>2019</u>	<u>2020</u>	<u>2021</u>	<u>2022</u>	<u>2023</u>	<u>2024</u>	<u>2025</u>	<u>2026</u>	<u>2027</u>	<u>2028</u>	<u>2029</u>	<u>2030</u>	<u>2031</u>
<u>Commercial</u>																
Retail	177,950	175	31,141,250	0	0	0	0	47,000	0	0	35,200	0	0	15,750	0	0
Office	83.050	<u>175</u>	14,533,750	<u>0</u>	<u>0</u>	<u>0</u>	<u>0</u>	<u>32,900</u>	<u>0</u>	<u>0</u>	22,400	<u>0</u>	<u>0</u>	<u>15,750</u>	<u>0</u>	<u>0</u>
Total Incremental Commercial	261,000	175	45,675,000	<u>0</u>	<u>0</u>	<u>0</u>	<u>0</u>	79,900	<u>0</u>	<u>0</u>	57,600	<u>0</u>	<u>0</u>	<u>31,500</u>	<u>0</u>	<u>0</u>
Total Cumulative Commercial				<u>0</u>	<u>0</u>	<u>0</u>	<u>0</u>	<u>79,900</u>	79,900	79,900	137,500	137,500	137,500	<u>169,000</u>	<u>169,000</u>	<u>169,000</u>
SOURCE: Pinnacle Consulting Gro	oup, Inc.															
Retail				0	0	0	0	8,225,000	0	0	6.160.000	0	0	2,756,250	0	0
Office			<u>0</u>	<u>0</u>	<u>0</u>	<u>0</u>	5,757,500	<u>0</u>	<u>0</u>	3,920,000	<u>0</u>	<u>0</u>	2,756,250	<u>0</u>	<u>0</u>	
Estimated Value Of Commercial Buildout - Entire Project (Uninflated)				<u>0</u>	<u>0</u>	<u>0</u>	<u>0</u>	13,982,500	<u>0</u>	<u>0</u>	10,080,000	<u>0</u>	<u>0</u>	5,512,500	<u>0</u>	<u>0</u>
Proj. Assessed Value - Incremental	(@29%):															
Total Incremental Assessed Valuation - All Sources			<u>0</u>	<u>0</u>	<u>0</u>	<u>0</u>	4,054,925	<u>0</u>	<u>0</u>	2,923,200	<u>0</u>	<u>0</u>	1,598,625	<u>0</u>	<u>0</u>	
Proj. Assessed Value By Year - Cumulative (Uninflated):			<u>0</u>	<u>0</u>	<u>0</u>	<u>0</u>	4,054,925	4,054,925	4,054,925	<u>6,978,125</u>	<u>6,978,125</u>	6,978,125	8,576,750	<u>8,576,750</u>	8,576,750	
Proj. Assessed Value By Year - Cumu	ulative (inflat	ed 0% Every C	other Year):	<u>0</u>	<u>0</u>	<u>0</u>	<u>0</u>	<u>4,054,925</u>	<u>4,054,925</u>	<u>4,054,925</u>	<u>6,978,125</u>	<u>6,978,125</u>	<u>6,978,125</u>	<u>8,576,750</u>	<u>8,576,750</u>	<u>8,576,750</u>
Year Assessed Valuation Certified	To VCMD #	3		2020	2021	2022	2023	2024	2025	2026	2027	2028	2029	2030	2031	2032
Year Taxes Received By VCMD #3				2021	2022	2023	2024	2025	2026	2027	2028	2029	2030	2031	2032	2033

#### VISTA COMMONS METROPOLITAN DISTRICT # 3 FORECASTED BUILDOUT AND ASSESSED VALUATION FOR THE YEARS ENDING DECEMBER 31, 2019 THROUGH 2037

#### SCHEDULE 3 - DEVELOPERS ESTIMATED BUILDOUT AND ASSESSED VALUATION FROM BUILDOUT

BUILDOUT/LANDUSE (INCLUDING	LOT VALU	ES):								
Description of Units/Planning Area	Planned Number <u>Sq. Ft.</u>	Average Per Sq. Ft Values (*)	Total Actual Value	<u>2032</u>	<u>2033</u>	<u>2034</u>	<u>2035</u>	<u>2036</u>	<u>2037</u>	TOTALS
Commercial										
Retail	177,950	175	31,141,250	48,000	0	0	32,000	0	0	177,950
Office	<u>83,050</u>	175	14,533,750	12,000	<u>0</u>	<u>0</u>	<u>0</u>	<u>0</u>	<u>0</u>	83,050
Total Incremental Commercial	261,000	<u>175</u>	45,675,000	60,000	<u>0</u>	<u>0</u>	32,000	<u>0</u>	<u>0</u>	261,000
Total Cumulative Commercial				<u>229,000</u>	229,000	229,000	261,000	<u>261,000</u>	261,000	261,000
SOURCE: Pinnacle Consulting Gro	oup, Inc.									
Estimated Values (Uninflated):										
Retail					0	0	5,600,000	0	0	31,141,250
Office					<u>0</u>	<u>0</u>	<u>0</u>	<u>0</u>	<u>0</u>	14,533,750
Estimated Value Of Commercial Buildout - Entire Project (Uninflated)					<u>0</u>	<u>0</u>	<u>5,600,000</u>	<u>0</u>	<u>0</u>	45,675,000
Proj. Assessed Value - Incremental	(@29%):									
Total Incremental Assessed Valuation - All Sources					<u>0</u>	0	1,624,000	0	<u>0</u>	13,245,750
Proj. Assessed Value By Year - Cumulative (Uninflated):					11,621,750	11,621,750	13,245,750	13,245,750	13,245,750	13,245,750
Proj. Assessed Value By Year - Cumu	11,621,750	11,621,750	11,621,750	13,245,750	13,245,750	13,245,750	13,245,750			
Year Assessed Valuation Certified	2033	2034	2035	2036	2037	2038				
Year Taxes Received By VCMD #3					2035	2036	2037	2038	2039	

DRAFT DATED 7/9/2019 SUBJECT TO CHANGE & REVISION

EXHIBIT III - CASH FLOW FORECAST - DEBT SERVICE FUNI	ONLY

	EXHIBIT III - CASH FLOW FORECAST - DEBT SERVICE FUND ONLY											
		<u>2019</u>	<u>2020</u>	<u>2021</u>	<u>2022</u>	<u>2023</u>	<u>2024</u>	<u>2025</u>	<u>2026</u>	<u>2027</u>	<u>2028</u>	<u>2029</u>
1	INCREMENTAL SQ. FT. DEVELOPED (SCHEDULE 3)	<u>0</u>	<u>0</u>	<u>0</u>	<u>0</u>	79,900	<u>0</u>	<u>0</u>	57,600	<u>0</u>	<u>0</u>	31,500
2	CUMULATIVE SQ. FT. DEVELOPED	0	0	0	0	79,900	79,900	79,900	137,500	137,500	137,500	169,000
3	ASSESSED VALUATION FROM COMMERCIAL (SCH. 3)	0	0	0	0	0	0	4,054,925	4,054,925	4,054,925	6,978,125	6,978,125
4		0.00	0.00	50.00	50.00	50.00	50.00	50.00	50.00	50.00	50.00	50.00
5												
6	REVENUES:											
7	PROPERTY TAXES (COMMERCIAL @ 50 MILLS)	0	0	0	0	0	0	202,746	202,746	202,746	348,906	348,906
8	SPECIFIC OWNERSHIP TAXES @ 6% OF PROP. TAXES	0	0	0	0	0	0	12,165	12,165	12,165	20,934	20,934
9	INTEREST INCOME - OTHER @ 1/2%	0	0	0	0	0	0	0	12	6	9	614
10	TOTAL REVENUES	0	<u>0</u>	0	<u>0</u>	<u>0</u>	0	214,911	214,923	214,917	369,850	370,454
11												
12	EXPENDITURES:											
13	1.5% WELD COUNTY TREASURER'S COLLECTION FEE	0	0	0	0	0	0	3,041	3,041	3,041	5,234	5,234
14	TRANSFER TO VCMD #1 FOR O&M	0	0	0	0	0	0	40,549	40,549	40,549	69,781	69,781
15	SERIES 2024 G.O. BONDS DEBT SERVICE (SCH. 4)	0	0	0	0	0	0	157,000	160,500	158,700	161,900	159,800
16	SERIES 2029 G.O. BONDS DEBT SERVICE (SCH. 4)	0	0	0	0	0	0	0	0	0	0	0
17	SERIES 2035 G.O. BONDS DEBT SERVICE (SCH. 4)	0	0	0	0	0	0	0	0	0	0	0
18	ADMINISTRATIVE ALLOWANCE	0	0	0	0	0	0	10,000	10,000	10,000	10,000	10,000
19	BOND PAYING AGENT FEES	0	0	0	0	0	0	2,000	2,000	2,000	2,000	2,000
20	TOTAL EXPENDITURES	<u>0</u>	<u>0</u>	<u>o</u>	<u>o</u>	<u>0</u>	<u>0</u>	<u>212,590</u>	<u>216,090</u>	<u>214,290</u>	248,915	<u>246,815</u>
21		_										
22	EXCESS REVENUES OVER (UNDER) EXPENDITURES	<u>o</u>	<u>0</u>	<u>o</u>	<u>0</u>	<u>0</u>	<u>0</u>	<u>2,321</u>	<u>(1,168)</u>	<u>626</u>	<u>120,935</u>	123,639
23												
24	BOND PROCEEDS AND INFRASTRUCTURE REIMBURSEMENTS TO DEVELOPER:						(					(0.0=0.000)
25	INFRASTRUCTURE REIMBURSEMENT TO DEVELOPER FROM NET G.O. BOND PROCEEDS	0	0	0	0	0	(2,046,000)	0	0	0	0	(2,976,000)
26	INFRASTRUCUTRE REIMBURSEMENT TO DEVELOPER FROM EXCESS CASH	0	0	0	0	0	0	0	0	0	0	0
27	PROCEEDS FROM G.O. BONDS (SCH. 4)	0	0	0	0	0	2,200,000	0	0	0	0	3,200,000
28	COSTS OF BOND ISSUANCE @ 7%	0	0	•	0	0	(154,000)	0	0	0	0	(224,000)
29	TOTAL BOND PROCEEDS AND REIMBURSEMENT TO DEVELOPER FOR INFRASTRUCTUF	<u>u</u>	<u>u</u>	<u>0</u>	<u>0</u>	<u>0</u>	<u>0</u>	<u>u</u>	<u>u</u>	<u>0</u>	<u>u</u>	<u>0</u>
30	FUND BALANCE - JANUARY 1	•	0	0	0	0	•	•	2 2 2 4	4 452	4 770	400 744
31 32	FUND BALANCE - JANUART I	<u>0</u>	<u>0</u>	<u>0</u>	<u>0</u>	<u>0</u>	<u>0</u>	<u>0</u>	<u>2,321</u>	<u>1,153</u>	<u>1,779</u>	<u>122,714</u>
33	FUND BALANCE - DECEMBER 31	0	0	0	0	0	0	2,321	1,153	1,779	122,714	246,353
33 34	I UND BALANCE - DECEMIDER 31	<u>v</u>	<u>v</u>	<u>0</u>	<u>0</u>	<u>0</u>	<u>u</u>	2,321	1,133	1,119	122,114	240,333
	TOTAL NON-RATED G.O. BONDS OUTSTANDING @ 12/31	0	0	0	0	0	2,200,000	2,175,000	2,145,000	2,115,000	2,080,000	5,245,000
	% OF NON-RATED G.O. BONDS OUTSTANDING/ASSESSED VALUE	0.00%	0.00%	0.00%	0.00%	0.00%	<u>2,200,000</u> 54.26%	<u>2,175,000</u> 53.64%	<u>2,145,000</u> 52.90%	30.31%	2,080,000	<u>5,245,000</u> 75.16%
30	10 IN NON-TAILD G.O. DONDO COTOTANDINO/ASSESSED VALUE	0.00%	0.00%	0.00%	0.00%	0.00%	34.20%	55.04%	32.90%	30.31%	23.01%	13.10%

EXHIBIT III - CASH FLOW FORECAST - DEBT SERVICE FUND ONLY

		<u>2030</u>	<u>2031</u>	<u>2032</u>	<u>2033</u>	<u>2034</u>	<u>2035</u>	<u>2036</u>	<u>2037</u>	<u>2038</u>	<u>2039</u>
1 2 3 4 5	INCREMENTAL SQ. FT. DEVELOPED (SCHEDULE 3) CUMULATIVE SQ. FT. DEVELOPED ASSESSED VALUATION FROM COMMERCIAL (SCH. 3) MILL LEVY COMMERCIAL	<u>0</u> <u>169,000</u> <u>6.978,125</u> <u>50.00</u>	<u>0</u> <u>169,000</u> <u>8,576,750</u> <u>50.00</u>	<u>60,000</u> <u>229,000</u> <u>8,576,750</u> <u>50.00</u>	<u>0</u> <u>229,000</u> <u>8,576,750</u> <u>50.00</u>	<u>0</u> <u>229,000</u> <u>11.621,750</u> <u>50.00</u>	32.000 261,000 11.621.750 50.00	<u>0</u> <u>261,000</u> <u>11,621,750</u> <u>50.00</u>	<u>0</u> <u>261,000</u> 13,245,750 <u>50.00</u>	<u>0</u> <u>261,000</u> <u>13.245.750</u> <u>50.00</u>	<u>0</u> <u>261,000</u> <u>13,245,750</u> <u>50.00</u>
6 7 8 9 10 11	REVENUES: PROPERTY TAXES (COMMERCIAL @ 50 MILLS) SPECIFIC OWNERSHIP TAXES @ 6% OF PROP. TAXES INTEREST INCOME - OTHER @ 1/2% TOTAL REVENUES	348,906 20,934 1,232 <u>371,072</u>	428,838 25,730 694 <b>455,261</b>	428,838 25,730 463 <b>455,031</b>	428,838 25,730 257 <b>454,824</b>	581,088 34,865 25 <u>615,977</u>	581,088 34,865 463 <u>616,416</u>	581,088 34,865 883 <u>616,836</u>	662,288 39,737 576 <u>702,601</u>	662,288 39,737 626 <b>702,651</b>	662,288 39,737 643 <b>702,668</b>
12 13 14 15 16 17 18 19 20	SERIES 2024 G.O. BONDS DEBT SERVICE (SCH. 4) SERIES 2029 G.O. BONDS DEBT SERVICE (SCH. 4) SERIES 2035 G.O. BONDS DEBT SERVICE (SCH. 4) ADMINISTRATIVE ALLOWANCE BOND PAYING AGENT FEES	5,234 69,781 157,700 232,000 0 10,000 4,000 <b>478,715</b>	6,433 85,768 160,600 234,600 0 10,000 4,000 <u>501,400</u>	6,433 85,768 158,200 231,900 0 10,000 4,000 <b>496,300</b>	6,433 85,768 160,800 234,200 0 10,000 4,000 <b>501,200</b>	8,716 116,218 158,100 231,200 0 10,000 4,000 <b>528,234</b>	8,716 116,218 160,400 233,200 0 10,000 4,000 <u>532,534</u>	8,716 116,218 157,400 234,900 145,000 10,000 6,000 <b>678,234</b>	9,934 132,458 159,400 231,300 143,500 10,000 6,000 <b>692,592</b>	9,934 132,458 161,100 232,700 147,000 10,000 6,000 <b>699,192</b>	9,934 132,458 157,500 233,800 145,200 10,000 6,000 <b>694,892</b>
21 22 23		<u>(107,642)</u>	<u>(46,139)</u>	<u>(41,269)</u>	<u>(46,376)</u>	<u>87,744</u>	<u>83,882</u>	<u>(61,398)</u>	<u>10,009</u>	<u>3,459</u>	<u>7,776</u>
23 24 25 26 27 28 29 30	BOND PROCEEDS AND INFRASTRUCTURE REIMBURSEMENTS TO DEVELOPER: INFRASTRUCTURE REIMBURSEMENT TO DEVELOPER FROM NET G.O. BOND PROCEEDS INFRASTRUCUTRE REIMBURSEMENT TO DEVELOPER FROM EXCESS CASH PROCEEDS FROM G.O. BONDS (SCH. 4) COSTS OF BOND ISSUANCE @ 7% TOTAL BOND PROCEEDS AND REIMBURSEMENT TO DEVELOPER FOR INFRASTRUCTUF	0 0 0 0 <u>0</u>	0 0 0 0 <b>0</b>	0 0 0 0 <b>0</b>	0 0 0 0 <b>0</b>	0 0 0 <u>0</u>	(1,860,000) 0 2,000,000 (140,000) <u>0</u>	0 0 0 0 <u>0</u>	0 0 0 0 <u>0</u>	0 0 0 0 <u>0</u>	0 0 0 <u>0</u>
31 32		<u>246,353</u>	<u>138,711</u>	<u>92,572</u>	<u>51,302</u>	<u>4,927</u>	<u>92,670</u>	<u>176,553</u>	<u>115,154</u>	<u>125,163</u>	<u>128,622</u>
		<u>138,711</u> <u>5,170,000</u> <u>60.28%</u>	<u>92,572</u> <u>5,085,000</u> <u>59.29%</u>	<u>51,302</u> <u>5,000,000</u> <u>58.30%</u>	<u>4,927</u> <u>4,905,000</u> <u>42.21%</u>	<u>92,670</u> <u>4,810,000</u> <u>41.39%</u>	<u>176,553</u> <u>6,705,000</u> <u>57.69%</u>	<u>115,154</u> <u>6,570,000</u> <u>49.60%</u>	<u>125,163</u> <u>6,430,000</u> <u>48.54%</u>	<u>128,622</u> <u>6,275,000</u> <u>47.37%</u>	<u>136,398</u> <u>6,115,000</u> <u>46.17%</u>

EXHIBIT III - CASH FLOW FORECAST - DEBT SERVICE FUND ONLY

		<u>2040</u>	<u>2041</u>	<u>2042</u>	<u>2043</u>	<u>2044</u>	<u>2045</u>	<u>2046</u>	<u>2047</u>	<u>2048</u>	<u>2049</u>	<u>2050</u>
1	INCREMENTAL SQ. FT. DEVELOPED (SCHEDULE 3) CUMULATIVE SQ. FT. DEVELOPED	<u>0</u> 261.000	<u>0</u> 261,000	<u>0</u> 261,000	<u>0</u> 261,000							
2	ASSESSED VALUATION FROM COMMERCIAL (SCH. 3)	13.245.750	13.245.750	13.245.750	13.245.750	13.245.750	13.245.750	13.245.750	13.245.750	13.245.750	13.245.750	13.245.750
4	MILL LEVY COMMERCIAL	50.00	50.00	50.00	50.00	50.00	50.00	50.00	50.00	50.00	50.00	50.00
5		00100	00100	00100	00100	00100	00100	00.00	00.00	00100	00100	00.00
6	REVENUES:											
7	PROPERTY TAXES (COMMERCIAL @ 50 MILLS)	662,288	662,288	662,288	662,288	662,288	662,288	662,288	662,288	662,288	662,288	662,288
8	SPECIFIC OWNERSHIP TAXES @ 6% OF PROP. TAXES	39,737	39,737	39,737	39,737	39,737	39,737	39,737	39,737	39,737	39,737	39,737
9	INTEREST INCOME - OTHER @ 1/2%	682	719	757	800	824	861	887	907	925	972	1,000
10	TOTAL REVENUES	702,707	702,744	<u>702,782</u>	702,825	702,849	702,885	702,911	<u>702,932</u>	702,950	702,997	703,025
11												
12		0.004	0.004	0.004	0.004	0.004	0.004	0.004	0.004	0.004	0.004	0.004
13	1.5% WELD COUNTY TREASURER'S COLLECTION FEE TRANSFER TO VCMD #1 FOR 0&M	9,934 132,458	9,934 132.458	9,934 132,458								
14	SERIES 2024 G.O. BONDS DEBT SERVICE (SCH. 4)	158,900	160.000	160.800	161.300	161.500	161,400	161.000	160.300	152,458	158.000	161,400
16	SERIES 2029 G.O. BONDS DEBT SERVICE (SCH. 4)	234,600	230,100	230,600	230,800	230,700	230,300	234,600	233,300	231,700	234,800	232,300
17	SERIES 2035 G.O. BONDS DEBT SERVICE (SCH. 4)	143,400	146.600	144.500	147,400	145.000	147.600	144,900	147,200	144.200	146.200	142,900
18	ADMINISTRATIVE ALLOWANCE	10,000	10,000	10,000	10,000	10,000	10,000	10,000	10,000	10,000	10,000	10,000
19	BOND PAYING AGENT FEES	6,000	6,000	6,000	6,000	6,000	6,000	6,000	6,000	6,000	6,000	6,000
20	TOTAL EXPENDITURES	<u>695,292</u>	<u>695,092</u>	<u>694,292</u>	<u>697,892</u>	<u>695,592</u>	697,692	<u>698,892</u>	<u>699,192</u>	<u>693,592</u>	<u>697,392</u>	<u>694,992</u>
21												
22	EXCESS REVENUES OVER (UNDER) EXPENDITURES	<u>7,415</u>	7,652	<u>8,490</u>	<u>4,933</u>	7,257	<u>5,194</u>	4,020	<u>3,740</u>	<u>9,358</u>	5,605	<u>8,033</u>
23 24	BOND PROCEEDS AND INFRASTRUCTURE REIMBURSEMENTS TO DEVELOPER:											
24 25	INFRASTRUCTURE REIMBURSEMENT TO DEVELOPER FROM NET G.O. BOND PROCEEDS	0	0	0	0	0	0	0	0	0	0	0
25 26	INFRASTRUCTURE REIMBURSEMENT TO DEVELOPER FROM NET G.O. BOND PROCEEDS	0	0	0	0	0	0	0	0	0	0	0
27	PROCEEDS FROM G.O. BONDS (SCH. 4)	0	0	0	0	0	0	0	0	0	0	0
28	COSTS OF BOND ISSUANCE @ 7%	Õ	Õ	Ő	Ő	Ő	õ	Ő	Ő	Õ	õ	Ő
29	TOTAL BOND PROCEEDS AND REIMBURSEMENT TO DEVELOPER FOR INFRASTRUCTUF	0	0	0	<u>0</u>	<u>0</u>	0	<u>0</u>	<u>0</u>	<u>0</u>	0	<u>0</u>
30												
31	FUND BALANCE - JANUARY 1	136,398	143,813	151,465	<u>159,955</u>	164,888	172,145	177,339	<u>181,358</u>	185,098	194,456	200,062
32												
33	FUND BALANCE - DECEMBER 31	143,813	151,465	<u>159,955</u>	<u>164,888</u>	<u>172,145</u>	177,339	<u>181,358</u>	<u>185,098</u>	<u>194,456</u>	200,062	208,095
34							4 005 000					
	TOTAL NON-RATED G.O. BONDS OUTSTANDING @ 12/31 % OF NON-RATED G.O. BONDS OUTSTANDING/ASSESSED VALUE	<u>5,945,000</u> 44.88%	<u>5,765,000</u> 43.52%	<u>5,575,000</u> 42.09%	<u>5,370,000</u> 40,54%	<u>5,155,000</u> 38,92%	<u>4,925,000</u> 37.18%	<u>4,680,000</u> 35,33%	<u>4,420,000</u> 33,37%	<u>4,150,000</u> 31,33%	3,860,000	3,555,000
30	% OF NUN-KATED G.O. DUNDS OUTSTANDING/ASSESSED VALUE	44.88%	43.52%	42.09%	<u>40.54%</u>	38.92%	37.18%	<u>33.33%</u>	<u>33.31%</u>	31.33%	<u>29.14%</u>	<u>26.84%</u>

EXHIBIT III - CASH FLOW FORECAST - DEBT SERVICE FUND ONLY

		<u>2051</u>	<u>2052</u>	<u>TOTALS</u>
1 2 3 4 5	INCREMENTAL SQ. FT. DEVELOPED (SCHEDULE 3) CUMULATIVE SQ. FT. DEVELOPED ASSESSED VALUATION FROM COMMERCIAL (SCH. 3) MILL LEVY COMMERCIAL	<u>0</u> <u>261,000</u> <u>13,245,750</u> <u>50.00</u>	<u>0</u> <u>261,000</u> <u>13,245,750</u> <u>50.00</u>	<u>261,000</u> <u>261,000</u>
6 7 8 9 10	REVENUES: PROPERTY TAXES (COMMERCIAL @ 50 MILLS) SPECIFIC OWNERSHIP TAXES @ 6% OF PROP. TAXES INTEREST INCOME - OTHER @ 1/2% TOTAL REVENUES	662,288 39,737 1,040 <u>703,065</u>	662,288 39,737 1,072 <u>703,097</u>	15,281,333 916,880 17,948 <b>16,216,160</b>
11 12 13 14 15 16 17 18 19 20 21	EXPENDITURES: 1.5% WELD COUNTY TREASURER'S COLLECTION FEE TRANSFER TO VCMD #1 FOR 0&M SERIES 2024 G.O. BONDS DEBT SERVICE (SCH. 4) SERIES 2029 G.O. BONDS DEBT SERVICE (SCH. 4) SERIES 2035 G.O. BONDS DEBT SERVICE (SCH. 4) ADMINISTRATIVE ALLOWANCE BOND PAYING AGENT FEES TOTAL EXPENDITURES	9,934 132,458 159,200 234,500 144,600 10,000 6,000 <b>696,692</b>	9,934 132,458 161,700 231,100 146,000 10,000 6,000 <b>697,192</b>	229,220 3,056,267 4,473,900 5,349,200 2,471,200 280,000 136,000 <b>15,995,786</b>
22 23	EXCESS REVENUES OVER (UNDER) EXPENDITURES	<u>6,373</u>	<u>5,905</u>	220,374
24 25 26 27 28 29 30	BOND PROCEEDS AND INFRASTRUCTURE REIMBURSEMENTS TO DEVELOPER: INFRASTRUCTURE REIMBURSEMENT TO DEVELOPER FROM NET G.O. BOND PROCEEDS INFRASTRUCUTRE REIMBURSEMENT TO DEVELOPER FROM EXCESS CASH PROCEEDS FROM G.O. BONDS (SCH. 4) COSTS OF BOND ISSUANCE @ 7% TOTAL BOND PROCEEDS AND REIMBURSEMENT TO DEVELOPER FOR INFRASTRUCTUF	0 0 0 0 <b>0</b>	0 0 0 0 <b>0</b>	(6,882,000) 0 7,400,000 (518,000) <u>0</u>
31 32	FUND BALANCE - JANUARY 1	<u>208,095</u>	<u>214,468</u>	<u>0</u>
33 34	FUND BALANCE - DECEMBER 31	<u>214,468</u>	220,374	220,374
35 36	TOTAL NON-RATED G.O. BONDS OUTSTANDING @ 12/31 % OF NON-RATED G.O. BONDS OUTSTANDING/ASSESSED VALUE	<u>3,230,000</u> <u>24.39%</u>	<u>2,885,000</u> <u>21.78%</u>	

#### SCHEDULE 4 - LIMITED GENERAL OBLIGATION BOND ISSUES AND DEBT SERVICE REQUIREMENTS

SIZE OF LIMITED GENERAL OBLIGATION BOND ISSUES

BOND ISSUES

BOND ISSUE DATE 12/01/2024 NON-RATED 12/01/2029 NON-RATED 12/01/2035 NON-RATED TOTALS DETAILED ANNUAL DEBT	NET <u>PROCEEDS</u> 2,046,000 2,976,000 <u>1,860,000</u> 6,882,000 SERVICE REQU	OTHER <u>COSTS</u> 154,000 224,000 <u>140,000</u> <u>518,000</u> JIREMENTS	GROSS BOND ISSUE 2,200,000 3,200,000 2,000,000 7,400,000	2	2019 0 0 0 0 0	2020 0 0 0 0 0 0	2021 0 0 <u>0</u> 0	2022 0 0 0 0 0	2023 0 0 0 0 0	2024 0 0 <u>0</u> 0	2025 157,000 0 <u>0</u> 157,000	2026 160,500 0 <u>0</u> 160,500	2027 158,700 0 <u>0</u> 158,700	2028 161,900 0 <u>0</u> 161,900	2029 159,800 0 <u>0</u> 159,800
12/01/2024 NON-RATED	NEW \$ 30 YR		PRINCIPAL INTEREST @ 6.0% TOTAL DEBT SERVICE TOTAL LTD. G.O. BONDS OUTSTA	NDING	0 0 0 0	0 0 0 0	0 <u>0</u> 0	0 <u>0</u> 0	0 <u>0</u> 0	0 <u>0</u> 2,200,000	25,000 <u>132,000</u> <u>157,000</u> 2,175,000	30,000 <u>130,500</u> <u>160,500</u> 2,145,000	30,000 <u>128,700</u> <u>158,700</u> 2,115,000	35,000 <u>126,900</u> <u>161,900</u> 2,080,000	35,000 <u>124,800</u> <u>159,800</u> 2,045,000
12/01/2029 NON-RATED	NEW \$ 30 YR		PRINCIPAL INTEREST @ 6.0% TOTAL DEBT SERVICE TOTAL LTD. G.O. BONDS OUTSTA	NDING	0 0 0 0	0 <u>0</u> 0	0 <u>0</u> 0	0 <u>0</u> 0	0 <u>0</u> 0	0 <u>0</u> 0	0 <u>0</u> 0	0 <u>0</u> 0	0 <u>0</u> 0	0 <u>0</u> 0	0 <u>0</u> 3,200,000
12/01/2035 NON-RATED	NEW \$ 30 YR		PRINCIPAL INTEREST @ 6.0% TOTAL DEBT SERVICE TOTAL LTD. G.O. BONDS OUTSTA	NDING	0 0 0 0	0 <u>0</u> 0	0 <u>0</u> 0	0 <u>0</u> 0	0 <u>0</u> 0	0 <u>0</u> 0	0 <u>0</u> 0	0 <u>0</u> 0	0 <u>0</u> 0	0 <u>0</u> 0	0 0 0 0
					<u>0</u>	<u>0</u>	<u>0</u>	<u>0</u>	<u>0</u>	<u>2,200,000</u>	<u>2,175,000</u>	<u>2,145,000</u>	<u>2,115,000</u>	<u>2,080,000</u>	<u>5,245,000</u>

SEE CONSULTANT'S REPORT AND DISCLAIMER.

#### DRAFT DATED 7/9/2019 SUBJECT TO CHANGE & REVISION

#### SCHEDULE 4 - LIMITED GENERAL OBLIGATION BOND ISSUES AND DEBT SERVICE REQUIREMENTS

SIZE OF LIMITED GENERAL OBLIGATION BOND ISSUES

BOND ISSUES

Г

BOND ISSUE DATE 12/01/2024 NON-RATED 12/01/2029 NON-RATED 12/01/2035 NON-RATED 12/01/2035 NON-RATED TOTALS DETAILED ANNUAL DEBT	NET PROCEEDS 2,046,000 2,976,000 <u>1,860,000</u> 6,882,000 SERVICE REQU	OTHER <u>COSTS</u> 154,000 224,000 <u>140,000</u> <u>518,000</u> JIREMENTS	GROSS BOND ISSUE 2,200,000 3,200,000 2,000,000 7,400,000	2030 157,700 232,000 <u>0</u> 389,700	2031 160,600 234,600 <u>0</u> 395,200	2032 158,200 231,900 <u>0</u> 390,100	2033 160,800 234,200 <u>0</u> 395,000	2034 158,100 231,200 <u>0</u> 389,300	2035 160,400 233,200 <u>0</u> 393,600	2036 157,400 234,900 <u>145,000</u> 537,300	2037 159,400 231,300 <u>143,500</u> 534,200	2038 161,100 232,700 147,000 540,800	2039 157,500 233,800 <u>145,200</u> 536,500	2040 158,900 234,600 <u>143,400</u> 536,900
12/01/2024 NON-RATED	NEW \$ 30 YR		PRINCIPAL INTEREST @ 6 TOTAL DEBT S TOTAL LTD. G	35,000 <u>122,700</u> <u>157,700</u> 2,010,000	40,000 <u>120,600</u> <u>160,600</u> 1,970,000	40,000 <u>118,200</u> <u>158,200</u> 1,930,000	45,000 <u>115,800</u> <u>160,800</u> 1,885,000	45,000 <u>113,100</u> <u>158,100</u> 1,840,000	50,000 <u>110,400</u> <u>160,400</u> 1,790,000	50,000 <u>107,400</u> <u>157,400</u> 1,740,000	55,000 <u>104,400</u> <u>159,400</u> 1,685,000	60,000 <u>101,100</u> <u>161,100</u> 1,625,000	60,000 <u>97,500</u> <u>157,500</u> 1,565,000	65,000 <u>93,900</u> <u>158,900</u> 1,500,000
12/01/2029 NON-RATED	NEW \$ 30 YR		PRINCIPAL INTEREST @ 6 TOTAL DEBT S TOTAL LTD. G	40,000 <u>192,000</u> <u>232,000</u> 3,160,000	45,000 <u>189,600</u> <u>234,600</u> 3,115,000	45,000 <u>186,900</u> <u>231,900</u> 3,070,000	50,000 <u>184,200</u> <u>234,200</u> 3,020,000	50,000 <u>181,200</u> <u>231,200</u> 2,970,000	55,000 <u>178,200</u> <u>233,200</u> 2,915,000	60,000 <u>174,900</u> <u>234,900</u> 2,855,000	60,000 <u>171,300</u> <u>231,300</u> 2,795,000	65,000 <u>167,700</u> <u>232,700</u> 2,730,000	70,000 <u>163,800</u> <u>233,800</u> 2,660,000	75,000 <u>159,600</u> <u>234,600</u> 2,585,000
12/01/2035 NON-RATED	NEW \$ 30 YR		PRINCIPAL INTEREST @ 6 TOTAL DEBT S TOTAL LTD. G	0 <u>0</u> 0	0 <u>0</u> 0	0 <u>0</u> 0	0 <u>0</u> 0	0 <u>0</u> 0	0 <u>0</u> 2,000,000	25,000 <u>120,000</u> <u>145,000</u> 1,975,000	25,000 <u>118,500</u> <u>143,500</u> 1,950,000	30,000 <u>117,000</u> <u>147,000</u> 1,920,000	30,000 <u>115,200</u> <u>145,200</u> 1,890,000	30,000 <u>113,400</u> <u>143,400</u> 1,860,000
				<u>5,170,000</u>	<u>5,085,000</u>	<u>5,000,000</u>	<u>4,905,000</u>	<u>4,810,000</u>	<u>6,705,000</u>	<u>6,570,000</u>	<u>6,430,000</u>	<u>6,275,000</u>	<u>6,115,000</u>	<u>5,945,000</u>

#### SCHEDULE 4 - LIMITED GENERAL OBLIGATION BOND ISSUES AND DEBT SERVICE REQUIREMENTS

BOND ISSUES

SIZE OF LIMITED GE	ENERAL OBLIGA	TION BOND	ISSUES										
BOND			GROSS										
ISSUE	NET	OTHER	BOND										
DATE	PROCEEDS	COSTS	ISSUE	<u>2041</u>	2042	2043	2044	2045	2046	2047	2048	2049	
2/01/2024 NON-RATED	2,046,000	154,000	2,200,000	160,000	160,800	161,300	161,500	161,400	161,000	160,300	159,300	158,000	
2/01/2029 NON-RATED	2,976,000	224,000	3,200,000	230,100	230,600	230,800	230,700	230,300	234,600	233,300	231,700	234,800	
12/01/2035 NON-RATED	1,860,000	140,000	2,000,000	<u>146,600</u>	144,500	147,400	145,000	147,600	144,900	147,200	144,200	146,200	
TOTALS	6,882,000	518,000	7,400,000	536,700	535,900	539,500	537,200	539,300	540,500	540,800	535,200	539,000	

#### DETAILED ANNUAL DEBT SERVICE REQUIREMENTS:

12/01/2024 NON-RATED	NEW \$ 30 YR	PRINCIPAL INTEREST @ 6.0% TOTAL DEBT SERVICE TOTAL LTD. G.O. BONDS OUTSTANDINC	70,000 <u>90,000</u> <u>160,000</u> 1,430,000	75,000 <u>85,800</u> <u>160,800</u> 1,355,000	80,000 <u>81,300</u> <u>161,300</u> 1,275,000	85,000 <u>76,500</u> <u>161,500</u> 1,190,000	90,000 <u>71,400</u> <u>161,400</u> 1,100,000	95,000 <u>66,000</u> <u>161,000</u> 1,005,000	100,000 <u>60,300</u> <u>160,300</u> 905,000	105,000 <u>54,300</u> <u>159,300</u> 800,000	110,000 <u>48,000</u> <u>158,000</u> 690,000	120,000 <u>41,400</u> <u>161,400</u> 570,000
12/01/2029 NON-RATED	NEW \$ 30 YR	PRINCIPAL INTEREST @ 6.0% TOTAL DEBT SERVICE TOTAL LTD. G.O. BONDS OUTSTANDINC	75,000 <u>155,100</u> <u>230,100</u> 2,510,000	80,000 <u>150,600</u> <u>230,600</u> 2,430,000	85,000 <u>145,800</u> <u>230,800</u> 2,345,000	90,000 <u>140,700</u> <u>230,700</u> 2,255,000	95,000 <u>135,300</u> <u>230,300</u> 2,160,000	105,000 <u>129,600</u> <u>234,600</u> 2,055,000	110,000 <u>123,300</u> <u>233,300</u> 1,945,000	115,000 <u>116,700</u> <u>231,700</u> 1,830,000	125,000 <u>109,800</u> <u>234,800</u> 1,705,000	130,000 <u>102,300</u> <u>232,300</u> 1,575,000
12/01/2035 NON-RATED	NEW \$ 30 YR	PRINCIPAL INTEREST @ 6.0% TOTAL DEBT SERVICE TOTAL LTD. G.O. BONDS OUTSTANDINC	35,000 <u>111,600</u> <u>146,600</u> 1,825,000 <b>5,765,000</b>	35,000 <u>109,500</u> <u>144,500</u> 1,790,000 <b>5,575,000</b>	40,000 <u>107,400</u> <u>147,400</u> 1,750,000 <u>5,370,000</u>	40,000 <u>105,000</u> <u>145,000</u> 1,710,000 5.155,000	45,000 <u>102,600</u> <u>147,600</u> 1,665,000 <b>4,925,000</b>	45,000 <u>99,900</u> <u>144,900</u> 1,620,000 <b>4,680,000</b>	50,000 <u>97,200</u> <u>147,200</u> 1,570,000 <b>4,420,000</b>	50,000 <u>94,200</u> <u>144,200</u> 1,520,000 <b>4,150,000</b>	55,000 <u>91,200</u> <u>146,200</u> 1,465,000 <u>3,860,000</u>	55,000 <u>87,900</u> <u>142,900</u> 1,410,000 <b>3,555,000</b>

#### SCHEDULE 4 - LIMITED GENERAL OBLIGATION BOND ISSUES AND DEBT SERVICE REQUIREMENTS

BOND ISSUES

SIZE OF LIMITED GE	ENERAL OBLIGA	TION BOND	ISSUES			
BOND			GROSS			
ISSUE	NET	OTHER	BOND			
DATE	PROCEEDS	COSTS	ISSUE	<u>2051</u>	2052	
2/01/2024 NON-RATED	2,046,000	154,000	2,200,000	159,200	161,700	
12/01/2029 NON-RATED	2,976,000	224,000	3,200,000	234,500	231,100	
12/01/2035 NON-RATED	1,860,000	140,000	2,000,000	<u>144,600</u>	146,000	
TOTALS	6,882,000	518,000	7,400,000	538,300	538,800	

#### DETAILED ANNUAL DEBT SERVICE REQUIREMENTS:

12/01/2024 NON-RATED	NEW \$ 30 YR	PRINCIPAL INTEREST @ 6.0% TOTAL DEBT SERVICE TOTAL LTD. G.O. BONDS OUTSTANDINC	125,000 <u>34,200</u> <u>159,200</u> 445,000	135,000 <u>26,700</u> <u>161,700</u> 310,000	1,890,000 <u>2,583,900</u> <u>4,473,900</u> 310,000
12/01/2029 NON-RATED	NEW \$ 30 YR	PRINCIPAL INTEREST @ 6.0% TOTAL DEBT SERVICE TOTAL LTD. G.O. BONDS OUTSTANDINC	140,000 <u>94,500</u> <u>234,500</u> 1,435,000	145,000 <u>86,100</u> <u>231,100</u> 1,290,000	1,910,000 <u>3,439,200</u> <u>5,349,200</u> 1,290,000
12/01/2035 NON-RATED	NEW \$ 30 YR	PRINCIPAL INTEREST @ 6.0% TOTAL DEBT SERVICE TOTAL LTD. G.O. BONDS OUTSTANDINC	60,000 <u>84,600</u> <u>144,600</u> 1,350,000	65,000 <u>81,000</u> <u>146,000</u> 1,285,000	715,000 <u>1,756,200</u> <u>2,471,200</u> 1,285,000

<u>3,230,000</u> <u>2,885,000</u> <u>2,885,000</u>

DRAFT DATED 7/9/2019 SUBJECT TO CHANGE & REVISION

EXHIBIT IV - CASH FLOW FORECAST - DEBT SERVICE FUND ONLY

	EXHIBIT IV - CASH FLOW FORECAST - DEBT SERVICE FUND ONLY	<u>2019</u>	<u>2020</u>	<u>2021</u>	<u>2022</u>	<u>2023</u>	<u>2024</u>	<u>2025</u>	<u>2026</u>	<u>2027</u>	<u>2028</u>	<u>2029</u>
1 2	INCREMENTAL COMMERCIAL SQ. FT. DEVELOPED (SCHEDULE 5) CUMULATIVE COMMERCIAL SQ. FT. DEVELOPED	<u>0</u> 0	<u>0</u> 0	<u>23,100</u> 23,100	<u>0</u> 23,100	<u>0</u> 23,100	<u>71,500</u> 94,600	<u>35,000</u> 129,600	<u>0</u> 129,600	<u>30,000</u> 159,600	<u>35,000</u> <u>194,600</u>	<u>0</u> 194,600
3	CUMULATIVE HOTEL ROOMS DEVELOPED (SCHEDULE 5) ASSESSED VALUATION COMMERCIAL (SCH. 5)	0	0	<u>0</u> 0	<u>0</u>	<u>0</u> 1,172,325	<u>100</u> 1,172,325	<u>100</u> 1,172,325	<u>100</u> 9,150,950	<u>100</u> 10,927,200	<u>100</u> 10,927,200	<u>100</u> 12,449,700
4 5	ASSESSED VALUATION COMMERCIAL (SCH. 5) ASSESSED VALUATION OIL AND GAS (SCH. 5)	<u>0</u> 0	<u>0</u> 0	<u> </u>	<u>0</u> 18,191,376	<u>1,172,325</u> 8,403,396	<u>1,172,325</u> 5.573.692	4,217,794	<u>9,150,950</u> 2.177.001	<u>10,927,200</u> 0	<u>10,927,200</u> 0	12,449,700
6	MILL LEVY COMMERCIAL	50.00	50.00	<u>50.00</u>	50.00	50.00	50.00	50.00	50.00	<u>50.00</u>	<u>50.00</u>	<u>50.00</u>
7	MILL LEVY OIL AND GAS	50.00	50.00	50.00	50.00	<u>50.00</u>	50.00	50.00	50.00	50.00	50.00	<u>50.00</u>
8 0	REVENUES:											
10	PROPERTY TAXES (COMMERCIAL @ 50 MILLS)	0	0	0	0	58,616	58,616	58,616	457,548	546,360	546,360	622,485
11	PROPERTY TAXES (OIL AND GAS @ 50 MILLS)	0	0	0	909,569	420,170	278,685	210,890	108,850	0	0	0
12 13	SPECIFIC OWNERSHIP TAXES @ 6% OF PROP. TAXES INTEREST INCOME - OTHER @ 1/2%	0 0	0 <u>0</u>	0 <u>0</u>	0	3,517	3,517 <u>198</u>	3,517 <u>396</u>	27,453 <u>596</u>	32,782	32,782	37,349
14	TOTAL REVENUES	0	0	<u>0</u>	<u>909,569</u>	482,303	341,015	273,419	<u>594,446</u>	579,294	579,222	659,84 <u>3</u>
15												
16 17	EXPENDITURES: 1.5% WELD COUNTY TREASURER'S COLLECTION FEE	0	0	0	0	879	879	879	6,863	8,195	8.195	9,337
18	TRANSFER TO VCMD #1	0	0	0	0	11,723	11,723	11,723	91,510	109,272	109,272	9,337 124,497
19	SERIES 2025 G.O. BONDS DEBT SERVICE (SCH. 6)	0	0	0	0	0	0	0	464,000	464,200	464,100	463,700
20 21	SERIES 2030 G.O. BONDS DEBT SERVICE (SCH. 6) SERIES 2036 G.O. BONDS DEBT SERVICE (SCH. 6)	0	0	0	0	0	0	0	0	0	0	0
22	SERIES 2042 G.O. BONDS DEBT SERVICE (SCH. 6)	0	0	0	0	0	0	0	0	0	0	0
23	ALLOWANCE FOR ADMINISTRATION	0	0	0	0	10,000	10,000	10,000	10,000	10,000	10,000	10,000
24 25	BOND PAYING AGENT FEES TOTAL EXPENDITURES	<u>0</u> 0	<u>0</u> 0	<u>0</u> 0	<u>0</u> 0	<u>0</u> 22,602	<u>0</u> 22,602	<u>0</u> 22,602	<u>2,000</u> 574,373	<u>2,000</u> 593,667	<u>2,000</u> 593,567	<u>2,000</u> 609,534
26	TOTAL EXPENDITORES	<u>v</u>	<u>v</u>	<u>v</u>	<u>v</u>	22,002	22,002	22,002	314,313	333,007	333,307	003,334
27	EXCESS REVENUES OVER (UNDER) EXPENDITURES	<u>0</u>	<u>0</u>	<u>0</u>	<u>909,569</u>	459,701	<u>318,413</u>	250,817	20,074	(14,374)	(14,346)	<u>50,308</u>
28	BOND PROCEEDS AND INFRASTRUCTURE REIMBURSEMENTS TO DEVELOPER:											
29 30	INFRASTRUCTURE REIMBURSEMENT TO DEVELOPER FROM NET G.O. BOND PROCEEDS	0	0	0	0	0	0	(5,952,000)	0	0	0	0
31	INFRASTRUCUTRE REIMBURSEMENT TO DEVELOPER FROM EXCESS CASH	0	0	0	0	0	0	0	0	0	0	0
32	TRANSFER OF OIL AND GAS REVENUE TO CAPITAL PROJECTS FUND FOR DEV. REIMB. PROCEEDS FROM G.O. BONDS (SCH. 6)	0	0	0	(909,569) 0	(420,170) 0	(278,685) 0	(210,890) 6,400,000	(108,850) 0	0	0	0
33 34	COSTS OF BOND ISSUANCE @ 7%	0 0	<u>0</u>	0 0	0	0	0	(448,000)	0	0	0	0
35	TOTAL BOND PROCEEDS AND REIMBURSEMENT TO DEVELOPER FOR INFRASTRUCTUF	Ō	0	Ō	(909,569)	<u>(420,170)</u>	(278,685)	(210,890)	(108,850)	0	Ō	Ō
36		•	•	•	•	•	00 504	70.050	440.400	00.440	40.000	4 600
37 38	FUND BALANCE - JANUARY 1	<u>0</u>	<u>0</u>	<u>0</u>	<u>0</u>	<u>0</u>	<u>39,531</u>	<u>79,259</u>	<u>119,186</u>	<u>30,410</u>	<u>16,036</u>	<u>1,690</u>
	FUND BALANCE - DECEMBER 31	<u>0</u>	<u>0</u>	<u>0</u>	<u>0</u>	<u>39,531</u>	<u>79,259</u>	<u>119,186</u>	<u>30,410</u>	<u>16,036</u>	<u>1,690</u>	<u>51,999</u>
40					_	_	_					
	TOTAL NON-RATED G.O. BONDS OUTSTANDING @ 12/31 % OF NON-RATED G.O. BONDS OUTSTANDING/ASSESSED VALUE	<u>0</u> 0.00%	<u>0</u> 0.00%	<u>0</u> 0.00%	<u>0</u> 0.00%	<u>0</u> 0.00%	<u>0</u> 0.00%	<u>6,400,000</u> 69.94%	<u>6,320,000</u> 57.84%	<u>6,235,000</u> 57.06%	<u>6,145,000</u> 49.36%	<u>6,050,000</u> 42,53%
42		0.00 /0	0.00 /6	0.0078	0.00 /6	5.00 /8	<u>3.00 /8</u>	03.34 /0	<u>57.04 /0</u>	57.00 /8	<u>+3.30 /6</u>	<u>72.JJ /0</u>

1 2

3

4

5

11

12

13

18

19

20 21

26 27

28 29 30

31

36 37

38 39

40 41

	EXHIBIT IV - CASH FLOW FORECAST - DEBT SERVICE FUND ONLY										
		<u>2030</u>	<u>2031</u>	<u>2032</u>	<u>2033</u>	<u>2034</u>	<u>2035</u>	<u>2036</u>	<u>2037</u>	<u>2038</u>	<u>2039</u>
1 2 3	INCREMENTAL COMMERCIAL SQ. FT. DEVELOPED (SCHEDULE 5) CUMULATIVE COMMERCIAL SQ. FT. DEVELOPED CUMULATIVE HOTEL ROOMS DEVELOPED (SCHEDULE 5)	<u>30,000</u> <u>224,600</u> <u>100</u>	<u>35,000</u> 259,600 <u>100</u>	<u>0</u> 259,600 <u>100</u>	<u>30,000</u> <u>289,600</u> <u>100</u>	<u>35,000</u> <u>324,600</u> <u>100</u>	<u>0</u> <u>324,600</u> <u>100</u>	<u>30,000</u> <u>354,600</u> <u>100</u>	<u>35,000</u> <u>389,600</u> <u>100</u>	<u>0</u> <u>389,600</u> <u>100</u>	<u>170,400</u> <u>560,000</u> <u>100</u>
4	ASSESSED VALUATION COMMERCIAL (SCH. 5)	14,225,950	14,225,950	15,748,450	17,524,700	<u>17,524,700</u>	<u>19,047,200</u>	20,823,450	20,823,450	22,345,950	24,122,200
5	ASSESSED VALUATION OIL AND GAS (SCH. 5) MILL LEVY COMMERCIAL	<u>0</u> 50.00	<u>0</u> 50.00	<u>0</u> 50.00	<u>0</u> 50.00	<u>0</u> 50.00	<u>0</u> 50.00	<u>0</u> 50.00	<u>0</u> 50.00	<u>0</u> 50.00	<u>0</u> 50.00
7	MILL LEVY OIL AND GAS	<u>50.00</u>	<u>50.00</u>	<u>50.00</u>	<u>50.00</u> 50.00	50.00	<u>50.00</u>	<u>50.00</u>	<u>50.00</u>	<u>50.00</u> 50.00	50.00
8		<u>30.00</u>	30.00	00.00	<u>30.00</u>	30.00	<u>30.00</u>	<u>50.00</u>	<u>50.00</u>	00.00	<u>30.00</u>
9	REVENUES:										
10	PROPERTY TAXES (COMMERCIAL @ 50 MILLS)	711,298	711,298	787,423	876,235	876,235	952,360	1,041,173	1,041,173	1,117,298	1,206,110
11	PROPERTY TAXES (OIL AND GAS @ 50 MILLS)	0	0	0	0	0	0	0	0	0	0
12	SPECIFIC OWNERSHIP TAXES @ 6% OF PROP. TAXES	42,678	42,678	47,245	52,574	52,574	57,142	62,470	62,470	67,038	72,367
13	INTEREST INCOME - OTHER @ 1/2%	260	892	306	35	<u>160</u>	260	<u>687</u>	<u>1,498</u>	708	216
14	TOTAL REVENUES	754,235	<u>754,867</u>	<u>834,974</u>	<u>928,844</u>	<u>928,969</u>	<u>1,009,762</u>	<u>1,104,330</u>	<u>1,105,141</u>	<u>1,185,043</u>	<u>1,278,693</u>
10	EXPENDITURES:										
17	1.5% WELD COUNTY TREASURER'S COLLECTION FEE	10,669	10.669	11.811	13.144	13.144	14,285	15.618	15.618	16.759	18.092
18	TRANSFER TO VCMD #1	142,260	142,260	157.485	175,247	175.247	190,472	208,235	208.235	223,460	241,222
19	SERIES 2025 G.O. BONDS DEBT SERVICE (SCH. 6)	463,000	467,000	465,400	463,500	466,300	463,500	465,400	466,700	467,400	462,500
20	SERIES 2030 G.O. BONDS DEBT SERVICE (SCH. 6)	0	238,000	240,600	237,900	240,200	242,200	238,900	240,600	242,000	238,100
21	SERIES 2036 G.O. BONDS DEBT SERVICE (SCH. 6)	0	0	0	0	0	0	0	316,000	317,700	314,100
22	SERIES 2042 G.O. BONDS DEBT SERVICE (SCH. 6)	0	0	0	0	0	0	0	0	0	0
23	ALLOWANCE FOR ADMINISTRATION	10,000	10,000	10,000	10,000	10,000	10,000	10,000	10,000	10,000	10,000
24	BOND PAYING AGENT FEES TOTAL EXPENDITURES	<u>2,000</u>	<u>4,000</u> 871,929	<u>4,000</u> 889,296	<u>4.000</u> 903,791	<u>4,000</u> 908,891	4,000	4,000	<u>6.000</u> 1,263,152	<u>6,000</u>	<u>6.000</u> 1,290,014
25	TOTAL EXPENDITORES	<u>627,929</u>	0/1,929	009,290	903,791	906,691	<u>924,457</u>	<u>942,152</u>	1,203,132	<u>1,283,319</u>	1,290,014
27	EXCESS REVENUES OVER (UNDER) EXPENDITURES	<u>126,306</u>	<u>(117,062)</u>	<u>(54,322)</u>	<u>25,053</u>	<u>20,078</u>	<u>85,304</u>	<u>162,178</u>	<u>(158,012)</u>	<u>(98,276)</u>	<u>(11,321)</u>
29	BOND PROCEEDS AND INFRASTRUCTURE REIMBURSEMENTS TO DEVELOPER:										
30	INFRASTRUCTURE REIMBURSEMENT TO DEVELOPER FROM NET G.O. BOND PROCEEDS	(3,069,000)	0	0	0	0	0	(4,045,500)	0	0	0
31	INFRASTRUCUTRE REIMBURSEMENT TO DEVELOPER FROM EXCESS CASH	0	0	0	0	0	0	0	0	0	0
32	TRANSFER OF OIL AND GAS REVENUE TO CAPITAL PROJECTS FUND FOR DEV. REIMB.	0	0	0	0	0	0	0	0	0	0
33	PROCEEDS FROM G.O. BONDS (SCH. 6)	3,300,000	0	0	0	0	0	4,350,000	0	0	0
34	COSTS OF BOND ISSUANCE @ 7%	<u>(231,000)</u>	<u>0</u>	<u>0</u>	<u>0</u>	<u>0</u>	<u>0</u>	<u>(304,500)</u>	<u>0</u>	<u>0</u>	<u>0</u>
35	TOTAL BOND PROCEEDS AND REIMBURSEMENT TO DEVELOPER FOR INFRASTRUCTUF	<u>0</u>	<u>0</u>	<u>0</u>	<u>0</u>	<u>0</u>	<u>0</u>	<u>0</u>	<u>0</u>	<u>0</u>	<u>0</u>
37	FUND BALANCE - JANUARY 1	<u>51,999</u>	<u>178,305</u>	<u>61,243</u>	<u>6,921</u>	<u>31,974</u>	<u>52,053</u>	<u>137,357</u>	<u>299,535</u>	<u>141,523</u>	<u>43,247</u>
38 39	FUND BALANCE - DECEMBER 31	179 205	61 242	6,921	21 074	E2 0E2	<u>137,357</u>	299,535	141,523	43,247	31,926
10	FUIND DALAINGE - DEGEMIDER 31	<u>178,305</u>	<u>61,243</u>	0,921	<u>31,974</u>	<u>52,053</u>	137,337	299,035	141,523	43,247	31,920
11	TOTAL NON-RATED G.O. BONDS OUTSTANDING @ 12/31	9,250,000	<u>9,100,000</u>	<u>8,940,000</u>	8,775,000	<u>8,595,000</u>	<u>8,405,000</u>	<u>12,555,000</u>	<u>12,285,000</u>	<u>11,995,000</u>	<u>11,700,000</u>

65.02%

57.78%

<u>51.01%</u>

<u>50.07%</u>

45.12%

40.36%

60.29%

54.98%

49.73%

SEE CONSULTANT'S REPORT AND DISCLAIMER.

42 % OF NON-RATED G.O. BONDS OUTSTANDING/ASSESSED VALUE

48.50%

EXHIBIT IV - CASH FLOW FORECAST - DEBT SERVICE FUND ONLY

		<u>2040</u>	<u>2041</u>	<u>2042</u>	<u>2043</u>	<u>2044</u>	<u>2045</u>	<u>2046</u>	<u>2047</u>	<u>2048</u>	<u>2049</u>	<u>2050</u>
1 2 3 4 5 6 7	INCREMENTAL COMMERCIAL SQ. FT. DEVELOPED (SCHEDULE 5) CUMULATIVE COMMERCIAL SQ. FT. DEVELOPED CUMULATIVE HOTEL ROOMS DEVELOPED (SCHEDULE 5) ASSESSED VALUATION COMMERCIAL (SCH. 5) ASSESSED VALUATION OIL AND GAS (SCH. 5) MILL LEVY COMMERCIAL MILL LEVY OIL AND GAS	<u>560,000</u> <u>100</u> 24,122,200 <u>0</u> <u>50,00</u> 50,00	<u>560,000</u> <u>100</u> 32,770,000 <u>0</u> 50.00 50.00	<u>560,000</u> <u>100</u> 32,770,000 <u>0</u> <u>50.00</u> 50.00	<u>560,000</u> <u>100</u> 32,770,000 <u>0</u> 50.00 50.00	<u>560,000</u> <u>100</u> <u>32,770,000</u> <u>0</u> <u>50.00</u> 50.00	<u>560,000</u> <u>100</u> <u>32,770,000</u> <u>0</u> <u>50.00</u> 50.00	<u>560,000</u> <u>100</u> <u>32,770,000</u> <u>0</u> <u>50,00</u> 50,00	<u>9</u> <u>560,000</u> <u>100</u> <u>32,770,000</u> <u>0</u> <u>50.00</u> 50.00	<u>9</u> <u>560,000</u> <u>100</u> <u>32,770,000</u> <u>0</u> <u>50,00</u> 50,00	<u>9</u> <u>560,000</u> <u>100</u> <u>32,770,000</u> <u>0</u> <u>50,00</u> 50,00	0 560,000 100 32,770,000 0 50.00 50.00
8		00.00	00.00	00.00	00.00	00.00	00.00	00.00	00.00	00.00	00.00	00.00
9 10 11 12 13 14 15	REVENUES: PROPERTY TAXES (COMMERCIAL @ 50 MILLS) PROPERTY TAXES (OIL AND GAS @ 50 MILLS) SPECIFIC OWNERSHIP TAXES @ 6% OF PROP. TAXES INTEREST INCOME - OTHER @ 1/2% TOTAL REVENUES	1,206,110 0 72,367 <u>160</u> <u>1,278,636</u>	1,638,500 0 98,310 <u>91</u> <u>1,736,901</u>	1,638,500 0 98,310 <u>1,819</u> <u>1,738,629</u>	1,638,500 0 98,310 <u>3,557</u> <u>1,740,367</u>	1,638,500 0 98,310 <u>3.477</u> <u>1,740,287</u>	1,638,500 0 98,310 <u>3,405</u> <b>1,740,215</b>	1,638,500 0 98,310 <u>3,324</u> <u>1,740,134</u>	1,638,500 0 98,310 <u>3.242</u> <u>1,740,052</u>	1,638,500 0 98,310 <u>3,169</u> <u>1,739,979</u>	1,638,500 0 98,310 <u>3,113</u> <u>1,739,923</u>	1,638,500 0 98,310 <u>3.035</u> <b>1,739,845</b>
16 17 18 19 20 21 22 23 24 25 26	EXPENDITURES: 1.5% WELD COUNTY TREASURER'S COLLECTION FEE TRANSFER TO VCMD #1 SERIES 2025 G.O. BONDS DEBT SERVICE (SCH. 6) SERIES 2030 G.O. BONDS DEBT SERVICE (SCH. 6) SERIES 2036 G.O. BONDS DEBT SERVICE (SCH. 6) SERIES 2042 G.O. BONDS DEBT SERVICE (SCH. 6) ALLOWANCE FOR ADMINISTRATION BOND PAYING AGENT FEES TOTAL EXPENDITURES	18,092 241,222 462,300 239,200 315,500 0 10,000 <u>6,000</u> <b>1,292,314</b>	24,578 327,700 466,500 240,000 316,600 0 10,000 <u>6,000</u> <b>1,391,378</b>	24,578 327,700 464,800 240,500 317,400 0 10,000 <u>6,000</u> <b>1,390,978</b>	24,578 327,700 462,500 240,700 317,900 365,000 10,000 <u>8,000</u> <b>1,756,378</b>	24,578 327,700 464,600 318,100 361,100 10,000 <u>8,000</u> <b>1,754,678</b>	24,578 327,700 465,800 240,200 318,000 362,200 10,000 <u>8,000</u> <b>1,756,478</b>	24,578 327,700 466,100 239,500 317,600 363,000 10,000 <u>8,000</u> <b>1,756,478</b>	24,578 327,700 465,500 316,900 363,500 10,000 <u>8,000</u> <b>1,754,678</b>	24,578 327,700 464,000 315,900 363,700 10,000 <u>8,000</u> <b>1,751,078</b>	24,578 327,700 466,600 314,600 363,600 10,000 <u>8,000</u> <b>1,755,678</b>	24,578 327,700 463,000 238,400 318,000 363,200 10,000 <u>8,000</u> <b>1,752,878</b>
20	EXCESS REVENUES OVER (UNDER) EXPENDITURES	<u>(13,677)</u>	345,524	<u>347,651</u>	<u>(16,010)</u>	<u>(14,390)</u>	<u>(16,262)</u>	<u>(16,344)</u>	<u>(14,625)</u>	<u>(11,099)</u>	<u>(15,754)</u>	<u>(13,033)</u>
28 29 30 31 32 33 34 35	BOND PROCEEDS AND INFRASTRUCTURE REIMBURSEMENTS TO DEVELOPER: INFRASTRUCTURE REIMBURSEMENT TO DEVELOPER FROM NET G.O. BOND PROCEEDS INFRASTRUCUTRE REIMBURSEMENT TO DEVELOPER FROM EXCESS CASH TRANSFER OF OIL AND GAS REVENUE TO CAPITAL PROJECTS FUND FOR DEV. REIMB. PROCEEDS FROM G.O. BONDS (SCH. 6) COSTS OF BOND ISSUANCE @ 7% TOTAL BOND PROCEEDS AND REIMBURSEMENT TO DEVELOPER FOR INFRASTRUCTUF	0 0 0 <u>0</u> 0	0 0 0 0 0 0	(4,650,000) 0 5,000,000 (350,000) <b>0</b>	0 0 0 0	0 0 0 <u>0</u> 0	0 0 0 <u>0</u>	0 0 0 <u>0</u> 0	0 0 0 <u>0</u> 0	0 0 0 <u>0</u>	0 0 0 <u>0</u> <b>0</b>	0 0 0 0 0
36			-	-			-		-	-	-	-
37 38	FUND BALANCE - JANUARY 1	<u>31,926</u>	<u>18,249</u>	<u>363,773</u>	<u>711,424</u>	<u>695,414</u>	<u>681,023</u>	<u>664,761</u>	<u>648,417</u>	<u>633,792</u>	<u>622,693</u>	<u>606,939</u>
39	FUND BALANCE - DECEMBER 31	<u>18,249</u>	<u>363,773</u>	<u>711,424</u>	<u>695,414</u>	<u>681,023</u>	<u>664,761</u>	<u>648,417</u>	<u>633,792</u>	622,693	<u>606,939</u>	<u>593,906</u>
40 41 42	TOTAL NON-RATED G.O. BONDS OUTSTANDING @ 12/31 % OF NON-RATED G.O. BONDS OUTSTANDING/ASSESSED VALUE	<u>11,385,000</u> <u>34.74%</u>	<u>11,045,000</u> <u>33.70%</u>	<u>10,685,000</u> <u>32.61%</u>	<u>10,305,000</u> <u>31.45%</u>	<u>9,900,000</u> <u>30.21%</u>	<u>9,470,000</u> <u>28.90%</u>	<u>9,015,000</u> <u>27.51%</u>	8,535,000 26.05%	8,030,000 24.50%	<u>7,490,000</u> <u>22.86%</u>	<u>6,920,000</u> <u>21.12%</u>

#### EXHIBIT IV - CASH FLOW FORECAST - DEBT SERVICE FUND ONLY

		<u>2051</u>	<u>2052</u>	TOTALS
1 2 3 4 5 6 7 8	INCREMENTAL COMMERCIAL SQ. FT. DEVELOPED (SCHEDULE 5) CUMULATIVE COMMERCIAL SQ. FT. DEVELOPED CUMULATIVE HOTEL ROOMS DEVELOPED (SCHEDULE 5) ASSESSED VALUATION COMMERCIAL (SCH. 5) ASSESSED VALUATION OIL AND GAS (SCH. 5) MILL LEVY COMMERCIAL MILL LEVY OIL AND GAS	0 560,000 100 32,770,000 0 50.00 50.00	0 560,000 100 32,770,000 0 50.00 50.00	560,000 560,000 100 32,770,000 <u>0</u>
9 10 11 12 13 14 15	REVENUES: PROPERTY TAXES (COMMERCIAL @ 50 MILLS) PROPERTY TAXES (OIL AND GAS @ 50 MILLS) SPECIFIC OWNERSHIP TAXES @ 6% OF PROP. TAXES INTEREST INCOME - OTHER @ 1/2% TOTAL REVENUES	1,638,500 0 98,310 <u>2,970</u> <u>1,739,780</u>	1,638,500 0 98,310 <u>2,904</u> 1,7 <b>39,714</b>	32,537,311 1,928,163 1,952,239 <u>40,716</u> <b>36,458,429</b>
	EXPENDITURES: 1.5% WELD COUNTY TREASURER'S COLLECTION FEE TRANSFER TO VCMD #1 SERIES 2025 G.O. BONDS DEBT SERVICE (SCH. 6) SERIES 2030 G.O. BONDS DEBT SERVICE (SCH. 6) SERIES 2036 G.O. BONDS DEBT SERVICE (SCH. 6) SERIES 2042 G.O. BONDS DEBT SERVICE (SCH. 6) ALLOWANCE FOR ADMINISTRATION BOND PAYING AGENT FEES TOTAL EXPENDITURES	24,578 327,700 463,500 315,800 362,500 10,000 <u>8,000</u> <b>1,752,978</b>	24,578 327,700 462,800 318,300 361,500 10,000 <u>8,000</u> <b>1,750,678</b>	488,060 6,507,462 12,544,700 5,272,600 5,068,400 3,629,300 300,000 <u>150,000</u> <b>33,960,522</b>
26 27 28	EXCESS REVENUES OVER (UNDER) EXPENDITURES	<u>(13,198)</u>	<u>(10,964)</u>	<u>2,497,907</u>
20 29 30 31 32 33 34 35 36	BOND PROCEEDS AND INFRASTRUCTURE REIMBURSEMENTS TO DEVELOPER: INFRASTRUCTURE REIMBURSEMENT TO DEVELOPER FROM NET G.O. BOND PROCEEDS INFRASTRUCUTRE REIMBURSEMENT TO DEVELOPER FROM EXCESS CASH TRANSFER OF OIL AND GAS REVENUE TO CAPITAL PROJECTS FUND FOR DEV. REIMB. PROCEEDS FROM G.O. BONDS (SCH. 6) COSTS OF BOND ISSUANCE @ 7% TOTAL BOND PROCEEDS AND REIMBURSEMENT TO DEVELOPER FOR INFRASTRUCTUR	0 0 0 0 0 0 0	0 0 0 0 <u>0</u> 0	(17,716,500) 0 (1,928,163) 19,050,000 ( <u>1,333,500)</u> (1,928,163)
37 38	FUND BALANCE - JANUARY 1	<u>593,906</u>	<u>580,708</u>	<u>0</u>
39 40	FUND BALANCE - DECEMBER 31	<u>580,708</u>	<u>569,744</u>	<u>569,744</u>
41 42	TOTAL NON-RATED G.O. BONDS OUTSTANDING @ 12/31 % OF NON-RATED G.O. BONDS OUTSTANDING/ASSESSED VALUE	<u>6,315,000</u> <u>19.27%</u>	<u>5,675,000</u> <u>17.32%</u>	

#### VISTA COMMONS METROPOLITAN DISTRICT #4 FORECASTED BUILDOUT AND ASSESSED VALUATION FOR THE YEARS ENDING DECEMBER 31, 2019 THROUGH 2039

DRAFT DATED 7/9/2019 SUBJECT TO CHANGE & REVISION

#### SCHEDULE 5 - DEVELOPERS ESTIMATED BUILDOUT AND ASSESSED VALUATION FROM BUILDOUT

BUILDOUT/LANDUSE (INCLUDING	LOT VALUE	ES):															
Description of Units/Planning Area	Planned Number <u>Sq. Ft.</u>	Average Per Sq. Ft Values (*)	Total Actual Value	<u>2019</u>	<u>2020</u>	<u>2021</u>	<u>2022</u>	<u>2023</u>	<u>2024</u>	<u>2025</u>	<u>2026</u>	<u>2027</u>	<u>2028</u>	<u>2029</u>	<u>2030</u>	<u>2031</u>	<u>2032</u>
Commercial																	
Retail	285,500	175	49,962,500	0	0	23,100	0	0	71,500	0	0	30,000	0	0	30,000	0	0
Office	274,500	<u>175</u>	48,037,500	<u>0</u>	<u>0</u>	<u>0</u>	<u>0</u>	<u>0</u>	<u>0</u>	35,000	<u>0</u>	<u>0</u>	<u>35,000</u>	<u>0</u>	<u>0</u>	35,000	<u>0</u>
Total Incremental Commercial Total Cumulative Commercial	<u>560,000</u>	<u>175</u>	<u>98.000.000</u>	<u>0</u> 0	<u>0</u> 0	<u>23,100</u> <u>23,100</u>	<u>0</u> 23,100	<u>0</u> 23,100	<u>71,500</u> 94,600	<u>35,000</u> <u>129,600</u>	<u>0</u> 129,600	<u>30,000</u> <u>159,600</u>	<u>35,000</u> <u>194,600</u>	<u>0</u> 194,600	<u>30,000</u> 224,600	<u>35,000</u> 259,600	<u>0</u> 259.600
Hotel	<u>100</u>	150,000	<u>15,000,000</u>	<u>0</u>	<u>0</u>	<u>0</u>	<u>0</u>	<u>0</u>	<u>100</u>	<u>0</u>	<u>0</u>	<u>0</u>	<u>0</u>	<u>0</u>	<u>0</u>	<u>0</u>	<u>0</u>
			<u>113,000,000</u>														
SOURCE: Pinnacle Consulting Gro	oup, Inc.																
Estimated Values (Uninflated):																	
Retail				0	0	4,042,500	0	0	12,512,500	0	0	5,250,000	0	0	5,250,000	0	0
Office				0	0	0	0	0	0	6,125,000	0	0	6,125,000	0	0	6,125,000	0
Hotel				<u>0</u>	<u>0</u>	<u>0</u>	<u>0</u>	<u>0</u>	<u>15,000,000</u>	<u>0</u>	<u>0</u>	<u>0</u>	<u>0</u>	<u>0</u>	<u>0</u>	<u>0</u>	<u>0</u>
Estimated Value Of Commercial Bu	ildout - Enti	re Project (Ur	ninflated)	<u>0</u>	<u>0</u>	4,042,500	<u>0</u>	<u>0</u>	27,512,500	<u>6,125,000</u>	<u>0</u>	5,250,000	6,125,000	<u>0</u>	5,250,000	<u>6,125,000</u>	<u>0</u>
Proj. Assessed Value - Incremental	(@29%):																
Total Incremental Assessed Valuation	- All Source	s		<u>0</u>	<u>0</u>	1,172,325	<u>0</u>	<u>0</u>	7,978,625	1,776,250	<u>0</u>	1,522,500	1,776,250	<u>0</u>	1,522,500	1,776,250	<u>0</u>
Proj. Assessed Value By Year - Cun	nulative (Un	ninflated):		<u>0</u>	<u>0</u>	1,172,325	1,172,325	1,172,325	<u>9,150,950</u>	10,927,200	10,927,200	12,449,700	14,225,950	14,225,950	15,748,450	17,524,700	17,524,700
Year Assessed Valuation Certified	To VCMD #4	L		2020	2021	2022	2023	2024	2025	2026	2027	2028	2029	2030	2031	2032	2033
Year Taxes Received By VCMD #4				2021	2022	2023	2024	2025	2026	2027	2028	2029	2030	2031	2032	2033	2034
SEE CONSULTANT'S BEDORT AND		ED															

#### VISTA COMMONS METROPOLITAN DISTRICT #4 FORECASTED BUILDOUT AND ASSESSED VALUATION FOR THE YEARS ENDING DECEMBER 31, 2019 THROUGH 2039

#### SCHEDULE 5 - DEVELOPERS ESTIMATED BUILDOUT AND ASSESSED VALUATION FROM BUILDOUT

BUILDOUT/LANDUSE (INCLUDING	LOT VALU	ES):									
Description of Units/Planning Area	Planned Number <u>Sq. Ft.</u>	Average Per Sq. Ft Values (*)	Total Actual Value	<u>2033</u>	<u>2034</u>	<u>2035</u>	<u>2036</u>	<u>2037</u>	<u>2038</u>	<u>2039</u>	TOTALS
Commercial											
Retail	285,500	175	49,962,500	30,000	0	0	30,000	0	0	70,900	285,500
Office	274,500	<u>175</u>	48,037,500	<u>0</u>	35,000	<u>0</u>	<u>0</u>	35,000	<u>0</u>	99,500	274,500
Total Incremental Commercial	<u>560,000</u>	<u>175</u>	<u>98,000,000</u>	<u>30,000</u>	<u>35,000</u>	<u>0</u>	<u>30,000</u>	<u>35,000</u>	<u>0</u>	<u>170,400</u>	<u>560,000</u>
Total Cumulative Commercial				<u>289,600</u>	324,600	<u>324,600</u>	<u>354,600</u>	<u>389,600</u>	<u>389,600</u>	<u>560,000</u>	560,000
Hotel	<u>100</u>	150,000	15,000,000	<u>0</u>	<u>0</u>	<u>0</u>	<u>0</u>	<u>0</u>	<u>0</u>	<u>0</u>	<u>100</u>
			<u>113,000,000</u>								
SOURCE: Pinnacle Consulting Gro	oup, Inc.										
Estimated Values (Uninflated):											
Retail				5,250,000	0	0	5,250,000	0	0	12,407,500	49,962,500
Office				0	6,125,000	0	0	6,125,000	0	17,412,500	48,037,500
Hotel				<u>0</u>	<u>0</u>	<u>0</u>	<u>0</u>	<u>0</u>	<u>0</u>	<u>0</u>	15,000,000
Estimated Value Of Commercial Bu	ildout - Enti	re Project (Un	inflated)	<u>5,250,000</u>	<u>6,125,000</u>	<u>0</u>	5,250,000	<u>6,125,000</u>	<u>0</u>	<u>29.820,000</u>	<u>113,000,000</u>
Proj. Assessed Value - Incremental	(@29%):										
Total Incremental Assessed Valuation	. ,	s		1,522,500	1,776,250	<u>0</u>	1,522,500	1,776,250	<u>0</u>	8,647,800	32,770,000
Proj. Assessed Value By Year - Cun	nulative (Un	ninflated):		19,047,200	20,823,450	20,823,450	22,345,950	24,122,200	24,122,200	32,770,000	32,770,000
Year Assessed Valuation Certified 1	ar Assessed Valuation Certified To VCMD #4						2037	2038	2039	2040	
Year Taxes Received By VCMD #4	ar Taxes Received By VCMD #4						2038	2039	2040	2041	

#### SCHEDULE 6 - GENERAL OBLIGATION BOND ISSUES AND DEBT SERVICE REQUIREMENTS

SIZE OF GENERAL OBLIGATION BOND ISSUES

#### BOND ISSUES

Г

BOND ISSUE <u>DATE</u> 12/01/2025 NON-RATED 12/01/2030 NON-RATED 12/01/2036 NON-RATED 12/01/2042 NON-RATED TOTALS DETAILED ANNUAL DEB	NET PROCEEDS 5,952,000 3,069,000 4,045,500 4,650,000 17,716,500	448,000         6,400,000           231,000         3,300,000           304,500         4,350,000           350,000         5,000,000           1,333,500         19,050,000		2019 0 0 0 0 0 0	2020 0 0 0 0 0 <b>0</b> <b>0</b>	2021 0 0 0 0 0 0 0	2022 0 0 0 0 0 0 <b>0</b>	2023 0 0 0 0 0 0 0	2024 0 0 0 0 0 0	2025 0 0 0 0 0 0	2026 464,000 0 0 464,000	2027 464,200 0 0 464,200	2028 464,100 0 0 464,100	2029 463,700 0 0 463,700
12/01/2025 NON-RATED	NEW \$ 30 YR	PRINCIPAL INTEREST @ 6.0% TOTAL DEBT SERVICE TOTAL LTD. G.O. BONDS	SOUTSTANDING @ 12/31	0 0 0	0 0 0 0	0 0 0 0	0 0 0 0	0 0 0 0	0 0 0 0	0 0 6,400,000	80,000 384,000 464,000 6,320,000	85,000 379,200 464,200 6,235,000	90,000 374,100 464,100 6,145,000	95,000 368,700 463,700 6,050,000
12/01/2030 NON-RATED	NEW \$ 30 YR	PRINCIPAL INTEREST @ 6.0% TOTAL DEBT SERVICE TOTAL LTD. G.O. BONDS	SOUTSTANDING @ 12/31	0 0 0	0 0 0	0 0 0	0 0 0	0 0 0	0 0 0 0	0 0 0 0	0 0 0 0	0 0 0 0	0 0 0 0	0 0 0
12/01/2036 NON-RATED	NEW \$ 30 YR	PRINCIPAL INTEREST @ 6.0% TOTAL DEBT SERVICE TOTAL LTD. G.O. BONDS	SOUTSTANDING @ 12/31	0 0 0	0 0 0	0 0 0	0 0 0	0 0 0	0 0 0 0	0 0 0 0	0 0 0 0	0 0 0 0	0 0 0 0	0 0 0
12/01/2042 NON-RATED	NEW \$ 30 YR	PRINCIPAL INTEREST @ 6.0% TOTAL DEBT SERVICE TOTAL LTD. G.O. BONDS	SOUTSTANDING @ 12/31	0 0 0 0	0 0 0 0	0 0 0 0	0 0 0 0	0 0 0 0	0 0 0 0	0 0 0 0	0 0 0 0	0 0 0 0	0 0 0 0	0 0 0 0
				<u>0</u>	<u>0</u>	<u>0</u>	<u>0</u>	<u>0</u>	<u>0</u>	<u>6,400,000</u>	<u>6,320,000</u>	<u>6,235,000</u>	<u>6,145,000</u>	<u>6,050,000</u>

SEE CONSULTANT'S REPORT AND DISCLAIMER.

DRAFT DATED 7/9/2019 SUBJECT TO CHANGE & REVISION

#### SCHEDULE 6 - GENERAL OBLIGATION BOND ISSUES AND DEBT SERVICE REQUIREMENTS

#### BOND ISSUES

SIZE OF GENERA	AL OBLIGATI	ON BOND IS												
BOND	NET	OTUED	GROSS											
ISSUE	NET	OTHER	BOND											
DATE	PROCEEDS		ISSUE	<u>2030</u>	<u>2031</u>	<u>2032</u>	<u>2033</u>	<u>2034</u>	2035	<u>2036</u>	<u>2037</u>	<u>2038</u>	<u>2039</u>	<u>2040</u>
12/01/2025 NON-RATED	5,952,000	448,000	6,400,000	463,000	467,000	465,400	463,500	466,300	463,500	465,400	466,700	467,400	462,500	462,300
12/01/2030 NON-RATED	3,069,000	231,000	3,300,000	0	238,000	240,600	237,900	240,200	242,200	238,900	240,600	242,000	238,100	239,200
12/01/2036 NON-RATED	4,045,500	304,500	4,350,000	0	0	0	0	0	0	0	316,000	317,700	314,100	315,500
12/01/2042 NON-RATED	4,650,000	350,000	5,000,000	0	0	0	0	0	0	0	0	0	0	0
TOTALS	17,716,500		19,050,000	463,000	705,000	706,000	701,400	706,500	705,700	704,300	1,339,300	1,344,800	1,328,800	1,332,500
12/01/2025 NON-RATED	NEW \$ 30 YR	PRINCIPAL		100,000 363,000	110,000 357,000	115,000 350,400	120,000 343,500	130,000 336,300	135,000 328,500	145,000 320,400	155,000 311,700	165,000 302,400	170,000 292,500	180,000 282,300
		TOTAL DEB	BT SERVICE	463,000	467,000	465,400	463,500	466,300	463,500	465,400	466,700	467,400	462,500	462,300
		TOTAL LTD	. G.O. BONDS OUTSTANDING @ 12	2/31 5,950,000	5,840,000	5,725,000	5,605,000	5,475,000	5,340,000	5,195,000	5,040,000	4,875,000	4,705,000	4,525,000
12/01/2030 NON-RATED	NEW \$	PRINCIPAL		0	40,000	45,000	45,000	50,000	55,000	55,000	60,000	65,000	65,000	70,000
	30 YR	INTEREST (	@ 6.0%	0	198,000	195,600	192,900	190,200	187,200	183,900	180,600	177,000	173,100	169,200
		TOTAL DEB	BT SERVICE	0	238,000	240,600	237,900	240,200	242,200	238,900	240,600	242,000	238,100	239,200
		TOTAL LTD	. G.O. BONDS OUTSTANDING @ 12	2/31 3,300,000	3,260,000	3,215,000	3,170,000	3,120,000	3,065,000	3,010,000	2,950,000	2,885,000	2,820,000	2,750,000
12/01/2026 NON DATED				0	0	0	0	0	0	0	55 000	60.000	60.000	65 000

	30 YR	TOTAL DEBT SERVICE TOTAL LTD. G.O. BONDS OUTSTANDING @ 12/31	363,000 463,000 5,950,000	357,000 467,000 5,840,000	350,400 465,400 5,725,000	343,500 463,500 5,605,000	336,300 466,300 5,475,000	328,500 463,500 5,340,000	320,400 465,400 5,195,000	311,700 466,700 5,040,000	302,400 467,400 4,875,000	292,500 462,500 4,705,000	282,300 462,300 4,525,000	
12/01/2030 NON-RATED	NEW \$ 30 YR	PRINCIPAL INTEREST @ 6.0% TOTAL DEBT SERVICE TOTAL LTD. G.O. BONDS OUTSTANDING @ 12/31	0 0 3,300,000	40,000 198,000 238,000 3,260,000	45,000 195,600 240,600 3,215,000	45,000 192,900 237,900 3,170,000	50,000 190,200 240,200 3,120,000	55,000 187,200 242,200 3,065,000	55,000 183,900 238,900 3,010,000	60,000 180,600 240,600 2,950,000	65,000 177,000 242,000 2,885,000	65,000 173,100 238,100 2,820,000	70,000 169,200 239,200 2,750,000	
12/01/2036 NON-RATED	NEW \$ 30 YR	PRINCIPAL INTEREST @ 6.0% TOTAL DEBT SERVICE TOTAL LTD. G.O. BONDS OUTSTANDING @ 12/31	0 0 0 0	0 0 0 0	0 0 0 0	0 0 0 0	0 0 0 0	0 0 0 0	0 0 4,350,000	55,000 261,000 316,000 4,295,000	60,000 257,700 317,700 4,235,000	60,000 254,100 314,100 4,175,000	65,000 250,500 315,500 4,110,000	
12/01/2042 NON-RATED	NEW \$ 30 YR	PRINCIPAL INTEREST @ 6.0% TOTAL DEBT SERVICE TOTAL LTD. G.O. BONDS OUTSTANDING @ 12/31	0 0 0 0	0 0 0 0	0 0 0 0	0 0 0 0	0 0 0 0	0 0 0 0	0 0 0 0	0 0 0 0	0 0 0 0	0 0 0 0	0 0 0 0	

<u>9,250,000</u> <u>9,100,000</u> <u>8,940,000</u> <u>8,775,000</u> <u>8,595,000</u> <u>8,405,000</u> <u>12,555,000</u> <u>12,285,000</u> <u>11,995,000</u> <u>11,700,000</u> <u>11,385,000</u>

#### SCHEDULE 6 - GENERAL OBLIGATION BOND ISSUES AND DEBT SERVICE REQUIREMENTS

#### BOND ISSUES

SIZE OF GENERA	AL OBLIGATI	ON BOND IS	SUES											
BOND			GROSS											
ISSUE	NET	OTHER	BOND											
DATE	PROCEEDS	COSTS	ISSUE	<u>2041</u>	2042	2043	2044	2045	2046	2047	2048	2049	2050	<u>2051</u>
12/01/2025 NON-RATED	5,952,000	448,000	6,400,000	466,500	464,800	462,500	464,600	465,800	466,100	465,500	464,000	466,600	463,000	463,500
12/01/2030 NON-RATED	3,069,000	231,000	3,300,000	240,000	240,500	240,700	240,600	240,200	239,500	238,500	237,200	240,600	238,400	240,900
12/01/2036 NON-RATED	4,045,500	304,500	4,350,000	316,600	317,400	317,900	318,100	318,000	317,600	316,900	315,900	314,600	318,000	315,800
12/01/2042 NON-RATED	4,650,000	350,000	5,000,000	0	0	365,000	361,100	362,200	363,000	363,500	363,700	363,600	363,200	362,500
TOTALS	17,716,500	1,333,500	19,050,000	1,339,700	1,340,100	1,704,000	1,702,500	1,704,200	1,703,800	1,701,300	1,696,700	1,700,000	1,700,600	1,698,500

#### DETAILED ANNUAL DEBT SERVICE REQUIREMENTS:

12/01/2025 NON-RATED	NEW \$ 30 YR	PRINCIPAL INTEREST @ 6.0% TOTAL DEBT SERVICE TOTAL LTD. G.O. BONDS OUTSTANDING @ 12/31	195,000 271,500 466,500 4,330,000	205,000 259,800 464,800 4,125,000	215,000 247,500 462,500 3,910,000	230,000 234,600 464,600 3,680,000	245,000 220,800 465,800 3,435,000	260,000 206,100 466,100 3,175,000	275,000 190,500 465,500 2,900,000	290,000 174,000 464,000 2,610,000	310,000 156,600 466,600 2,300,000	325,000 138,000 463,000 1,975,000	345,000 118,500 463,500 1,630,000
12/01/2030 NON-RATED	NEW \$ 30 YR	PRINCIPAL INTEREST @ 6.0% TOTAL DEBT SERVICE TOTAL LTD. G.O. BONDS OUTSTANDING @ 12/31	75,000 165,000 240,000 2,675,000	80,000 160,500 240,500 2,595,000	85,000 155,700 240,700 2,510,000	90,000 150,600 240,600 2,420,000	95,000 145,200 240,200 2,325,000	100,000 139,500 239,500 2,225,000	105,000 133,500 238,500 2,120,000	110,000 127,200 237,200 2,010,000	120,000 120,600 240,600 1,890,000	125,000 113,400 238,400 1,765,000	135,000 105,900 240,900 1,630,000
12/01/2036 NON-RATED	NEW \$ 30 YR	PRINCIPAL INTEREST @ 6.0% TOTAL DEBT SERVICE TOTAL LTD. G.O. BONDS OUTSTANDING @ 12/31	70,000 246,600 316,600 4,040,000	75,000 242,400 317,400 3,965,000	80,000 237,900 317,900 3,885,000	85,000 233,100 318,100 3,800,000	90,000 228,000 318,000 3,710,000	95,000 222,600 317,600 3,615,000	100,000 216,900 316,900 3,515,000	105,000 210,900 315,900 3,410,000	110,000 204,600 314,600 3,300,000	120,000 198,000 318,000 3,180,000	125,000 190,800 315,800 3,055,000
12/01/2042 NON-RATED	NEW \$ 30 YR	PRINCIPAL INTEREST @ 6.0% TOTAL DEBT SERVICE TOTAL LTD. G.O. BONDS OUTSTANDING @ 12/31	0 0 0 0	0 0 5,000,000	65,000 300,000 365,000 4,935,000	65,000 296,100 361,100 4,870,000	70,000 292,200 362,200 4,800,000	75,000 288,000 363,000 4,725,000	80,000 283,500 363,500 4,645,000	85,000 278,700 363,700 4,560,000	90,000 273,600 363,600 4,470,000	95,000 268,200 363,200 4,375,000	100,000 262,500 362,500 4,275,000
			<u>11,045,000</u>	<u>10,685,000</u>	10,305,000	<u>9,900,000</u>	9,470,000	<u>9,015,000</u>	<u>8,535,000</u>	<u>8,030,000</u>	<u>7,490,000</u>	<u>6,920,000</u>	<u>6,315,000</u>

#### SCHEDULE 6 - GENERAL OBLIGATION BOND ISSUES AND DEBT SERVICE REQUIREMENTS

#### BOND ISSUES

SIZE OF GENERA	AL OBLIGATIO	ON BOND IS	SUES	
BOND			GROSS	
ISSUE	NET	OTHER	BOND	
DATE	PROCEEDS	COSTS	ISSUE	2052
12/01/2025 NON-RATED	5,952,000	448,000	6,400,000	462,800
12/01/2030 NON-RATED	3,069,000	231,000	3,300,000	237,800
12/01/2036 NON-RATED	4,045,500	304,500	4,350,000	318,300
12/01/2042 NON-RATED	4,650,000	350,000	5,000,000	361,500
TOTALS	17,716,500	1,333,500	19,050,000	<u>1,698,700</u>

#### DETAILED ANNUAL DEBT SERVICE REQUIREMENTS:

12/01/2025 NON-RATED	NEW \$ 30 YR	PRINCIPAL INTEREST @ 6.0% TOTAL DEBT SERVICE TOTAL LTD. G.O. BONDS OUTSTANDING @ 12/31	365,000 97,800 462,800 1,265,000	5,135,000 7,409,700 12,544,700 1,265,000
12/01/2030 NON-RATED	NEW \$ 30 YR	PRINCIPAL INTEREST @ 6.0% TOTAL DEBT SERVICE TOTAL LTD. G.O. BONDS OUTSTANDING @ 12/31	140,000 97,800 237,800 1,490,000	1,810,000 3,462,600 5,272,600 1,490,000
12/01/2036 NON-RATED	NEW \$ 30 YR	PRINCIPAL INTEREST @ 6.0% TOTAL DEBT SERVICE TOTAL LTD. G.O. BONDS OUTSTANDING @ 12/31	135,000 183,300 318,300 2,920,000	1,430,000 3,638,400 5,068,400 2,920,000
12/01/2042 NON-RATED	NEW \$ 30 YR	PRINCIPAL INTEREST @ 6.0% TOTAL DEBT SERVICE TOTAL LTD. G.O. BONDS OUTSTANDING @ 12/31	105,000 256,500 361,500 4,170,000	830,000 2,799,300 3,629,300 4,170,000

<u>5,675,000</u> <u>5,675,000</u>

#### VISTA COMMONS METROPOLITAN DISTRICTS #1 - #4 FORECASTED BUILDOUT AND ASSESSED VALUATION FOR THE YEARS ENDING DECEMBER 31, 2019 THROUGH 2024

#### DRAFT DATED 7/9/2019 SUBJECT TO CHANGE & REVISION

#### SCHEDULE 7 - ESTIMATED OIL & GAS REVENUE

#### AND ASSESSED VALUATION FROM BUILDOUT

#### GENERATED FROM EXISTING WELLS

	2019	2020	2021	2022	2023	2024	TOTALS
Estimated Actual Value Of Oil and Gas - Entire Project (Uninflated) District #4	<u>0</u>	<u>20,790,144</u>	<u>9,603,881</u>	<u>6,369,934</u>	<u>4,820,336</u>	<u>2,488,001</u>	44,072,295
Proj. Assessed Value - Incremental (87.5%): District #4	<u>0</u>	<u>18,191,376</u>	<u>8.403.396</u>	<u>5.573.692</u>	<u>4,217,794</u>	<u>2.177.001</u>	<u>38,563,258</u>
Year Assessed Valuation Certified To VCMD #4 Year Taxes Received By VCMD #4	2020 2021	2021 2022	2022 2023	2023 2024	2024 2025	2025 2026	

#### DRAFT DATED 7/9/2019 SUBJECT TO CHANGE & REVISION

1	EXHIBIT V - CAPITAL PROJECTS FUND CAPITAL EXPENDITURES (PINACLE CONSULTING GROUP, INC):	TOTALS	DISTRICT 1	DISTRICT 2	DISTRICT 3	DISTRICT 4	<u>2019</u>	<u>2020</u>	<u>2021</u>	2022
2	CAFITAL EXPENDITURES (FINAGLE CONSOLTING GROUP, INC).									
2	GRADING AND EARTHWORK	2.187.194	48.128	643.036	407.217	1.088.813	691.165	0	54.441	407.217
4	WATER SYSTEM	3.117.732	40,120	1.377.010	591,784	1,148,938	031,103	459,003	459,003	524,757
	NON POTABLE WATER	4.213.525	Ő	1,627,817	1,101,652	1,484,057	0	542,606	542,606	665,011
6	SANITARY SEWER	1.581.675	0 0	1,012,305	173,235	396,135	506,153	506,153	199,755	173,235
7	STORM DRAINAGE	1.834.535	48,960	646.345	257.350	881,880	122,120	191.062	191.062	274.647
8	STREET IMPROVEMENTS	13.804.731	5,250	4.632.344	2,396,475	6.770.662	5,250	0	2,316,172	2,316,172
9	LANDSCAPING	4,762,123	445,682	1,672,771	1,260,077	1,383,593	222,841	222,841	836,385	836,385
10	OFFSITE AND OTHER UTILITIES	3,859,650	0	1,486,333	949,783	1,423,533	0	0	493,510	1,034,833
11	PARK AND RECREATION AMENITIES	4,000,000	0	166,667	1,666,667	2,166,667	0	0	0	166,667
12	SITE IMPROVEMENTS	2,152,184	0	132,800	727,704	1,291,680	0	0	130,984	211,941
13										
14	DIRECT CONSTRUCTION COSTS SUBTOTAL	<u>41,513,349</u>	548,020	13,397,427	<u>9,531,944</u>	18,035,957	1,547,528	1,921,664	5,223,917	6,610,866
15	ENGINEERING DESIGN AND ADMIN (7%)	2,905,934	<u>38,361</u>	937,820	667,236	1,262,517	108,327	134,516	365,674	462,761
16	CONSTRUCTION MANAGEMENT AND ADMIN (8%)	3,321,068	43,842	1,071,794	762,556	1,442,877	123,802	153,733	417,913	528,869
17	GEOTECH ENGINEER/MATERIALS TESTING (3%)	1,245,400	<u>16,441</u>	401,923	285,958	541,079	46,426	57,650	<u>156,718</u>	198,326
18	CONSTRUCTION CONTINGENCY (10%)	4,151,335	54,802	1,339,743	953,194	1,803,596	154,753	192,166	522,392	661,087
19	TOTAL CAPITAL IMPROVEMENTS	53,137,086	701,466	17,148,707	12,200,888	23,086,025	1,980,836	2,459,730	6,686,614	8,461,908
20										
21	CAPITAL EXPENDITURE FUNDING SOURCES:	TOTALS	DISTRICT 1	DISTRICT 2	DISTRICT 3	DISTRICT 4	2019	2020	2021	2022
22	DEVELOPER CAPITAL LOANS	53,137,086	701,466	17,148,707	12,200,888	23,086,025	1,980,836	2,459,730	6,686,614	8,461,908
23	REPAYMENT OF DEVELOPER CAPITAL LOANS	(31,037,163)	0	(4,510,500)	(6,882,000)	(19,644,663)	0	0	0	(909,569)
24	NET G.O. BOND PROCEEDS TRANSFERRED FROM DIST. 2	4,510,500		4,510,500			0	0	0	0
25	NET G.O. BOND PROCEEDS TRANSFERRED FROM DIST. 3	6,882,000			6,882,000		0	0	0	0
26	OIL AND GAS REVENUE TRANSFERRED FROM DIST. 4	1,928,163				1,928,163	0	0	0	909,569
27	NET G.O. BOND PROCEEDS TRANSFERRED FROM DIST. 4	<u>17,716,500</u>				17,716,500	<u>0</u>	<u>0</u>	<u>0</u>	<u>0</u>
28	TOTAL CAPITAL EXPENDITURE FUNDING SOURCES	<u>59,352,972</u>					<u>1,980,836</u>	<u>2,459,730</u>	<u>6,686,614</u>	<u>8,461,908</u>
29										
30	CUMULATIVE DEVELOPER CAPITAL LOANS OUTSTANDING	<u>22,099,924</u>	<u>701,466</u>	<u>12,638,207</u>	<u>5,318,888</u>	<u>3,441,362</u>	<u>1,980,836</u>	<u>4,440,566</u>	<u>11,127,180</u>	<u>18,679,520</u>

#### VISTA COMMONS METROPOLITAN DISTRICT #2 - #4 CASH FLOW FORECAST - BUDGETARY BASIS CAPITAL PROJECTS FUND

FOR THE YEARS ENDING DECEMBER 31, 2019 THROUGH 2042

EXHIBIT V - CAPITAL PROJECTS FUND CAPITAL EXPENDITURES (PINACLE CONSULTING GROUP, INC):	<u>2023</u>	<u>2024</u>	<u>2025</u>	<u>2026</u>	<u>2027</u>	<u>2028</u>	<u>2029</u>	<u>2030</u>	<u>2031</u>
3 GRADING AND EARTHWORK	0	0	0	1,034,372	0	0	0	0	0
4 WATER SYSTEM	65.754	65,754	65,754	154,134	154,134	154,134	154,134	154,134	88,380
5 NON POTABLE WATER	122,406	122,406	122,406	236,564	236.564	236,564	236,564	236.564	114,158
6 SANITARY SEWER	0	0	0	196,380	0	0	0	0	0
7 STORM DRAINAGE	21,721	21,721	21,721	167,516	83,061	83,061	83,061	83,061	61,340
8 STREET IMPROVEMENTS	0	342,354	342,354	342,354	342,354	957,868	957,868	957,868	615,515
9 LANDSCAPING	0	0	0	252,015	252,015	752,015	252,015	252,015	0
10 OFFSITE AND OTHER UTILITIES	0	0	0	656,623	73,290	73,290	73,290	73,290	0
11 PARK AND RECREATION AMENITIES	750,000	750,000	0	166,667	0	0	0	0	666,667
12 SITE IMPROVEMENTS	145,541	145,541	145,541	239,933	94,392	94,392	94,392	94,392	94,392
13									
14 DIRECT CONSTRUCTION COSTS SUBTOTAL	<u>1,105,421</u>	1,447,775	<u>697,775</u>	3,446,557	1,235,810	2,351,324	1,851,324	<u>1,851,324</u>	<u>1,640,452</u>
15 ENGINEERING DESIGN AND ADMIN (7%)	<u>77,379</u>	<u>101,344</u>	48,844	<u>241,259</u>	86,507	<u>164,593</u>	<u>129,593</u>	<u>129,593</u>	114,832
16 CONSTRUCTION MANAGEMENT AND ADMIN (8%)	88,434	<u>115,822</u>	55,822	275,725	<u>98,865</u>	<u>188,106</u>	<u>148,106</u>	<u>148,106</u>	131,236
17 GEOTECH ENGINEER/MATERIALS TESTING (3%)	<u>33,163</u>	<u>43,433</u>	<u>20,933</u>	<u>103,397</u>	<u>37,074</u>	70,540	<u>55,540</u>	<u>55,540</u>	49,214
18 CONSTRUCTION CONTINGENCY (10%)	<u>110,542</u>	144,777	69,777	344,656	123,581	235,132	<u>185,132</u>	185,132	164,045
19 TOTAL CAPITAL IMPROVEMENTS	1,414,939	1,853,151	<u>893,151</u>	4,411,593	1,581,836	<u>3,009,695</u>	2,369,695	2,369,695	2,099,778
20									
21 CAPITAL EXPENDITURE FUNDING SOURCES:	<u>2023</u>	<u>2024</u>	<u>2025</u>	<u>2026</u>	2027	<u>2028</u>	<u>2029</u>	<u>2030</u>	<u>2031</u>
22 DEVELOPER CAPITAL LOANS	1,414,939	1,853,151	893,151	4,411,593	1,581,836	3,009,695	2,369,695	2,369,695	2,099,778
23 REPAYMENT OF DEVELOPER CAPITAL LOANS	(2,931,170)	(2,324,685)	(6,162,890)	(1,038,850)	0	0	(4,045,500)	(3,069,000)	0
24 NET G.O. BOND PROCEEDS TRANSFERRED FROM DIST. 2	2,511,000	0	0	930,000	0	0	1,069,500	0	0
25 NET G.O. BOND PROCEEDS TRANSFERRED FROM DIST. 3	0	2,046,000	0	0	0	0	2,976,000	0	0
26 OIL AND GAS REVENUE TRANSFERRED FROM DIST. 4	420,170	278,685	210,890	108,850	0	0	0	0	0
27 NET G.O. BOND PROCEEDS TRANSFERRED FROM DIST. 4		4 050 454	5,952,000		4 504 020	$\frac{0}{2}$	$\frac{0}{5}$	3,069,000	$\frac{0}{2}$
28 TOTAL CAPITAL EXPENDITURE FUNDING SOURCES	<u>1,414,939</u>	<u>1,853,151</u>	<u>893,151</u>	<u>4,411,593</u>	<u>1,581,836</u>	<u>3,009,695</u>	<u>2,369,695</u>	<u>2,369,695</u>	<u>2,099,778</u>
29 30 CUMULATIVE DEVELOPER CAPITAL LOANS OUTSTANDING	<u>17,163,289</u>	<u>16,691,756</u>	<u>11,422,018</u>	<u>14,794,761</u>	<u>16,376,597</u>	<u>19,386,292</u>	<u>17,710,488</u>	<u>17,011,183</u>	<u>19,110,961</u>

#### VISTA COMMONS METROPOLITAN DISTRICT #2 - #4 CASH FLOW FORECAST - BUDGETARY BASIS CAPITAL PROJECTS FUND

FOR THE YEARS ENDING DECEMBER 31, 2019 THROUGH 2042

1	EXHIBIT V - CAPITAL PROJECTS FUND CAPITAL EXPENDITURES (PINACLE CONSULTING GROUP, INC):	<u>2032</u>	<u>2033</u>	<u>2034</u>	<u>2035</u>	<u>2036</u>	<u>2037</u>	<u>2038</u>	<u>2039</u>	<u>2040</u>
3	GRADING AND EARTHWORK	0	0	0	0	0	0	0	0	0
4	WATER SYSTEM	88,380	88,380	88,380	88,380	88,380	88,380	88,380	88,380	88,380
5	NON POTABLE WATER	114,158	114,158	114,158	114,158	114,158	114,158	114,158	114,158	114,158
6	SANITARY SEWER	0	0	0	0	0	0	0	0	0
7	STORM DRAINAGE	61,340	61,340	61,340	61,340	61,340	61,340	61,340	61,340	61,340
8	STREET IMPROVEMENTS	615,515	615,515	615,515	615,515	615,515	615,515	615,515	615,515	615,515
-	LANDSCAPING	126,228	126,228	126,228	126,228	126,228	126,228	126,228	126,228	126,228
10	OFFSITE AND OTHER UTILITIES	697,360	114,027	114,027	114,027	114,027	114,027	114,027	114,027	114,027
11	PARK AND RECREATION AMENITIES	833,333	666,667	0	0	0	0	0	0	0
12		94,392	94,392	94,392	94,392	94,392	94,392	94,392	94,392	94,392
13										
14		2,630,707	1,880,707	<u>1,214,040</u>	<u>1,214,040</u>	1,214,040	<u>1,214,040</u>	<u>1,214,040</u>	<u>1,214,040</u>	1,214,040
15		<u>184,149</u>	<u>131,649</u>	<u>84,983</u>	<u>84,983</u>	<u>84,983</u>	<u>84,983</u>	84,983	<u>84,983</u>	84,983
16		<u>210,457</u>	<u>150,457</u>	<u>97,123</u>	<u>97,123</u>	<u>97,123</u>	<u>97,123</u>	<u>97,123</u>	<u>97,123</u>	<u>97,123</u>
17		<u>78,921</u>	<u>56,421</u>	<u>36,421</u>	<u>36,421</u>	<u>36,421</u>	<u>36,421</u>	<u>36,421</u>	<u>36,421</u>	<u>36,421</u>
18	CONSTRUCTION CONTINGENCY (10%)	263,071	<u>188,071</u>	<u>121,404</u>	<u>121,404</u>	<u>121,404</u>	<u>121,404</u>	<u>121,404</u>	<u>121,404</u>	<u>121,404</u>
19	TOTAL CAPITAL IMPROVEMENTS	<u>3,367,304</u>	2,407,304	<u>1,553,971</u>	<u>1,553,971</u>	1,553,971	1,553,971	<u>1,553,971</u>	<u>1,553,971</u>	<u>1,553,971</u>
20										
21	CAPITAL EXPENDITURE FUNDING SOURCES:	<u>2032</u>	<u>2033</u>	<u>2034</u>	<u>2035</u>	2036	<u>2037</u>	<u>2038</u>	2039	2040
22	DEVELOPER CAPITAL LOANS	3,367,304	2,407,304	1,553,971	1,553,971	1,553,971	1,553,971	1,553,971	1,553,971	1,553,971
23		0	0	0	(1,860,000)	(4,045,500)	0	0	0	0
24		0	0	0	0	0	0	0	0	0
25		0	0	0	1,860,000	0	0	0	0	0
26		0	0	0	0	0	0	0	0	0
27	NET G.O. BOND PROCEEDS TRANSFERRED FROM DIST. 4	<u>0</u>	<u>0</u>	<u>0</u>	<u>0</u>	4,045,500	<u>0</u>	<u>0</u>	<u>0</u>	<u>0</u>
28		<u>3,367,304</u>	<u>2,407,304</u>	<u>1,553,971</u>	<u>1,553,971</u>	<u>1,553,971</u>	<u>1,553,971</u>	<u>1,553,971</u>	<u>1,553,971</u>	<u>1,553,971</u>
29										
30	CUMULATIVE DEVELOPER CAPITAL LOANS OUTSTANDING	22,478,265	24,885,570	<u>26,439,541</u>	<u>26,133,512</u>	<u>23,641,983</u>	<u>25,195,954</u>	26,749,925	<u>28,303,896</u>	<u>29,857,867</u>

1 2	EXHIBIT V - CAPITAL PROJECTS FUND CAPITAL EXPENDITURES (PINACLE CONSULTING GROUP, INC):	<u>2041</u>	<u>2042</u>	TOTALS
3	GRADING AND EARTHWORK	0	0	2,187,194
4	WATER SYSTEM	88,380	88,380	3,471,252
5	NON POTABLE WATER	114,158	114,158	4,670,158
6	SANITARY SEWER	0	0	1,581,675
7	STORM DRAINAGE	61,340	61,340	2,079,897
8	STREET IMPROVEMENTS	615,515	615,515	16,266,790
9	LANDSCAPING	126,228	126,228	5,267,033
10	OFFSITE AND OTHER UTILITIES	114,027	114,027	4,315,759
11	PARK AND RECREATION AMENITIES	0	0	4,000,000
12	SITE IMPROVEMENTS	94,392	94,392	2,529,752
13				
14	DIRECT CONSTRUCTION COSTS SUBTOTAL	1,214,040	1,214,040	46,369,509
15	ENGINEERING DESIGN AND ADMIN (7%)	84,983	84,983	3,245,866
16	CONSTRUCTION MANAGEMENT AND ADMIN (8%)	97,123	97,123	3,709,561
17	GEOTECH ENGINEER/MATERIALS TESTING (3%)	36,421	36,421	1,391,085
18	CONSTRUCTION CONTINGENCY (10%)	121,404	121,404	4,636,951
19	TOTAL CAPITAL IMPROVEMENTS	1,553,971	1,553,971	59,352,972
20				
21	CAPITAL EXPENDITURE FUNDING SOURCES:	2041	2042	
22	DEVELOPER CAPITAL LOANS	1,553,971	1,553,971	59,352,972
23	REPAYMENT OF DEVELOPER CAPITAL LOANS	0	(4,650,000)	(31,037,163)
24	NET G.O. BOND PROCEEDS TRANSFERRED FROM DIST. 2	0	0	4,510,500
25	NET G.O. BOND PROCEEDS TRANSFERRED FROM DIST. 3	0	0	6,882,000
26	OIL AND GAS REVENUE TRANSFERRED FROM DIST. 4	0	0	1,928,163
27	NET G.O. BOND PROCEEDS TRANSFERRED FROM DIST. 4	<u>0</u>	4,650,000	17,716,500
28	TOTAL CAPITAL EXPENDITURE FUNDING SOURCES	1,553,971	1,553,971	59,352,972
29				
30	CUMULATIVE DEVELOPER CAPITAL LOANS OUTSTANDING	<u>31,411,838</u>	<u>28,315,809</u>	28,315,809

# EXHIBIT G

# SERVICE PLAN FOR VISTA COMMONS METROPOLITAN DISTRICT NOS. 1-4

Disclosure Notice

# Vista Commons Metropolitan District Nos. 1-4 – DRAFT ONLY

(In the Town of Johnstown, Weld County, Colorado)


# SPECIAL DISTRICT PUBLIC DISCLOSURE

Pursuant to § 32-1-104.8 C.R.S.

Name of the Districts:	Vista Commons Metropolitan District Nos. 1-4 ("Districts")
Contact Information for the Districts:	Vista Commons Metropolitan District Nos. 1-4 Attn: District Manager c/o Pinnacle Consulting Group, Inc. 550 W. Eisenhower Bldv. Loveland, Colorado 80537 Phone: 970-669-3611
Powers of the Districts:	All powers authorized in § 32-1-1004, C.R.S., including, but not limited to, fire protection, mosquito control, parks or recreational facilities or programs, traffic and safety controls, sanitation services, street improvements, television relay and translator facilities, transportation, water services, and solid waste disposal, subject to the limitations contained in the Districts' Service Plan.
Service Plan:	The Districts' Service Plan, which can be amended from time to time, includes a description of the Districts' powers and authority. A copy of the Districts' Service Plan is available from the Districts and from the Division of Local Government.
Financial Powers of the Districts:	Vista Commons Metropolitan District Nos. 1-4 are authorized by Title 32 of the Colorado Revised Statutes to use a number of methods to raise revenues for capital needs and general operations costs. These methods, subject to the limitations imposed by section 20 of Article X of the Colorado Constitution, include issuing debt, levying taxes, and imposing fees and charges. Information concerning directors, management, meetings, elections and current taxes are provided annually in the Notice to Electors described § 32-1-809(1), C.R.S., which can be found at the Districts office, on the Districts' web site, on file at the Division of Local Government in the State Department of Local Affairs, or on file at the office of the clerk and recorder of each county in which the special district is located.
Districts Boundaries:	A map of the Districts' boundaries is attached hereto as Exhibit A. Please note that the Districts' boundaries may change from time to time. Please contact the Districts for the latest information.
Districts Taxes and Fees:	The Districts have authority to impose property taxes for the construction, operation, and maintenance of the improvements identified in the Service Plan. The Districts have the authority to issue debt and, in order to pay debt and for operations and maintenance costs, the Districts will impose a Debt Mill Levy and an Operations and Maintenance Mill Levy, and collect property taxes on properties within the District. The Districts may also establish a one-time Development Fee that may be imposed on a per-unit basis for residential property or a per-square foot basis for non-residential property, and may impose other fees and charges. The Service Plan establishes a Maximum Residential Debt Mill Levy, a Maximum

	Mill Levy. Th as provided in property taxes Town of John samples of pot	bebt Mill Levy, and a maximum Operations and Maintenance ine Districts have the authority to exceed these mill levy caps the Service Plan. The Districts' taxes are in addition to other imposed and collected by other governments such as the instown, Weld County and other jurisdictions. Below are tential property taxes of the Districts, based on assumed mill mill levies and property taxes in any year may be higher or
Sample Calculation of Mill Levy Cap for	r a Residential	Sample Calculation of Mill Levy Cap for a Commercial,
Property:		Office or Industrial Property:
Assumptions: Market value is \$400,000 Mill levy cap is 50 mills		Assumptions: Market value is \$750,000 Mill levy cap is 60 mills
Calculation: \$400,000 x .0720 = \$28,800 (Assessed V \$28,800 x .050 mills = <b>\$1,440 per year</b> solely to the Districts	/	<b>Calculation:</b> \$750,000 x .29 = \$217,500 (Assessed Valuation) \$217,500 x .060 mills = <b>\$13,050 per year in taxes owed</b> solely to the Districts

**Exhibit A** District Boundary Map



## EXHIBIT H

## SERVICE PLAN FOR VISTA COMMONS METROPOLITAN DISTRICT NOS. 1-4

Part I - Developer Indemnity Letter

{date – on or after date of Service Plan approval}

Town of Johnstown 450 S. Parish Avenue Johnstown, CO 80534

## RE: Vista Commons Metropolitan District Nos. 1-4

To the Town Council:

This Indemnification Letter (the "Letter") is delivered by the undersigned (the "Developer") in connection with the review by the Town of Johnstown (the "Town") of the Service Plan, including all amendments heretofore or hereafter made thereto (the "Service Plan") for the Vista Commons Metropolitan District Nos. 1-4 (the "Districts"). Developer, for and on behalf of itself and its transferees, successors and assigns, represents, warrants, covenants and agrees to and for the benefit of the Town as follows:

1. Developer hereby waives and releases any present or future claims it might have against the Town or the Town's elected or appointed officers, employees, agents, contractors or insurers (the "Released Persons") in any manner related to or connected with the adoption of a Resolution of Approval regarding the Town's approval of the Districts' Service Plan or any action or omission with respect thereto. Developer further hereby agrees to indemnify and hold harmless the Released Persons from and against any and all liabilities costs and expenses (including reasonable attorneys' fees and expenses and court costs) resulting from any and all claims, demands, suits, actions or other proceedings of whatsoever kind or nature made or brought by any property owner or other person or third party which directly or indirectly or purportedly arise out of or are in any manner related to or connected with any of the following: (a) the Service Plan or any document or instrument contained or referred to therein; or (b) the formation of the Districts; or (c) any actions or omissions of the Developer or the Districts, or their agents, in connection with the Districts, including, without limitation, any actions or omissions of the Developer or Districts, or their agents, in relation to any bonds or other financial obligations of the Districts or any offering documents or other disclosures made in connection therewith.

2. This Letter has been duly authorized and executed on behalf of Developer.

Very truly yours,

VISTA AG PROPERTIES, LLC	
By:	
Fitle:	

## Part II - District Indemnity Letter

{date – date of organizational meeting}

Town of Johnstown 450 S. Parish Avenue Johnstown, CO 80534

## **RE:** Vista Commons Metropolitan District Nos. 1-4

To the Town Council:

This Indemnification Letter (the "Letter") is delivered by Vista Commons Metropolitan District Nos. 1-4 (the "Districts") in order to comply with the Service Plan, including all amendments heretofore or hereafter made thereto (the "Service Plan") for the Districts. The Districts, for and on behalf of themselves and their transferees, successors and assigns, covenant and agree to and for the benefit of the Town as follows:

1. The Districts hereby waive and release any present or future claims they might have against the Town or the Town's elected or appointed officers, employees, agents, contractors or insurers (the "Released Persons") in any manner related to or connected with the adoption of a Resolution of Approval of the Town of the Districts' Service Plan or any action or omission with respect thereto. To the fullest extent permitted by law, the Districts hereby agree to indemnify and hold harmless the Released Persons from and against any and all liabilities costs and expenses (including reasonable attorneys' fees and expenses and court costs) resulting from any and all claims, demands, suits, actions or other proceedings of whatsoever kind or nature made or brought by any property owner or other person which directly or indirectly or purportedly arise out of or are in any manner related to or connected with any of the following: (a) the Service Plan or any document or instrument contained or referred to therein; or (b) the formation of the Districts; or (c) any actions or omissions of Pratt Development Co LLC (the "Developer"), or their agents, in connection with the formation and organization of the Districts, including, without limitation, any actions or omissions of the Districts or Developer, or their agents, in relation to any bonds or other financial obligations of the Districts or any offering documents or other disclosures made in connection therewith, including any claims disputing the validity of the Service Plan and said Resolution of Approval of the Town.

2. It is understood and agreed that neither the Districts nor the Town waive or intend to waive the monetary limits or any other rights, immunities and protections provided by the Colorado Governmental Immunity Act, § 24-10-101, *et seq.*, C.R.S., as from time to time amended, or any other defenses, immunities, or limitations of liability otherwise available to the Town, the Districts, its officers, or its employees by law.

3. This Letter has been duly authorized and executed on behalf of the Districts.

VISTA COMMONS METROPOLITAN DISTRICT NOS. 1-4

By: \_\_\_\_\_

Attest:

President

Secretary

# **EXHIBIT B** (LEGAL DESCRIPTION)

DATE FILED: April 15, 2020 2:48 PM FILING ID: 48A90EA365A59 CASE NUMBER: 2020CV30270

# VISTA COMMONS METROPOLITAN DISTRICT NO. 4

Two parcels of land, located in the Southwest Quarter (SW1/4) of Section Two (2), Township 4 North (T.4N.), Range Sixty-Eight West (R.68W.) of the Sixth Principal Meridian (6th P.M.), Town of Johnstown, County of Weld, State of Colorado and being more particularly described as follows:

**COMMENCING** at the South Quarter corner of said Section 2 and assuming the East line of the Southwest Quarter of Section 29 as bearing North 00°23'01" West being a Grid Bearing of the Colorado State Plane Coordinate System, North Zone, North American Datum 1983/2011, a distance of 2651.92 feet and with all other bearings contained herein relative thereto;

# TRACT A

THENCE North 00°23'01" West along the East line of said Southwest Quarter a distance of 121.18 feet to the North Right-of-Way line of State Highway 60;

THENCE South 89°00'12" West along said North Right-of-Way a distance of 1308.98 feet to the **POINT OF BEGINNING**;

THENCE along the North Right-of-Way line of State Highway 60 the following Four (4) courses:

THENCE South 89°00'12" West a distance of 367.94 feet; THENCE South 01°00'08" East 23.80 feet; THENCE South 88°59'57" West a distance of 545.65 feet; THENCE North 82°39'47" West a distance of 146.88 feet;

THENCE along the East Right-of-Way line of Interstate Highway 25 the following Three (3) courses:

THENCE North 14°27'14" West a distance of 955.31 feet;

THENCE North 00°31'59" West a distance of 1322.17 feet;

THENCE along the arc of a curve concave to the Southwest a distance of 281.14 feet, having a Radius of 5,780.00 feet, a Delta of 02°47'13" and is subtended by a Chord that bears North 01°56'53" West a distance of 281.12 feet to the North Line of said Southwest Quarter;

THENCE North 88°59'05" East along said North Line a distance of 2,252.86 feet;

THENCE South 01°04'52" East a distance of 475.69;

THENCE along the arc of a non-tangent curve concave to the Northeast a distance of 34.03 feet, having a Radius of 810.00 feet, a Delta of 02°24'25" and is subtended by a Chord that bears South 79°48'21" East a distance of 34.02 feet;

THENCE South 08°59'26" West a distance of 80.00 feet;

THENCE along the arc of a non-tangent curve concave to the Northeast a distance of 96.45 feet, having a Radius of 890.00 feet, a Delta of 06°12'32" and is subtended by a Chord that bears North 77°54'18" West a distance of 96.40 feet;

THENCE North 74°48'02" West a distance of 255.26 feet;

THENCE along the arc of a curve concave to the Southeast a distance of 1,715.82 feet, having a Radius of 705.00 feet, a Delta of 139°26'44" and is subtended by a Chord that bears South 35°28'36" West a distance of 1,322.62 feet;

THENCE South 55°45'14" West a distance of 80.00 feet;

THENCE South 55°45'04" West a distance of 320.60 feet;

THENCE along the arc of a non-tangent curve concave to the Southwest a distance of 542.58 feet, having a Radius of 1,090.00 feet, a Delta of 28°31'14" and is subtended by a Chord that bears South 24°13'34" East a distance of 536.99 feet;

THENCE North 89°25'56" East a distance of 252.70 feet;

THENCE South 00°34'30" East a distance of 283.86 feet to the POINT OF BEGINNING;

Said described Tract A contains 3,229,204 Square Feet or 74.132 Acres, more or less (±).

Together With:

# TRACT B

**COMMENCING** at the Center Quarter corner of said Section 2 and assuming the East line of the Southwest Quarter of Section 29 as bearing North 00°23'01" West being a Grid Bearing of the Colorado State Plane Coordinate System, North Zone, North American Datum 1983/2011, a distance of 2651.92 feet and with all other bearings contained herein relative thereto;

THENCE South 88°59'05" West along the North line of said Southwest Quarter a distance of 165.38; THENCE South 00°20'59" East a distance of 104.00 feet to the **POINT OF BEGINNING**;

THENCE South 00°20'59" East a distance of 104.00 feet; THENCE South 88°59'05" West a distance of 104.72 feet; THENCE North 00°20'59" West a distance of 104.00 feet; THENCE North 88°59'05" East a distance of 104.72 feet to the **POINT OF BEGINNING**;

Said described Tract B contains 10,890 Square Feet or 0.250 Acres, more or less (±).

Total Square feet of Tracts A and B is 3,240,094 Square Feet Total Acreage of Tracts A and B is 74.382 Acres.

## SURVEYORS STATEMENT


I, David B. Dusdal, a Colorado Registered Professional Land Surveyor do hereby state that this Parcel Description was prepared under my personal supervision and checking and that it is true and correct to the best of my knowledge and belief.



David B. Dusdal - On Behalf of King Surveyors Colorado Registered Professional Land Surveyor #28650

KING SURVEYORS 650 East Garden Drive Windsor, Colorado 80550 (970) 686-5011

# EXHIBIT C (BOUNDARY MAP)



DISTRICT NO. 4			TA COMMO OLITAN E		SW 1/4, SEC. 2, T4N R68W, 6TH P.M.			
			S	HEET 4 OF	4			
	LINE TAB				CUR	VE TABL	E	
LINE	BEARING	LENGTH	CURVE	LENGTH	RADIUS	DELTA	CHORD	CH BEARING
L1	S89'00'12"W	367.94'	C1	281.14'	5780.00'	2'47'13"	281.12'	N01'56'53"W
L2	S01'00'08"E	23.80'	C2	34.03'	810.00'	2'24'25"	34.02'	S79'48'21"E
L3	S88*59'57"W	545.65'	C3	96.45'	890.00'	6"12'32"	96.40'	N77*54'18"W
L4	N82*39'47"W	146.88'	C4	1715.82'	705.00'	139"26'44"	1322.62'	S35'28'36"W
L5	N14*27'14"W	955.31'	C5	542.58'	1090.00'	28'31'14"	536.99'	S24"13'34"E
L6	N00"31'59"W	1322.17'						
L7	N88*59'05"E	2252.86'						
L8	S01*04'52*E	475.69'						
L9	S08'59'26"W	80.00'						
and a local	N74'48'02"W	255.26'						
L10								
L10 L11	S55'45'14"W	80.00'						
	S55'45'14"W S55'45'04"W	80.00' 320.60'						



David B. Dusdal — On Behalf Of King Surveyors Colorado Registered Professional Land Surveyor #28650



L14

L15

L16

L17

L18

L19

L20

S00\*34'30"E

N88'59'05"E

S00'20'59"E

S00'20'59"E

S88'59'05"W

N00'20'59"W

N88'59'05"E

283.86'

165.38'

104.00'

104.00'

104.72

104.00'

104.72

KING SURVEYORS 650 E. Garden Drive | Windsor, Colorado 80550 phone: (970) 686-5011 | fax: (970) 686-5821 email: contact@KingSurveyors.com

NOTICE: According to Colorado law you must commence any legal action based upon any defect in this survey within three years after you first discover such defect. In no event may any action based upon any defect in this survey be commenced more than ten years from the date of the certification shown hereon. (13-80-105 C.R.S. 2012)

NOTE: This exhibit drawing is not intended to be a monumented land survey. It's sole purpose is as a graphic representation to aid in the visualization of the written property description which it accompanies. The written property description supersedes the exhibit drawing.

> PROJECT NO:20180020 DATE: 7/2/2019 CLIENT: CCG DWG: 20180020-EXH-D4-PARCEL DRAWN: MM CHECKED: DD